

Water Act 2000

Water Resource (Great Artesian Basin) Plan 2006

Current as at 27 June 2014

Information about this reprint

This reprint shows the legislation current as at the date on the cover and is authorised by the Parliamentary Counsel.

A new reprint of the legislation will be prepared by the Office of the Queensland Parliamentary Counsel when any change to the legislation takes effect. This change may be because a provision of the original legislation, or an amendment to it, commences or because a particular provision of the legislation expires or is repealed.

When a new reprint is prepared, this reprint will become a historical reprint. Also, if it is necessary to replace this reprint before a new reprint is prepared, for example, to include amendments with a retrospective commencement, an appropriate note would be included on the cover of the replacement reprint and on the copy of this reprint at www.legislation.qld.gov.au.

The endnotes to this reprint contain detailed information about the legislation and reprint. For example—

- The table of reprints endnote lists any previous reprints and, for this reprint, gives details of any discretionary editorial powers under the *Reprints Act 1992* used by the Office of the Queensland Parliamentary Counsel in preparing it.
- The list of legislation endnote gives historical information about the original legislation and the legislation which amended it. It also gives details of uncommenced amendments to this legislation. For information about possible amendments to the legislation by Bills introduced in Parliament, see the Queensland Legislation Current Annotations at www.legislation.qld.gov.au/Leg_Info/information.htm.
- The list of annotations endnote gives historical information at section level.

All Queensland reprints are dated and authorised by the Parliamentary Counsel. The previous numbering system and distinctions between printed and electronic reprints are not continued.



Queensland

Water Resource (Great Artesian Basin) Plan 2006

Contents

		Page
Part 1	Preliminary	
1	Short title	5
2	Purposes of plan	5
3	Definitions	5
Part 2	Plan area and water to which plan applies	
4	Plan area	6
5	Management areas and management units	6
6	Maps held in digital electronic form	6
7	Water to which plan applies	6
Part 3	Outcomes for sustainable management of water	
8	Outcomes, including ecological outcomes, for the plan area	7
Part 4	Strategies for achieving outcomes	
Division 1	Preliminary	
9	Strategies	7
10	Decisions about taking water	8
Division 2	General strategies	
11	Limitation on taking or interfering with water—Act, s 20(2)	9
12	Protection of springs	9
Division 3	Clarence Moreton management area	
14	Continued taking of water in Clarence Moreton management area authorised	9
15	Granting water licences	10
Division 4	General and State reserves	
Subdivision 1	Preliminary	
16	Unallocated water held as general or State reserve	10
17	Granting unallocated water	10

Contents

Matters chief executive must consider	11 12 12 12 13
Granting water from general or State reserve General reserve Application of sdiv 2 Limitation on volume of unallocated water granted Limitation on use of unallocated water granted State reserve Application of sdiv 3	12 12 12 13
Application of sdiv 2	12 12 13
Application of sdiv 2	12
Limitation on volume of unallocated water granted	12
Limitation on use of unallocated water granted	13
State reserve Application of sdiv 3	
Application of sdiv 3	13
• •	13
Limitation on purpose for granting unallocated water	
1 1 3 3	13
Limitation on volume of unallocated water granted	14
Granting water from State reserve	
Granting water from State reserve	14
Miscellaneous provisions	
Consultation with other States	14
Water licence to replace particular authority to take water—Act, s 21	2
Amendment of water licences to state volumetric limit	15
Relationship with Sustainable Planning Act 2009	16
Monitoring and reporting requirements	
Monitoring and reporting requirements	17
Minister's report on plan—Act, s 53	18
Implementing and amending this plan	
Stated amendment of plan—Act, s 56(4)	18
Minor or stated amendments of plan—Act, 57(b)	18
Plan area	19
Management areas	20
Gatton-Esk Road implementation area	21
Management areas and management units	22
General reserve	32
Dictionary	34
Index to endnotes	37
Key	37
Table of reprints	37
	Granting water from State reserve Granting water from State reserve. Miscellaneous provisions Consultation with other States. Water licence to replace particular authority to take water—Act, s 21 14 Amendment of water licences to state volumetric limit. Relationship with Sustainable Planning Act 2009 Monitoring and reporting requirements Monitoring and reporting requirements Minister's report on plan—Act, s 53 Implementing and amending this plan Stated amendment of plan—Act, s 56(4). Minor or stated amendments of plan—Act, 57(b). Plan area Management areas Gatton—Esk Road implementation area Management areas and management units General reserve Dictionary Index to endnotes. Key

Water Resource (Great Artesian Basin) Plan 2006

	Cor	tents
4	List of legislation	38
5	List of annotations	39

Water Resource (Great Artesian Basin) Plan 2006

[as amended by all amendments that commenced on or before 27 June 2014]

Part 1 Preliminary

1 Short title

This water resource plan may be cited as the *Water Resource* (*Great Artesian Basin*) *Plan 2006*.

2 Purposes of plan

The following are the purposes of this plan—

- (a) to define the availability of water in the plan area;
- (b) to provide a framework for sustainably managing water and the taking of water;
- (c) to identify priorities and mechanisms for dealing with future water requirements.

3 Definitions

The dictionary in schedule 6 defines particular words used in this plan.

Part 2 Plan area and water to which plan applies

4 Plan area

This plan applies to the area shown as the plan area on the map in schedule 1.

5 Management areas and management units

- (1) Each management area mentioned in this plan is shown on the map in schedule 2.
- (2) Each management area mentioned in schedule 4, column 1, is divided into the management units mentioned, for the management area, in schedule 4, column 2.
- (3) Each management unit comprises the aquifers mentioned, for the management unit, in schedule 4, column 3.

6 Maps held in digital electronic form

- (1) The exact location of the boundaries on maps shown in schedules 1, 2 and 3 is held in digital electronic form by the department.
- (2) The information held in digital electronic form can be reduced or enlarged to show the details of each boundary.

7 Water to which plan applies

This plan applies to the following water in or from management units in the plan area—

- (a) artesian water;
- (b) subartesian water connected to artesian water;
- (c) water in springs connected to—
 - (i) artesian water; or
 - (ii) subartesian water connected to artesian water.

Part 3 Outcomes for sustainable management of water

8 Outcomes, including ecological outcomes, for the plan area

Water is to be allocated and managed in a way that seeks to achieve a balance in the following outcomes—

- (a) to protect the flow of water to springs and baseflow to watercourses that support significant cultural and environmental values;
- (b) to provide for the continued use of all water entitlements and other authorisations to take or interfere with water;
- (c) to reserve water in storage in aquifers for future generations;
- (d) to ensure a reliable supply of water from the plan area;
- (e) to make water available for new users.

Part 4 Strategies for achieving outcomes

Division 1 Preliminary

9 Strategies

- (1) This part states the strategies for achieving the outcomes mentioned in part 3.
- (2) The strategies—
 - (a) form part of a broad framework for the management of natural resources; and

(b) complement other activities for advancing the sustainable management of water including the Great Artesian Basin Sustainability Initiative.

10 Decisions about taking water

- (1) The chief executive must not make a decision, about the allocation or management of water in the plan area, that would increase the average volume of water that may be taken in the plan area.
- (2) A decision mentioned in subsection (1) includes a decision about an application for a water licence, made but not decided before the commencement of this plan.
- (3) Subsections (1) and (2) do not apply to a decision—
 - (a) about a water permit; or
 - (b) about a water licence for taking or interfering with water only for stock or domestic purposes; or
 - (c) to grant a water licence for the purpose of 'stock intensive' to replace a water licence for stock purposes, for a cattle feedlot of not more than 49 standard cattle units, in existence immediately before 1 March 1998; or
 - (d) about a water licence for associated water under the *Petroleum and Gas (Production and Safety) Act 2004*; or
 - (e) about reinstating or replacing an expired water licence; or
 - (f) to grant a water licence under section 15(b); or
 - (g) to grant a water licence under section 33; or
 - (h) about unallocated water, made under division 4; or
 - (i) about water sharing rules; or
 - (j) required to be made under the resource operations plan.

Division 2 General strategies

11 Limitation on taking or interfering with water—Act, s 20(2)

- (1) In a management area other than Eastern Downs, Mulgildie or Clarence Moreton, a person may not take or interfere with subartesian water other than—
 - (a) for domestic purposes; or
 - (b) under a water entitlement.
- (2) In the Eastern Downs, Mulgildie and Clarence Moreton management areas, a person may not take or interfere with subartesian water other than—
 - (a) for stock or domestic purposes; or
 - (b) under a water entitlement.

12 Protection of springs

A water licence granted for taking water in the plan area must be consistent with the criteria for the protection of the flow of water to springs and baseflow to watercourses stated in the resource operations plan.

Division 3 Clarence Moreton management area

14 Continued taking of water in Clarence Moreton management area authorised

- (1) An owner of an existing water bore in the Clarence Moreton management area other than the Gatton–Esk Road implementation area who, on the commencement of this plan, is using the bore to take artesian or subartesian water may continue to use the bore to take water.
- (2) A person who, on the commencement, is taking artesian or subartesian water in the Clarence Moreton management area

to prevent the water entering a mine may continue to take water.

15 Granting water licences

The chief executive may, under section 212 of the Act—

- (a) grant a water licence to take artesian or subartesian water to a person authorised under section 14 to continue taking water; or
- (b) grant a water licence to take artesian or subartesian water, for a groundwater-dependent activity, to an owner of land in the Clarence Moreton management area who, in the approved form, satisfies the chief executive that, on 18 August 2005, the owner had—
 - (i) a water bore that allowed taking artesian or subartesian water; and
 - (ii) a commitment to a groundwater-dependent activity.

Division 4 General and State reserves

Subdivision 1 Preliminary

16 Unallocated water held as general or State reserve

Unallocated water is held as a general or State reserve and dealt with under this division.

17 Granting unallocated water

Unallocated water may be granted from the general or State reserve under a process in the resource operations plan.

- (1) In dealing with unallocated water, the chief executive must consider—
 - (a) the need for, and efficiency of, current and proposed uses of water, including—
 - (i) the extent to which water is being taken under current authorisations in the plan area; and
 - (ii) emerging requirements in the plan area for additional water and the likely timeframe in which the additional water will be required; and
 - (iii) alternative water sources including, for example, recycled water and water savings from improvements in the efficiency of water use; and
 - (b) the availability of an alternative water supply for the purpose for which the water is required; and
 - (c) the impact the proposed taking of, or interfering with, the water may have on—
 - (i) the flow of water to springs or baseflow to watercourses; and
 - (ii) artesian water pressure; and
 - (iii) subartesian water levels; and
 - (d) the impact the proposed taking of, or interfering with, the water may have on existing water entitlements and other authorities to take or interfere with water.
- (2) Subsection (1) does not limit the matters the chief executive may consider.

19 Decisions about granting unallocated water for particular purposes

In making a decision about granting unallocated water for a purpose mentioned in section 25(1), the chief executive—

(a) must consider whether unallocated water is available to be granted from the State reserve for the purpose; and

(b) if unallocated water is available—may require the person wishing to be granted the water to lodge an application for unallocated water from the State reserve.

20 Granting water from general or State reserve

- (1) The chief executive may require an applicant for water from the general or State reserve to—
 - (a) investigate the likely impact the proposed taking of water may have on artesian water pressure or subartesian water levels; and
 - (b) include the results of the investigation with the application.
- (2) If the chief executive grants a water licence for water from the general or State reserve, the chief executive may impose conditions on the licence requiring the holder of the licence to—
 - (a) provide and maintain access to alternative water supplies for other persons, authorised under the Act to take water, who would be significantly adversely affected by the granting of the licence; and
 - (b) carry out and report on a stated monitoring program.

Subdivision 2 General reserve

21 Application of sdiv 2

This subdivision applies to unallocated water that is held as a general reserve.

22 Limitation on volume of unallocated water granted

(1) The total of the volumetric limits, for water licences for water granted from the general reserve in a management area mentioned in schedule 5, column 1, is stated opposite the management area in schedule 5, column 2.

- (2) In granting water from a management area mentioned in schedule 5, column 1, the chief executive must, as far as is practicable, grant the water—
 - (a) from the management units mentioned in schedule 5, column 3 opposite the management area; and
 - (b) for each management unit, in the volume mentioned opposite the management unit in schedule 5, column 4.

23 Limitation on use of unallocated water granted

A water licence for water granted under this subdivision for irrigation in the plan area of the *Water Resource (Cooper Creek) Plan 2000* may allow irrigating only—

- (a) an area of not more than 10ha of crops for feeding stock; or
- (b) an area of not more than 2ha of horticultural crops.

Subdivision 3 State reserve

24 Application of sdiv 3

This subdivision applies to unallocated water that is held as a State reserve.

25 Limitation on purpose for granting unallocated water

- (1) Unallocated water may be granted from the State reserve only for the following purposes—
 - (a) a project of State significance;
 - (b) a project of regional significance;
 - (c) for water granted to a local government—town water supply purposes.
- (2) Water granted for a project is granted only for the life of the project and the right to take the water returns to the State on the conclusion of the project.

26 Limitation on volume of unallocated water granted

The total of the volumetric limits, for water licences for water granted from the State reserve, is 10000ML.

Division 5 Granting water from State reserve

30 Granting water from State reserve

The resource operations plan may state the management areas and management units in which water may be granted from the State reserve.

Division 6 Miscellaneous provisions

32 Consultation with other States

- (1) Subsection (2) applies if—
 - (a) the chief executive proposes to make a decision about the grant or amendment of a water licence; and
 - (b) the decision could have an adverse impact on artesian water pressure or subartesian water levels at the border of Queensland and another State.
- (2) The chief executive must consult with the other State before making the decision.

Water licence to replace particular authority to take water—Act, s 212

- (1) The chief executive may, under section 212 of the Act, grant a water licence to take or continue to take water that could have been taken under an authority under the Act or the repealed Act, in existence on 19 February 2005.
- (2) In this section—

authority under the Act or the repealed Act includes correspondence from the department recording the chief

34 Amendment of water licences to state volumetric limit

- (1) This section applies to a water licence to take water in the plan area that does not state a maximum volume of water that may be taken under the licence.
- (2) The chief executive must, during the period this plan is in force, amend the licence, under section 217 of the Act, to state a volumetric limit.
- (3) In deciding the volumetric limit, the chief executive must have regard to the following—
 - (a) the conditions of the licence;
 - (b) the efficiency of the current use of water having regard to industry best practice in efficient water use;
 - (c) the impact the taking is having on—
 - (i) the flow of water to springs or baseflow to watercourses; and
 - (ii) artesian water pressure; and
 - (iii) subartesian water levels;
 - (d) the sustainable management of water in the management unit to which the licence relates;
 - (e) the impact the taking is having on existing water entitlements and other authorities to take or interfere with water;
 - (f) the availability of an alternative water supply for the purpose for which the water is being taken.
- (4) Subsection (3) does not limit the matters the chief executive may consider.
- (5) A water licence, in not stating a maximum volume of water that may be taken, is not inconsistent with this plan if the licence is only—

- (a) for stock or domestic purposes; or
- (b) to lower water levels to prevent water entering a mine; or
- (c) for associated water under the *Petroleum and Gas* (*Production and Safety*) *Act* 2004.

35 Relationship with Sustainable Planning Act 2009

- (1) In a management area other than Eastern Downs, Mulgildie or Clarence Moreton—
 - (a) works for taking subartesian water are assessable development for the *Sustainable Planning Regulation* 2009, schedule 3, part 1, table 4, item 3(c)(ii); and
 - (b) works replacing works, mentioned in paragraph (a), for which a development permit is held or, under section 1048A of the Act, taken to be held, are self-assessable development for the *Sustainable Planning Regulation* 2009, schedule 3, part 2, table 4, item 1(b)(ii).
- (2) In the Eastern Downs, Mulgildie and Clarence Moreton management areas—
 - (a) works for taking subartesian water for other than stock or domestic purposes are assessable development for the *Sustainable Planning Regulation 2009*, schedule 3, part 1, table 4, item 3(c)(ii); and
 - (b) works replacing works, mentioned in paragraph (a), for which a development permit is held or, under section 1048A of the Act, taken to be held, are self-assessable development for the *Sustainable Planning Regulation* 2009, schedule 3, part 2, table 4, item 1(b)(ii); and
 - (c) works for taking subartesian water for stock or domestic purposes are self-assessable development for the *Sustainable Planning Regulation 2009*, schedule 3, part 2, table 4, item 1(b)(ii).

(3) However, subsections (1) and (2) do not apply to works for a water bore for monitoring the physical, chemical or biological characteristics of subartesian water in an aquifer.

Examples of physical characteristics of subartesian water standing water level, water discharge rate, water pressure

Part 5 Monitoring and reporting requirements

37 Monitoring and reporting requirements

- (1) To help the Minister assess the effectiveness of the management strategies for achieving the outcomes mentioned in part 3, the resource operations plan must state—
 - (a) the monitoring requirements for water and natural ecosystems for this plan; and
 - (b) the reporting requirements for this plan for operators of infrastructure interfering with water in the plan area.
- (2) Also, monitoring requirements for this plan are to—
 - (a) monitor the flow of water from management units supplying water to springs in the plan area; and
 - (b) monitor baseflow to watercourses in the plan area.
- (3) The monitoring and reporting requirements are to be achieved by—
 - (a) monitoring programs administered by relevant State agencies; and
 - (b) if a water licence requires the holder of the licence to carry out a monitoring program—the program carried out by the holder.
- (4) Subsections (1) and (2) do not limit the monitoring requirements the chief executive may impose for this plan.

38 Minister's report on plan—Act, s 53

- (1) The Minister's report on this plan must be prepared for a period (the *reporting period*)—
 - (a) starting on the commencement of this plan; and
 - (b) ending within 5 years—
 - (i) for the first report—after the beginning of the financial year in which this plan commenced; and
 - (ii) for subsequent reports—after the end of the previous reporting period.
- (2) The Minister's report must be prepared within 12 months after the end of the reporting period to which the report relates.
- (3) In this section—

previous reporting period, in relation to a reporting period, means the reporting period immediately preceding the reporting period.

Part 6 Implementing and amending this plan

41 Stated amendment of plan—Act, s 56(4)

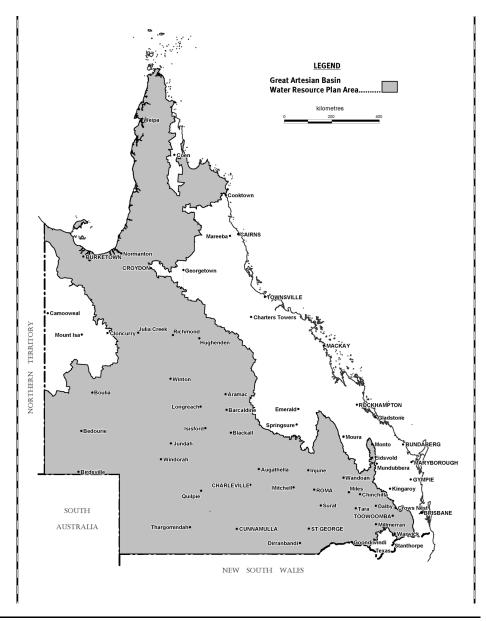
An amendment to vary the volume of water that may be granted from the general or State reserve may be made to this plan under section 56(4) of the Act.

42 Minor or stated amendments of plan—Act, 57(b)

Minor amendments of the boundaries of management areas may be made to this plan under section 57(b) of the Act.

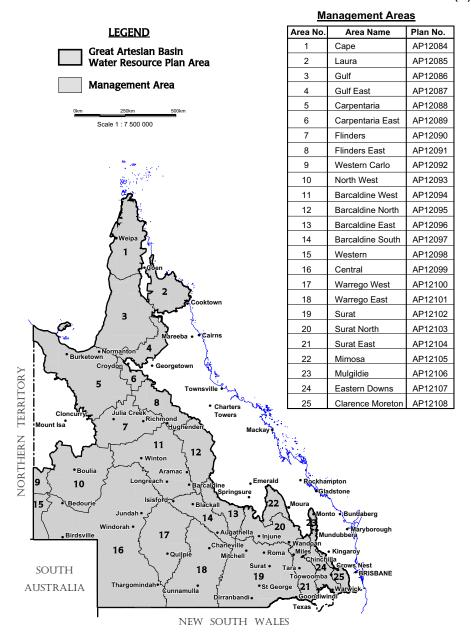
Schedule 1 Plan area

section 4



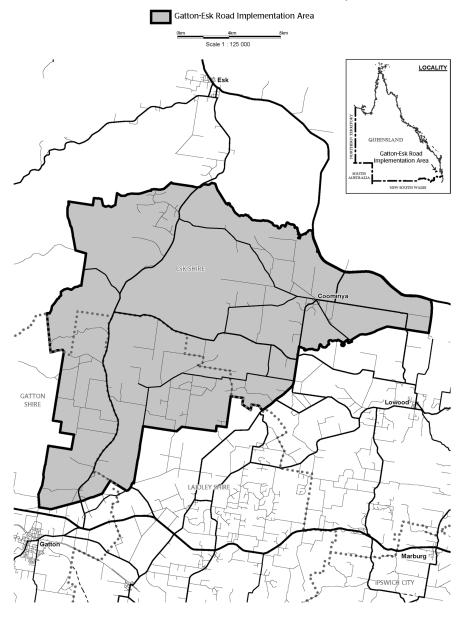
Schedule 2 Management areas

section 5(1)



Schedule 3 Gatton-Esk Road implementation area

sch 6, definition Gatton-Esk Road implementation area



Schedule 4 Management areas and management units

section 5

Column 1	Column 2	Column 3
Management areas	Management units	Aquifers
Barcaldine East	Barcaldine East 1	Westbourne Formation Adori Sandstone Birkhead Formation
	Barcaldine East 2	Hutton Sandstone Evergreen Formation Boxvale Sandstone Member
	Barcaldine East 3	Precipice Sandstone
	Barcaldine East 4	Moolayember Formation Warang Sandstone Clematis Sandstone Rewan Formation
Barcaldine North	Barcaldine North 1	Wallumbilla Formation
	Barcaldine North 2	Cadna-owie Formation Wyandra Sandstone Member Hooray Sandstone Westbourne Formation Adori Sandstone Birkhead Formation Ronlow Beds Hutton Sandstone
	Barcaldine North 3	Moolayember Formation Clematis Sandstone

Column 1	Column 2	Column 3
Management areas	Management units	Aquifers
Barcaldine South	Barcaldine South 1	Toolebuc Formation Wallumbilla Formation
	Barcaldine South 2	Cadna-owie Formation Wyandra Sandstone Member Hooray Sandstone
	Barcaldine South 3	Westbourne Formation Adori Sandstone Birkhead Formation Injune Creek Group
	Barcaldine South 4	Hutton Sandstone Evergreen Formation Boxvale Sandstone Member
	Barcaldine South 5	Precipice Sandstone
	Barcaldine South 6	Moolayember Formation Clematis Sandstone
Barcaldine West	Barcaldine West 1	Toolebuc Formation Wallumbilla Formation
	Barcaldine West 2	Cadna-owie Formation Wyandra Sandstone Member Hooray Sandstone
	Barcaldine West 3	Westbourne Formation Adori Sandstone Birkhead Formation Injune Creek Group
	Barcaldine West 4	Hutton Sandstone
	Barcaldine West 5	Moolayember Formation Clematis Sandstone
Cape	Cape 1	Helby Beds Gilbert River Formation Garraway Beds

Column 1	Column 2	Column 3
Management areas	Management units	Aquifers
Carpentaria	Carpentaria 1	Toolebuc Formation Wallumbilla Formation
	Carpentaria 2	Gilbert River Formation Eulo Queen Group
Carpentaria East	Carpentaria East 1	Toolebuc Formation Wallumbilla Formation
	Carpentaria East 2	Gilbert River Formation Eulo Queen Group

Column 1	Column 2	Column 3
Management areas	Management units	Aquifers
Central	Central 1	Toolebuc Formation Ranmoor Member Jones Valley Member Coreena Member Doncaster Member Wallumbilla Formation
	Central 2	Cadna-owie Formation Wyandra Sandstone Member
	Central 3	Hooray Sandstone Murta Formation McKinlay Member Namur Sandstone
	Central 4	Westbourne Formation Adori Sandstone Birkhead Formation Injune Creek Group
	Central 5	Hutton Sandstone Evergreen Formation Boxvale Sandstone Member
	Central 6	Poolowanna Formation
	Central 7	Moolayember Formation Warang Sandstone Clematis Sandstone Rewan Formation
Clarence Moreton	Clarence Moreton 1	Walloon Coal Measures
	Clarence Moreton 2	Marburg Sandstone
	Clarence Moreton 3	Helidon Sandstone
Eastern Downs	Eastern Downs 1	Walloon Coal Measures
	Eastern Downs 2	Marburg Sandstone
	Eastern Downs 3	Helidon Sandstone

Column 1	Column 2	Column 3
Management areas	Management units	Aquifers
Flinders	Flinders 1	Toolebuc Formation Wallumbilla Formation
	Flinders 2	Cadna-owie Formation Wyandra Sandstone Member Hooray Sandstone Gilbert River Formation
	Flinders 3	Westbourne Formation Adori Sandstone Birkhead Formation Injune Creek Group
	Flinders 4	Hutton Sandstone
	Flinders 5	Moolayember Formation Clematis Sandstone
Flinders East	Flinders East 1	Toolebuc Formation Wallumbilla Formation
	Flinders East 2	Cadna-owie Formation Wyandra Sandstone Member Hooray Sandstone Gilbert River Formation
	Flinders East 3	Westbourne Formation Adori Sandstone Birkhead Formation Injune Creek Group Eulo Queen Group
	Flinders East 4	Hutton Sandstone Ronlow Beds
	Flinders East 5	Moolayember Formation Clematis Sandstone Warang Sandstone

Column 1	Column 2	Column 3
Management areas	Management units	Aquifers
Gulf	Gulf 1	Wyaaba Beds
	Gulf 2	Bulimba Formation
	Gulf 3	Rolling Downs Group
	Gulf 4	Gilbert River Formation
Gulf East	Gulf East 1	Wyaaba Beds
	Gulf East 2	Bulimba Formation
	Gulf East 3	Rolling Downs Group
	Gulf East 4	Gilbert River Formation
Laura	Laura 1	Rolling Downs Group
	Laura 2	Gilbert River Formation Dalrymple Sandstone
Mimosa	Mimosa 1	Moolayember Formation Clematis Sandstone Rewan Formation
Mulgildie	Mulgildie 1	Hutton Sandstone Evergreen Formation
	Mulgildie 2	Precipice Sandstone
North-West	North-West 1	Wallumbilla Formation
	North-West 2	Hooray Sandstone Westbourne Formation Adori Sandstone Birkhead Formation Injune Creek Group Hutton Sandstone Evergreen Formation Boxvale Sandstone Member Longsight Sandstone

Column 1	Column 2	Column 3
Management areas	Management units	Aquifers
Surat	Surat 1	Surat Siltstone Coreena Member Doncaster Member Wallumbilla Formation
	Surat 2	Wyandra Sandstone Member Bungil Formation Minmi Member Nullawart Sandstone Member Kingill Member
	Surat 3	Mooga Sandstone
	Surat 4	Oralla Formation Gubberamunda Sandstone
	Surat 5	Westbourne Formation Springbok Sandstone Birkhead Formation Walloon Coal Measures Eurombah Formation
	Surat 6	Hutton Sandstone Evergreen Formation Boxvale Sandstone Member
	Surat 7	Precipice Sandstone
	Surat 8	Moolayember Formation Clematis Sandstone Rewan Formation

Column 1	Column 2	Column 3
Management areas	Management units	Aquifers
Surat East	Surat East 1	Kumbarilla Beds
	Surat East 2	Walloon Coal Measures
	Surat East 3	Hutton Sandstone Evergreen Formation
	Surat East 4	Precipice Formation
	Surat East 5	Moolayember Formation Clematis Sandstone
Surat North	Surat North 1	Westbourne Formation Springbok Sandstone Walloon Coal Measures Eurombah Formation
	Surat North 2	Hutton Sandstone Evergreen Formation
	Surat North 3	Precipice Formation
	Surat North 4	Moolayember Formation Clematis Sandstone

Column 1	Column 2	Column 3
Management areas	Management units	Aquifers
Warrego East	Warrego East 1	Toolebuc Formation Ranmoor Member Jones Valley Member Coreena Member Doncaster Member Wallumbilla Formation
	Warrego East 2	Cadna-owie Formation Wyandra Sandstone Member
	Warrego East 3	Hooray Sandstone Murta Formation McKinlay Member Namur Sandstone
	Warrego East 4	Westbourne Formation Adori Sandstone Birkhead Formation
	Warrego East 5	Hutton Sandstone Evergreen Formation
	Warrego East 6	Precipice Sandstone
	Warrego East 7	Moolayember Formation Warang Sandstone Clematis Sandstone Rewan Formation

Column 1	Column 2	Column 3
Management areas	Management units	Aquifers
Warrego West	Warrego West 1	Toolebuc Formation Ranmoor Member Jones Valley Member Coreena Member Doncaster Member Wallumbilla Formation
	Warrego West 2	Cadna-owie Formation Wyandra Sandstone Member
	Warrego West 3	Hooray Sandstone Murta Formation McKinlay Member Namur Sandstone
	Warrego West 4	Westbourne Formation Adori Sandstone Birkhead Formation
	Warrego West 5	Hutton Sandstone Evergreen Formation
	Warrego West 6	Poolowanna Formation
	Warrego West 7	Moolayember Formation Warang Sandstone Clematis Sandstone Rewan Formation
Western	Western 1	Wallumbilla Formation
	Western 2	Algebuckina Sandstone
Western Carlo	Western Carlo 1	Algebuckina Sandstone

Schedule 5 General reserve

section 22

Column 1	Column 2	Column 3	Column 4
Management area	Volume	Management unit	Volume
Barcaldine North	500ML	Barcaldine North 2	500ML
Barcaldine South	1500ML	Barcaldine South 3 Barcaldine South 4 Barcaldine South 5	500ML 500ML 500ML
Barcaldine West	3000ML	Barcaldine West 2 Barcaldine West 3 Barcaldine West 4 Barcaldine West 5	500ML 1000ML 1000ML 500ML
Cape	100ML	Cape 1	100ML
Carpentaria	400ML	Carpentaria 1 Carpentaria 2	100ML 300ML
Central	1000ML	Central 3	1000ML
Flinders	2000ML	Flinders 3 Flinders 4	1000ML 1000ML
Flinders East	100ML	Flinders East 2	100ML
Gulf	1100ML	Gulf 2 Gulf 3 Gulf 4	100ML 500ML 500ML
Laura	500ML	Laura 2	500ML
Mimosa	500ML	Mimosa 1	500ML
North West	500ML	North West 2	500ML
Surat	5000ML	Surat 6 Surat 7	3000ML 2000ML

Column 1	Column 2	Column 3	Column 4
Management area	Volume	Management unit	Volume
Surat East	2000ML	Surat East 3 Surat East 4	1000ML 1000ML
Surat North	200ML	Surat North 2 Surat North 3	100ML 100ML
Warrego East	4000ML	Warrego East 3 Warrego East 4 Warrego East 5 Warrego East 6	1000ML 1000ML 1000ML 1000ML
Warrego West	1000ML	Warrego West 3	1000ML

Schedule 6 Dictionary

section 3

baseflow, to a watercourse, means the natural discharge of artesian or subartesian water into the watercourse.

commitment, in relation to a groundwater-dependent activity, means—

- (a) if a tree clearing permit is required under the *Vegetation Management Act 1999* for the activity—a permit has been granted; and
- (b) either—
 - (i) infrastructure for taking or distributing groundwater has been constructed; or
 - (ii) a financial commitment to the construction of the infrastructure has been made; or
 - (iii) local or State government requirements for carrying out the activity have been satisfied, for example, a development permit for the activity is held.

Example of financial commitment—

a loan has been granted for the activity on the basis that irrigation would be permitted

existing water bore—

- 1 Existing water bore means a water bore that—
 - (a) allows taking artesian or subartesian water; and
 - (b) was in existence on—
 - (i) for the Mulgildie management area—13 May 2005; or
 - (ii) for the part of the Clarence Moreton management area mentioned in the moratorium notice published on 24 March 2005—18 August 2005; or

- (iii) for the remainder of the Clarence Moreton management area—on the commencement of this plan.
- The term does not include a water bore that allows taking artesian or subartesian water only for stock or domestic purposes.

Note—

See section 20 (Authorised taking of water without water entitlement) of the Act.

Gatton–Esk Road implementation area see schedule 3.

Great Artesian Basin Sustainability Initiative means the agreement between the State and the Commonwealth to subsidise the repair of uncontrolled bores and replace bore drains with piped distribution systems.

groundwater-dependent activity means an activity that uses artesian or subartesian water, for example, growing a crop requiring irrigation, the commercial production of animals or a commercial or industrial enterprise.

lot means—

- (a) a lot under the Land Title Act 1994; or
- (b) a separate, distinct parcel of land for which an interest is recorded in a register under the *Land Act 1994*.

management area see section 5.

management unit see section 5.

plan area means the area shown as the plan area on the map in schedule 1.

project of regional significance means a project the Coordinator-General, having regard to the matters mentioned in the *State Development and Public Works Organisation Act* 1971, section 27, decides is a project of regional significance for the purposes of this plan.

project of State significance means a project declared under the State Development and Public Works Organisation Act 1971 to be a significant project. **resource operations plan** means the resource operations plan to implement this plan.

this plan means this water resource plan.

volumetric limit, for a water licence, has the same meaning as *volumetric limit* has in the Act, section 120B, for a water allocation.

works replacing works means works that, in relation to the works being replaced, are a replacement bore within the meaning of the Code for Self-assessable Development of Replacement Bores.

Note—

A copy of the code is available on the department's website.

Endnotes

1 Index to endnotes

		Page
2	Key	37
3	Table of reprints	37
4	List of legislation	38
5	List of annotations	39

2 Key

Key to abbreviations in list of legislation and annotations

Key		Explanation	Key		Explanation
AIA	=	Acts Interpretation Act 1954	(prev)	=	previously
amd	=	amended	proc	=	proclamation
amdt	=	amendment	prov	=	provision
ch	=	chapter	pt	=	part
def	=	definition	pubd	=	published
div	=	division	R[X]	=	Reprint No. [X]
exp	=	expires/expired	RA	=	Reprints Act 1992
gaz	=	gazette	reloc	=	relocated
hdg	=	heading	renum	=	renumbered
ins	=	inserted	rep	=	repealed
lap	=	lapsed	(retro)	=	retrospectively
notfd	=	notified	rv	=	revised version
num	=	numbered	S	=	section
o in c	=	order in council	sch	=	schedule
om	=	omitted	sdiv	=	subdivision
orig	=	original	SIA	=	Statutory Instruments Act 1992
р	=	page	SIR	=	Statutory Instruments Regulation 2012
para	=	paragraph	SL	=	subordinate legislation
prec	=	preceding	sub	=	substituted
pres	=	present	unnum	=	unnumbered
prev	=	previous			

3 Table of reprints

A new reprint of the legislation is prepared by the Office of the Queensland Parliamentary Counsel each time a change to the legislation takes effect.

The notes column for this reprint gives details of any discretionary editorial powers under the *Reprints Act 1992* used by the Office of the Queensland Parliamentary Counsel in preparing it. Section 5(c) and (d) of the Act are not mentioned as they contain mandatory

Endnotes

requirements that all amendments be included and all necessary consequential amendments be incorporated, whether of punctuation, numbering or another kind. Further details of the use of any discretionary editorial power noted in the table can be obtained by contacting the Office of the Queensland Parliamentary Counsel by telephone on 3003 9601 or email legislation.queries@oqpc.qld.gov.au.

From 29 January 2013, all Queensland reprints are dated and authorised by the Parliamentary Counsel. The previous numbering system and distinctions between printed and electronic reprints is not continued with the relevant details for historical reprints included in this table.

Reprint No.	Amendments included	Effective	Notes
1	none	31 March 2006	
1A	2009 SL No. 280	18 December 2009	

Amendments included Not	es
2013 Act No. 23	
2014 Act No. 29	
2014 SL No. 142	
	2013 Act No. 23 2014 Act No. 29

4 List of legislation

Regulatory impact statements

For subordinate legislation that has a regulatory impact statement, specific reference to the statement is included in this list.

Explanatory notes

All subordinate legislation made on or after 1 January 2011 has an explanatory note. For subordinate legislation made before 1 January 2011 that has an explanatory note, specific reference to the note is included in this list.

Water Resource (Great Artesian Basin) Plan 2006 SL No. 49

made by the Governor in Council on 30 March 2006 notfd gaz 31 March 2006 pp 1282–5 commenced on date of notification exp 1 September 2016 (see 2000 Act No. 34 s 52A(3)) Note—An explanatory note was prepared.

amending legislation—

Sustainable Planning Regulation 2009 SL No. 280 ss 1-2, pt 9 div 40

notfd gaz 27 November 2009 pp 1001–6 ss 1–2 commenced on date of notification remaining provisions commenced 18 December 2009 (see s 2)

Land, Water and Other Legislation Amendment Act 2013 No. 23 ss 1, 2(d), 352 sch 1 pt 2

date of assent 14 May 2013 ss 1–2 commenced on date of assent remaining provisions commenced 27 September 2013 (2013 SL No. 189)

Land and Other Legislation Amendment Act 2014 No. 29 s 1, pt 12 div 6

date of assent 28 May 2014 commenced on date of assent

Water Resource Plans Amendment Plan (No. 1) 2014 SL No. 142 pts 1, 13

notfd <www.legislation.qld.gov.au> 27 June 2014 commenced on date of notification

5 List of annotations

Decisions about taking water

s 10 amd 2014 SL No. 142 s 101

Limitation on taking or interfering with water—Act, s 20(2)

s 11 prov hdg 2013 No. 23 s 352 sch 1 pt 2

PART 4—STRATEGIES FOR ACHIEVING OUTCOMES

Division 3—Clarence Moreton management area

div hdg sub 2014 SL No. 142 s 102

Continued taking of water in Mulgildie management area authorised

s 13 om 2014 SL No. 142 s 103

Continued taking of water in Clarence Moreton management area authorised

s 14 amd 2014 SL No. 142 s 104

Granting water licences

s 15 sub 2014 SL No. 142 s 105

Division 5—Granting water from State reserve

div hdg sub 2014 SL No. 142 s 106

Details of water licences in resource operations plan

s 27 om 2014 SL No. 142 s 107

Water licences for town water supply purposes

s 28 om 2014 SL No. 142 s 107

Granting water from general reserve

s 29 om 2014 SL No. 142 s 107

Criteria for protection of flow of water to springs and baseflow to watercourses

s 31 om 2014 SL No. 142 s 108

Relationship with Sustainable Planning Act 2009

prov hdg amd 2009 SL No. 280 s 178(1)

s 35 amd 2009 SL No. 280 s 178(2)–(3); 2014 Act No. 29 s 150

Measuring devices

s 36 om 2014 SL No. 142 s 109

PART 5—MONITORING AND REPORTING REQUIREMENTS

pt hdg sub 2014 SL No. 142 s 110

Endnotes

Monitoring and reporting requirements

sub 2014 SL No. 142 s 110

Minister's report on plan—Act, s 53

s 38 sub 2014 SL No. 142 s 110

Review of plan

s 39 om 2014 SL No. 142 s 110

Implementation schedule

s **40** om 2014 SL No. 142 s 111

PART 7—AMENDMENTS OF OTHER WATER RESOURCE PLANS

pt 7 (ss 43-63) om R1 (see RA ss 7(1)(k) and 40)

SCHEDULE 5—GENERAL RESERVE

sub 2014 SL No. 142 s 112

© State of Queensland 2014

Authorised by the Parliamentary Counsel