

#### Queensland

# Water Plan (Moreton) (Water Planning Framework Changes) Amendment Plan 2017

### Subordinate Legislation 2017 No. 199

made under the

Water Act 2000

#### Contents

		Page		
1	Short title	3		
2	Plan amended			
3	Insertion of new s 6A	3		
	6A Zones	3		
4	Amendment of s 19 (Application of div 2)	3		
5	Amendment of s 25 (Granting or reserving unallocated water)			
6	Amendment of s 27 (Process for Act, ss 176 and 184A)			
7	Amendment of s 42 (Authorising existing taking of water from Morto Vale Pipeline)			
8	Amendment of s 43 (Application of div 7)	4		
9	Amendment of s 56 (Amending water licences)			
10	Amendment of s 61 (Releasing water through fish ways)	4		
11	Amendment of s 63 (Limitation on taking groundwater—Act, s 20(2			
12	Amendment of s 64 (Decisions about taking groundwater)			
13	Amendment of s 65 (Amending water licences to take groundwater			
14	Amendment of s 66 (Limitation on taking groundwater—Act, s 20(2	)) 5		
15	Amendment of s 67 (Decisions about taking groundwater)			
16	Omission of s 69 (Boundaries of supplemented groundwater area)			
17	Omission of s 71 (Implementation area 4)	6		

#### Contents

18	Amendment of s	72 (Continued taking of groundwater authorised)	6	
19	Amendment of s	73 (Granting water licences)	6	
20		74 (Water sharing rules for unsupplemented	6	
21	Amendment of s 75 (Amending water licences to state an annual volumetric limit)			
22	Amendment of s	76 (Limitation on taking groundwater—Act, s 20(2))	7	
23	Amendment of s 77 (Decisions about taking groundwater)			
24	Amendment of s	78 (Continued taking of groundwater authorised)	7	
25	Amendment of s	79 (Granting water licences)	8	
26	Amendment of s	82 (Limitation on taking groundwater—Act, s 20(2))	8	
27	Amendment of s	85 (Limitation on taking overland flow water)	8	
28		87 (Licensing existing taking of overland flow water	9	
29	Amendment of s	90 (Monitoring and reporting requirements)	9	
30	Replacement of	s 95 (Implementation schedule)	9	
	95 Imple	mentation schedule	9	
31	Amendment of s 96 (Minor or stated amendment of plan—Act, s 57) 10			
32	Replacement of schs 1–4 1			
	Schedule 1	Plan area	10	
	Schedule 2	Groundwater management areas	11	
	Schedule 3	Implementation areas for Lockyer Valley groundwat management area	ter 12	
	Schedule 4	Subcatchment areas	13	
33	Insertion of new sch 5A			
	Schedule 5A	Trading zones	15	
34	Amendment of sch 6 (Nodes)			
35	Amendment of sch 13 (Priority areas)			
36	Amendment of sch 15 (Dictionary)			

#### 1 Short title

This plan may be cited as the Water Plan (Moreton) (Water Planning Framework Changes) Amendment Plan 2017.

#### 2 Plan amended

This plan amends the *Water Plan (Moreton)* 2007.

#### 3 Insertion of new s 6A

Part 2—

insert—

#### 6A Zones

- (1) Each of the zones shown on the map in schedule 5A is a trading zone for this plan.
- (2) Each zone includes—
  - (a) each part of a watercourse, lake or spring that lies within the zone; and
  - (b) those sections of tributaries where there is access to flow or pondage from a watercourse or lake within the zone.

### 4 Amendment of s 19 (Application of div 2)

Section 19(b), 'water grid manager'—

omit, insert—

bulk water supply authority

### 5 Amendment of s 25 (Granting or reserving unallocated water)

(1) Section 25(a), 'significant'—

omit, insert—

coordinated

(2) Section 25(c), 'resource operations plan'—

omit, insert—

water management protocol

#### 6 Amendment of s 27 (Process for Act, ss 176 and 184A)

Section 27(2)—
omit.

### 7 Amendment of s 42 (Authorising existing taking of water from Morton Vale Pipeline)

Section 42(1), 'SunWater'—

omit, insert—

SEQ Water

#### 8 Amendment of s 43 (Application of div 7)

Section 43, 'the resource operations plan'—

omit, insert—

section 146 of the Act

### 9 Amendment of s 56 (Amending water licences)

Section 56(2), 'under a process in the resource operations plan'—

omit.

#### 10 Amendment of s 61 (Releasing water through fish ways)

Section 61, from 'the environmental'—

omit, insert—

each resource operations licence must include environmental management rules for the release of the water.

### 11 Amendment of s 63 (Limitation on taking groundwater—Act, s 20(2))

Section 63, heading, 's 20(2)'—
omit, insert—

s 101

### 12 Amendment of s 64 (Decisions about taking groundwater)

Section 64(3)(d)—
omit.

### 13 Amendment of s 65 (Amending water licences to take groundwater)

Section 65(2), ', under a process in the resource operation plan,'—

omit.

### 14 Amendment of s 66 (Limitation on taking groundwater—Act, s 20(2))

Section 66, heading, 's 20(2)'—
omit, insert—

s 101

### 15 Amendment of s 67 (Decisions about taking groundwater)

Section 67(3)(d)—
omit.

### Omission of s 69 (Boundaries of supplemented groundwater area)

Section 69—

omit.

#### 17 Omission of s 71 (Implementation area 4)

Section 71—

### 18 Amendment of s 72 (Continued taking of groundwater authorised)

- (1) Section 72(2) and (3)— *omit, insert*
  - (2) If the chief executive is reasonably satisfied the outcomes mentioned in part 3 or the objectives mentioned in part 4 are not being achieved, the chief executive may, under section 116 of the Act, grant a water licence to the owner to take groundwater using the bore.
- (2) Section 72(4)—
  renumber as section 72(3).

#### 19 Amendment of s 73 (Granting water licences)

(1) Section 73(1), 'section 37'—

omit, insert—

section 36

(2) Section 73(2), 'section 212'—

omit, insert—

section 116

### Amendment of s 74 (Water sharing rules for unsupplemented groundwater)

Section 74(1), 'resource operations plan'— *omit, insert*—

#### water management protocol

### Amendment of s 75 (Amending water licences to state an annual volumetric limit)

Section 75(2), ', under a process in the resource operations plan,'—

omit.

### Amendment of s 76 (Limitation on taking groundwater—Act, s 20(2))

Section 76, heading, 's 20(2)'—

omit, insert—

s 101

### 23 Amendment of s 77 (Decisions about taking groundwater)

Section 77(2)(d)—
omit.

### 24 Amendment of s 78 (Continued taking of groundwater authorised)

(1) Section 78(2) and (3)— *omit. insert*—

- (2) If the chief executive is reasonably satisfied the outcomes mentioned in part 3 or the objectives mentioned in part 4 are not being achieved, the chief executive may, under section 116 of the Act, grant a water licence to the owner to take groundwater using the bore.
- (2) Section 78(4)—
  renumber as section 78(3).

### 25 Amendment of s 79 (Granting water licences)

(1) Section 79(1), 'section 37'—
omit, insert—

section 36

(2) Section 79(2), 'section 212'—

omit, insert—

section 116

### Amendment of s 82 (Limitation on taking groundwater—Act, s 20(2))

Section 82, heading, 's 20(2)'—
omit, insert—

s 101

### 27 Amendment of s 85 (Limitation on taking overland flow water)

(1) Section 85(1)(c), after 'sensitive'—

insert—

urban

- (2) Section 85(1)(f)— *omit, insert*
  - (f) contaminated agricultural runoff water; or
- (3) Section 85(2), definition contaminated agricultural runoff water—

omit, insert—

contaminated agricultural runoff water means overland flow water that contains, or is likely to contain, excess nutrients or farm chemicals at levels potentially harmful to the quality of the water in a watercourse.

### Amendment of s 87 (Licensing existing taking of overland flow water using works)

(1) Section 87(1), 'section 37'—

omit, insert—

section 36

(2) Section 87(2), ', under a process in the resource operations plan,'—

omit.

### Amendment of s 90 (Monitoring and reporting requirements)

Section 90(1), 'resource operations plan'—
omit, insert—

water management protocol

### 30 Replacement of s 95 (Implementation schedule)

Section 95—

omit, insert—

### 95 Implementation schedule

- (1) This section states the proposed arrangements for implementing this plan.
- (2) Within 4 years after the commencement, it is proposed to amend this plan—
  - (a) to convert authorisations in the priority area to water allocations; and
  - (b) to deal with unallocated surface water available for future water requirements in the priority area.
- (3) Within 4 years after the commencement, it is proposed to amend—
  - (a) the water management protocol to make water allocation change rules; and

- (b) each resource operations licence that relates to the priority area—
  - (i) to make environmental management rules; and
  - (ii) to implement the monitoring requirements in part 9 for the priority area; and
- (c) the operations manual required under each resource operations licence that relates to the priority area to make—
  - (i) water sharing rules; and
  - (ii) seasonal water assignment rules.
- (4) Subsections (2) and (3) do not limit the matters that may be included in the water management protocol.

### Amendment of s 96 (Minor or stated amendment of plan—Act, s 57)

(1) Section 96, heading, 's 57'—

omit. insert—

s 51

(2) Section 96, 'section 57(b)'—

omit, insert—

section 51(2)(a)

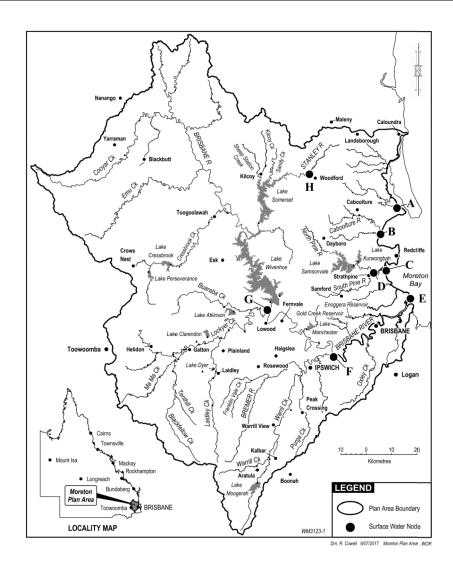
### 32 Replacement of schs 1-4

omit. insert—

Schedules 1 to 4—

### Schedule 1 Plan area

section 4



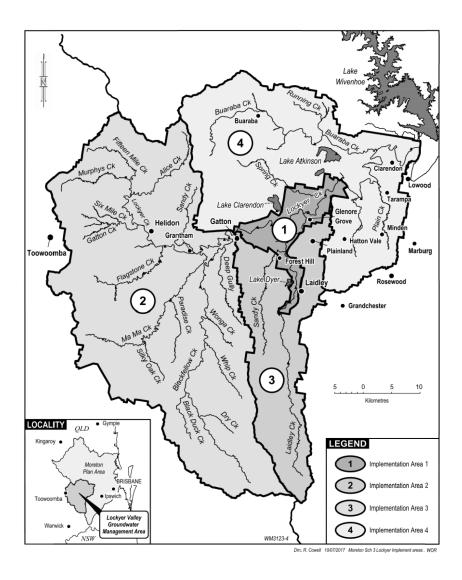
## Schedule 2 Groundwater management areas

section 5(1)



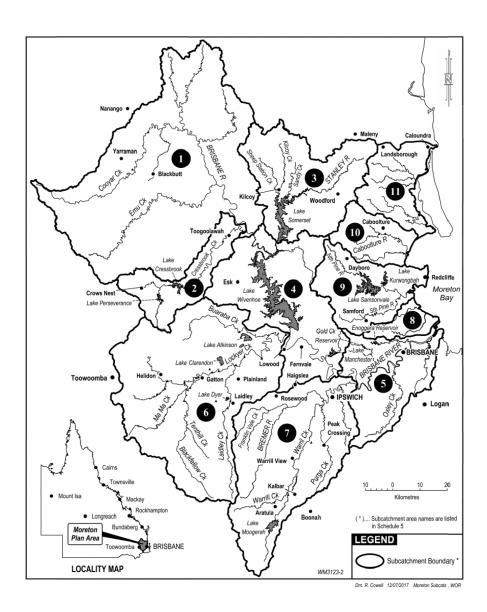
Schedule 3 Implementation areas for Lockyer Valley groundwater management area

### section 5(2)



### Schedule 4 Subcatchment areas

section 6

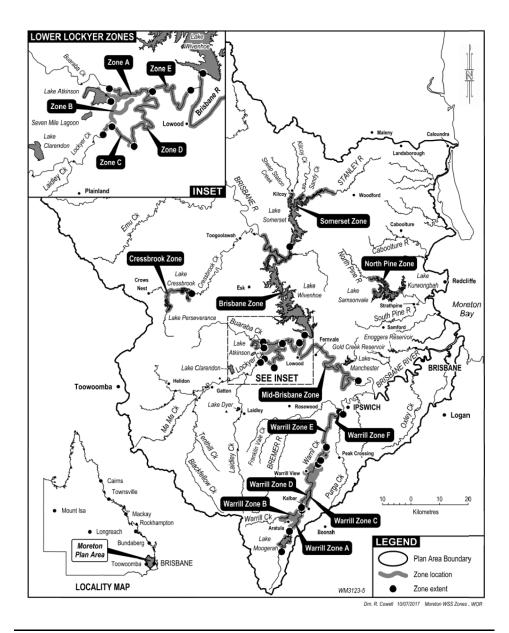


#### 33 Insertion of new sch 5A

After schedule 5—
insert—

### Schedule 5A Trading zones

#### section 6A



### 34 Amendment of sch 6 (Nodes)

Schedule 6, entry for node D, '7.5km'—

omit, insert—

8.0km

#### 35 Amendment of sch 13 (Priority areas)

- (1) Schedule 13, sections 1 and 3—omit.
- (2) Schedule 13, section 2, heading— *omit, insert*—

#### Priority area

(3) Schedule 13, section 2, 'Priority area 2'— *omit, insert*—

#### The *priority area*

(4) Schedule 13, section 2 renumber as section 1.

### 36 Amendment of sch 15 (Dictionary)

(1) Schedule 15, definitions infrastructure operating rules, priority area 1, priority area 2, priority area 3, resource operations plan, SunWater, this plan and water sensitive design—

omit.

(2) Schedule 15—

insert—

priority area see schedule 13, section 1.

water management protocol means a water management protocol made to implement this plan.

water sensitive urban design means design that

integrates the management of the water cycle into urban design to—

- (a) minimise the effects of development on the water cycle and the environment; and
- (b) address matters related to the supply and use of the water.
- (3) Schedule 15, definition *allowable urban purpose*, paragraph (a), after 'sensitive'—

insert—

urban

#### Endnotes

#### **ENDNOTES**

- 1 Made by the Governor in Council on 28 September 2017.
- 2 Notified on the Queensland legislation website on 29 September 2017.
- 3 The administering agency is the Department of Natural Resources and Mines.

© State of Queensland 2017