

#### Queensland

# **Liquor Amendment Regulation (No. 1)** 2011

#### Subordinate Legislation 2011 No. 147

made under the

Liquor Act 1992

#### Contents

			Page
1	Short title		2
2	Regulation amended		2
3	Replacement of s 3B (Drink safe precincts—Act, s 173P(1))		2
	3B Dr	nk safe precincts—Act, s 173P(1)	2
4	Replacement of schs 12 to 14		3
	Schedule 12	Fortitude Valley	
	Schedule 13	Surfers Paradise	
	Schedule 14	Townsville CBD	

#### 1 Short title

This regulation may be cited as the *Liquor Amendment Regulation (No. 1) 2011*.

#### 2 Regulation amended

This regulation amends the *Liquor Regulation 2002*.

## 3 Replacement of s 3B (Drink safe precincts—Act, s 173P(1))

Section 3B—

omit, insert—

#### **'3B** Drink safe precincts—Act, s 173P(1)

- '(1) For the Act, section 173P(1), the following areas are prescribed as drink safe precincts—
  - (a) the area marked as the drink safe precinct on the map of Fortitude Valley in schedule 12;
  - (b) the area marked as the drink safe precinct on the map of Surfers Paradise in schedule 13:
  - (c) the area marked as the drink safe precinct on the map of Townsville CBD in schedule 14.
- '(2) The eastern boundary of the drink safe precinct on the map of Surfers Paradise in schedule 13 is to be taken to show the low-water mark at ordinary spring tides from a point directly opposite the northern side of View Avenue in a direct line to a point directly opposite the southern side of Hamilton Avenue.
- '(3) If the boundary of a drink safe precinct on a map in schedule 12, 13 or 14 is shown to run along a road casement, the following apply—
  - (a) if the road casement is inside the boundary of the drink safe precinct—any footpath forming part of the road casement is also inside the boundary of the drink safe precinct;
  - (b) if the road casement is outside the boundary of the drink safe precinct—any footpath forming part of the road

Page 2 2011 SL No. 147

casement is also outside the boundary of the drink safe precinct.

#### '(4) In this section—

**footpath** means an area open to the public that is designated for, or has as 1 of its main uses, use by pedestrians.'.

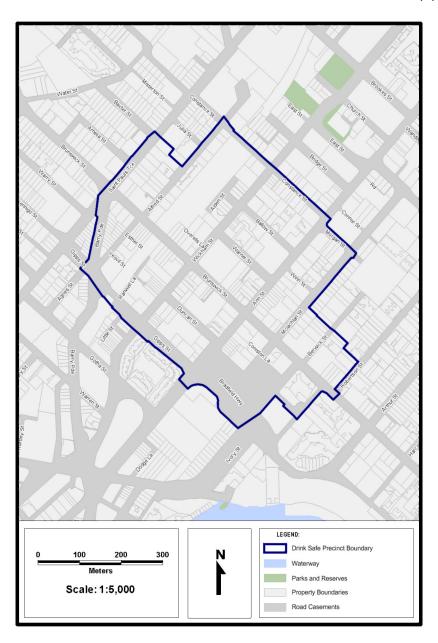
#### 4 Replacement of schs 12 to 14

Schedules 12 to 14—
omit, insert—

2011 SL No. 147 Page 3

## **'Schedule 12 Fortitude Valley**

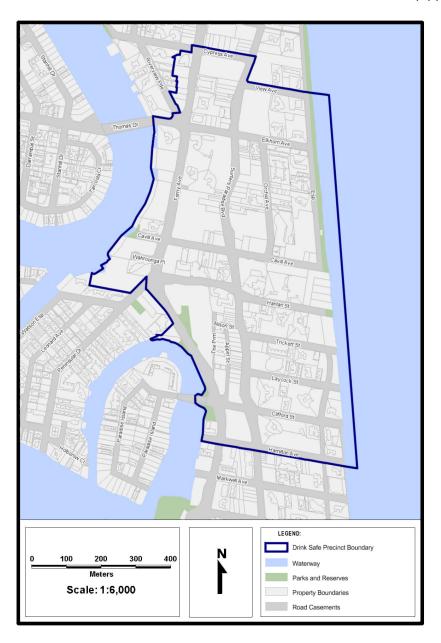
section 3B(1)(a)



Page 4 2011 SL No. 147

#### 'Schedule 13 Surfers Paradise

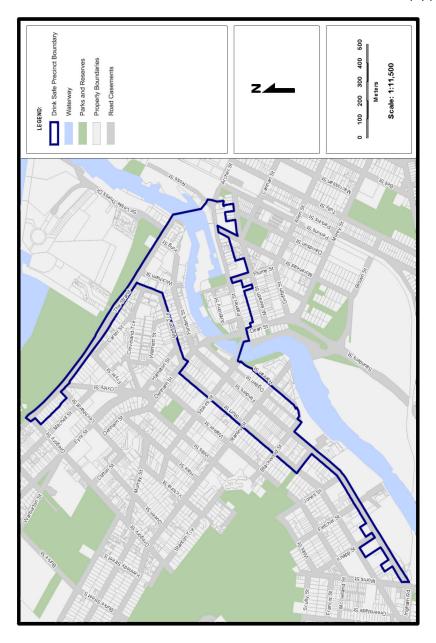
section 3B(1)(b)



2011 SL No. 147 Page 5

### 'Schedule 14 Townsville CBD

section 3B(1)(c)



Page 6 2011 SL No. 147

#### **ENDNOTES**

- 1 Made by the Governor in Council on 4 August 2011.
- 2 Notified in the gazette on 5 August 2011.
- 3 Laid before the Legislative Assembly on . . .
- 4 The administering agency is the Department of Justice and Attorney-General.

© State of Queensland 2011

2011 SL No. 147 Page 7