

Fisheries Act 1994

# **Fisheries Regulation 2008**

Reprinted as in force on 1 July 2011

Reprint No. 3A revised edition

This reprint is prepared by the Office of the Queensland Parliamentary Counsel Warning—This reprint is not an authorised copy

## Information about this reprint

This regulation is reprinted as at 1 July 2011. The reprint shows the law as amended by all amendments that commenced on or before that day (Reprints Act 1992 s 5(c)).

The reprint includes a reference to the law by which each amendment was made—see list of legislation and list of annotations in endnotes. Also see list of legislation for any uncommenced amendments.

This page is specific to this reprint. See previous reprints for information about earlier changes made under the Reprints Act 1992. A table of reprints is included in the endnotes.

#### Also see endnotes for information about—

- when provisions commenced
- editorial changes made in earlier reprints.

#### Spelling

The spelling of certain words or phrases may be inconsistent in this reprint or with other reprints because of changes made in various editions of the Macquarie Dictionary (for example, in the dictionary, 'lodgement' has replaced 'lodgment'). Variations of spelling will be updated in the next authorised reprint.

#### **Dates shown on reprints**

**Reprints dated at last amendment** All reprints produced on or after 1 July 2002, authorised (that is, hard copy) and unauthorised (that is, electronic), are dated as at the last date of amendment. Previously reprints were dated as at the date of publication. If an authorised reprint is dated earlier than an unauthorised version published before 1 July 2002, it means the legislation was not further amended and the reprint date is the commencement of the last amendment.

If the date of an authorised reprint is the same as the date shown for an unauthorised version previously published, it merely means that the unauthorised version was published before the authorised version. Also, any revised edition of the previously published unauthorised version will have the same date as that version.

**Replacement reprint date** If the date of an authorised reprint is the same as the date shown on another authorised reprint it means that one is the replacement of the other.

Revised edition indicates further material has affected existing material. For example—

- a correction
- a retrospective provision
- other relevant information.



### Queensland

# **Fisheries Regulation 2008**

		Page
Chapter 1	Preliminary	
Part 1	Introduction	
1	Short title	39
2	Commencement	39
Part 2	Interpretation	
Division 1	Relationship with management plans	
3	Regulation to be read with particular management plans	39
Division 2	Definitions	
4	Dictionary	40
Division 3	Scientific names for fish	
5	Definition for div 3	40
6	Scientific names for species of fish	40
7	Alternative scientific names in prescribed reference documents .	41
8	Inconsistency between prescribed reference and scheduled names	41
Division 4	Matters relating to fisheries declarations	
9	References to regulated waters by name or description	42
10	Regulated period for prohibited or restricted activities in regulated waters	42
11	Activity prohibited or restricted at all times if no regulated period stated	42
12	References to taking a particular quantity of fish	42
Division 5	Matters relating to authorities and commercial fisheries	
13	References to an authority includes its conditions	43
14	References to activities carried out under an authority	43
15	Who is a commercial fisher	43
15A	What is a commercial fishery	43
16	References to the licence in a fishery provision	44

Division 6	Working out boundaries of areas	
17	References to latitudes and longitudes	44
18	References to boundaries, lines, shores and other points	45
19	References to waterways	45
20	References to banks of waterways	45
Division 7	Other general provisions aiding interpretation	
21	References to aids to navigation	46
22	References to distances between nets	46
23	References to drops and number of meshes	46
24	References to periods of days or months	46
25	References to times	47
Chapter 2	Regulated waters declarations	
Part 1	Preliminary	
26	Operation of ch 2	48
Part 2	Declaration of regulated waters	
27	Particular waters declared as regulated waters	48
28	Particular regulated waters shown on fisheries regulated waters plans	49
29	Boundaries of regulated waters on fisheries regulated waters plans	49
Part 3	Regulation of activities in regulated waters	
30	Regulated persons	50
31	Activities prohibited or otherwise regulated	51
Part 4	Declarations about taking any fish	
Division 1	Regulated persons	
32	Regulated persons for pt 4	51
Division 2	Taking any fish in regulated waters	
33	Regulated waters for div 2	51
34	Prohibited activities	52
Division 3	Taking any fish in particular shark protection areas	
Subdivision 1	Regulated waters	
35	Regulated waters for div 3	52
Subdivision 2	Prohibited activities	
36	Taking fish generally prohibited	53
Subdivision 3	Exceptions for division 3	
37	Application of sdiv 3	53
	• •	

38	Taking fish by hand or scoop net	53
39	Taking spanner crab	53
40	Surface trolling in Flat Rock (grey nurse shark protection area—western zone)	54
Part 5	Declarations about taking or possessing particular fish	
Division 1	Regulated persons	
41	Regulated persons for pt 5	55
Division 2	Australian bass	
42	Prohibited activities and regulated period	55
Division 3	Barramundi	
43	Regulated waters for div 3	55
44	Prohibited activities and regulated periods	55
45	Exception for div 3	57
Division 3A	Pearl perch, snapper and teraglin	
45A	Regulated waters for div 3A	57
45B	Prohibited activities and regulated period	57
Division 4	Regulated coral reef fin fish	
Subdivision 1	Regulated waters and prohibited activities etc.	
46	Regulated waters for div 4	58
47	Prohibited activities and regulated periods	58
Subdivision 2	Exceptions for division 4	
48	Application of sdiv 2	59
49	Recreational fishing	59
50	Commercial fishing	59
Division 5	Freshwater fish generally	
51	Regulated waters for div 5	60
52	Prohibited activities	62
Division 6	Murray cod in Barwon, Dumaresq and Macintyre rivers	
53	Regulated waters for div 6	62
54	Prohibited activities and regulated period	62
Division 7	Gastropods or bivalve molluscs	
55	Regulated waters for div 7	63
56	Prohibited activities	63
Division 8	Spanner crabs	
57	Prohibited activities and regulated period	63

Division 9	Saucer scallops	
58	Prohibited activities and regulated periods	64
58AA	Prohibited activities and regulated periods for particular regulated waters	64
Division 9A	Tropical rocklobster	
58A	Prohibited activities and regulated period	65
Division 10	Other particular fish	
59	Prohibited activities—black jewfish	65
60	Prohibited activities—bêche-de-mer	65
61	Prohibited activities—fish other than fin fish	65
62	Prohibited activities—mud crab	66
63	Prohibited activities—pearl oysters	66
64	Prohibited activities—worms of the class Polychaeta	66
Part 6	Declarations about possessing or using particular apparatus	
Division 1	Regulated persons	
65	Regulated persons for pt 6	67
Division 2	Possessing or using fishing lines	
66	Prohibited activities	67
Division 3	Possessing or using nets	
67	Regulated waters for div 3	67
68	Prohibited activities	67
Division 4	Using shell dredges	
69	Regulated waters for div 4	68
70	Prohibited activities	68
Part 7	Declarations applying to recreational fishers	
Division 1	Regulated persons	
71	Regulated persons for pt 7	68
Division 2	Taking or possessing particular fish	
Subdivision 1	Great barracuda, pickhandle barracuda and spanish mackerel	
72	Prohibited activities	69
Subdivision 2	Fin fish	
73	Prohibited activities and regulated period—Fraser Island (Indian Head–Waddy Point)	69
74	Prohibited activities—Pine River Bay	69

Subdivision 3	Tropical rocklobster	
75	Prohibited activities and regulated period—Northern rocklobster regulated waters	70
76	Prohibited activities—Southern rocklobster regulated waters	70
Division 3	Possessing or using particular fishing apparatus	
Subdivision 1	Possessing or using any nets	
77	Regulated waters for sdiv 1	71
78	Prohibited activities	71
Subdivision 2	Possessing or using particular nets	
79	Prohibited activities	71
Subdivision 3	Possessing or using spears or spear guns	
80	Regulated waters for sdiv 3	72
81	Prohibited activities	73
Part 8	Declarations about taking or possessing fish for trade or commerce	
Division 1	Regulated persons	
82	Regulated persons for pt 8	73
Division 2	Taking or possessing any fish for trade or commerce	
83	Prohibited activities—Pumicestone Strait	74
84	Prohibited activities and regulated period—Fraser Island (Indian Head–Waddy Point)	74
Division 3	Taking or possessing particular fish for trade or commerce	
85	Prohibited activities—Platypus Bay	74
Part 9	Declarations about possessing or using any nets for taking fish for trade or commerce	
Division 1	Regulated persons	
86	Regulated persons for pt 9	75
Division 2	Possessing or using nets—no regulated period	
87	Regulated waters for div 2	75
88	Prohibited activities	79
89	Exception for Trinity Bay regulated waters	79
Division 3	Possessing or using nets—regulated periods	
90	Regulated waters and regulated periods for div 3	80
91	Prohibited activities	82

Part 10	Declarations about possessing or using particular nets for taking fish for trade or commerce	
Division 1	Regulated persons	
92	Regulated persons for pt 10	82
Division 2	Using any commercial fishing nets	
93	Prohibited activities—spanish mackerel regulated waters	82
94	Prohibited activities—Fraser Island (tailor) regulated waters	83
Division 3	Possessing or using particular commercial fishing nets	
95	Regulated waters for div 3	83
96	Prohibited activities	83
Division 4	Possessing or using particular set mesh nets to take any fish	
97	Regulated waters for div 4	84
98	Prohibited activities and regulated period	86
Division 5	Possessing or using set mesh nets to take particular fish	
99	Regulated waters for div 5	86
100	Prohibited activities	86
101	Exceptions for Wellesley Islands Protected Wildlife Area regulated waters	87
Part 11	Declarations about using particular nets in dugong protected regulated waters (zone A)	
Division 1	Regulated persons	
102	Regulated persons for pt 11	88
Division 2	Hervey Bay-Tin Can Bay (greater dugong protection area) regulated waters	
103	Prohibited activities—Hervey Bay–Tin Can Bay (greater dugong protection area) regulated waters	88
104	Prohibited activities—Mary River–Burrum River (dugong protection area) waters	89
105	Prohibited activities and regulated period—Hervey Bay (dugong protection area) waters	90
106	Prohibited activities—Hervey Bay–Great Sandy Strait waterways (dugong protection area) waters	90
Division 3	Port Clinton (greater dugong protection area) regulated waters	
109	Prohibited activities	91
Division 4	Shoalwater Bay (dugong protection area) regulated waters	
110	Prohibited activities	92

Division 5	Upstart Bay (greater dugong protection area) regulated waters and included areas	
111	Prohibited activities—Upstart Bay (greater dugong protection area) regulated waters	92
Division 6	Hinchinbrook Island (dugong protection area) regulated waters	
114	Prohibited activities	94
Division 7	Other particular regulated waters	
115	Regulated waters for div 7	95
116	Prohibited activities—using mesh nets generally	95
116A	Prohibited activities—using set mesh nets in rivers or creeks	95
Part 12	Declarations about using particular nets in dugong protected regulated waters (zone B)	
Division 1	Regulated persons	
117	Regulated persons for pt 12	96
Division 2	Regulated waters	
118	Regulated waters for pt 12	96
Division 3	Prohibited activities	
119	Prohibited activities—using mesh nets generally	97
120	Using mesh nets in offshore waters	97
120A	Using set mesh nets in nearshore waters	98
121	Using set mesh nets on a headland	98
122	Using set mesh nets in rivers or creeks	99
Part 13	General exceptions	
124	Application of pt 13	99
125	Person may carry out prohibited activity under permit	100
126	Possessing stowed and secured fishing apparatus	100
127	Fishing apparatus testing	101
Chapter 3	Regulated fish declarations	
Part 1	Preliminary	
128	Operation of ch 3 and sch 2	101
129	Relationship with regulated waters declarations	102
Part 2	Regulated fish	
130	Declaration of particular fish as regulated fish	102
131	Fish regulated by form	103
132	Fish regulated by gender or reproductive capacity	103
133	Fish regulated by number separately	103

$\sim$		
いの	nte	nıs

134	Fish regulated by number separately and in combination	104
135	Fish regulated by size.	104
136	Fish regulated by volume	105
137	Fish regulated by weight	105
138	Declaration subject to condition	105
139	Fish declared to be regulated fish in more than 1 way	106
Part 3	Regulation of activities involving regulated fish	
140	Meaning of activity involving regulated fish	106
141	Particular activities involving regulated fish are prohibited activities	106
142	Regulated person not to carry out prohibited activity involving regulated fish	107
143	Regulated fish declarations may apply differently	107
Part 4	Declaration and regulation of particular regulated fish	
Division 1	Declaration and regulation of total number of regulated coral reef fin fish	
144	Total number of regulated coral reef fin fish	108
145	When other regulated fish declarations apply despite s 144	108
146	When s 144 applies despite other regulated fish declarations	109
147	Fillets counted as whole fish	109
Division 2	Other particular declarations	
148	Particular fish taken from regulated waters	110
Part 5	Special provisions for extended licensed charter fishing trips	
Division 1	Application	
149	Application of pt 5	110
Division 2	Regulated coral reef fin fish	
150	Extended number for regulated coral reef fin fish	111
151	Form of regulated coral reef fin fish for extended licensed charter fishing trip.	111
Division 3	Fin fish other than regulated coral reef fin fish	
152	Extended number for other particular fin fish	112
153	Form of other particular fin fish for extended licensed charter fishing trip	112
Part 6	Measurement of fish	
Division 1	Size	
154	Balmain bug	113
155	Blue swimmer crab	113

156	Moreton Bay bug	114
157	Fin fish (general provisions)	114
157A	Fin fish (interdorsal length for shark or ray)	115
158	Mud crab	116
159	Painted crayfish	116
160	Pearl oyster	117
161	Three-spotted crab	117
162	Saucer scallop	117
163	Spanner crab	117
164	Trochus	118
Division 2	Total volume	
165	How total volume must be measured	118
Division 3	Weight	
166	Green snails	119
Division 4	Quantity	
167	Threshold percentage of saucer scallops	119
Part 7	General exceptions	
168	Application of pt 7	120
169	Person may carry out prohibited activity under permit	120
170	Person possessing fish in regulated form for immediate consumption	120
171	Recreational fisher possessing fin fish for bait	120
172	Person possessing fish in regulated form on a transport boat	121
173	Possession of regulated fish obtained from particular persons	121
174	Possession of fish for display in aquarium	121
175	Possession of mollusc shells for collection	121
Chapter 4	Other fisheries declarations	
Part 1	Regulated fishing apparatus declarations	
Division 1	Preliminary	
176	Operation of pt 1	122
177	Relationship with regulated waters declarations	122
Division 2	Declarations applying generally	
178	Regulation of commercial fishing apparatus	123
179	Using nets—general	123
180	Prohibition of possession or use of purse seine nets	124

Division 3	Declarations for trade or commerce	
181	Using nets in a commercial fishery	124
Division 4	Declarations for recreational fishers	
Subdivision 1	Regulation of particular fishing apparatus in non-tidal waters	
182	Application of sdiv 1	124
183	Prohibition of use of particular nets	124
184	Scoop nets	125
185	Canister traps	125
185A	Collapsible traps	125
185B	Dillies	125
185C	Funnel traps	125
185D	Round traps	126
185E	Freshwater traps	126
185F	Fishing lines and hooks	127
Subdivision 2	Regulation of particular fishing apparatus in tidal waters	
186	Application of sdiv 2	128
187	Prohibition of use of particular traps	128
187A	Cast nets	128
187B	Scoop nets	128
187C	Seine nets	129
188	Using crab apparatus	129
189	Using fishing lines and hooks	130
190	Using hand-held forks	130
191	Using hand pumps	131
192	Using shell dredges	131
194	Using spears or spear guns	131
Division 5	General exception	
195	Person may carry out prohibited activity under permit	131
Part 2	Regulated fishing method declarations	
Division 1	Preliminary	
196	Operation of pt 2	132
Division 2	Declarations applying generally	
197	Taking fish using fishing apparatus	132
198	Particular fishing methods prohibited	133

Division 3	Declarations applying to recreational fishers	
199	Taking regulated coral reef fin fish	133
Division 4	General exception	
200	Person may carry out prohibited activity under permit	134
Chapter 5	Authorities	
Part 1	Preliminary	
201	Simplified outline of ch 5	134
Part 2	General provisions about authorities	
Division 1	Types of authorities	
Subdivision 1	Prescribed authorities	
202	Purpose of sdiv 1	135
203	Types of authorities	135
204	Types of permits	136
205	Types of licences	136
Subdivision 2	Other authorities	
206	Types of quota authorities under regulation	137
207	Types of quota authorities under management plans	137
Division 2	Authorisations under authorities	
208	Authorisations subject to regulation, management plans and authorities	137
209	Authority holder only requires 1 authority for an activity	138
Division 3	Register of authorities	
210	Particulars to be contained in register—Act, s 73	138
211	Holder to notify chief executive of particular changes—Act, s 73.	139
Division 4	Other matters	
212	Authorities that continue after holder's death—Act, s 70C	140
213	Authorities in which inspectors may have an interest	140
Part 3	Resource allocation authorities	
Division 1	Preliminary	
214	Meaning of prescribed development purpose for declared fish habitat area	141
Division 2	Issue of and authorisation under resource allocation authorities	
215	Restriction on issue of particular resource allocation authorities.	142
216	Authorisation under resource allocation authority	143

Part 4	Permits	
Division 1	Restrictions on issue of particular permits	
217	Prohibition on issue of permit for possessing or using purse seine net	144
218	Restriction on issue of permit for taking or possessing maray or Australian sardine.	144
Division 2	Authorisations under particular permits	
219	Developmental fishing permit	145
220	Indigenous fishing permit	145
220A	Stocked impoundment permit	146
Division 3	Conditions under particular permits	
220B	General fisheries permit for release of nonindigenous fisheries resources into nontidal waters	146
Part 5	Licences, other than licences for commercial fishing	
Division 1	Carrier boat licence	
222A	Restriction on issue of licence for commercial spanner crab fishery (managed area A).	146
222B	Restriction on issue of licence for commercial spanner crab fishery (managed area B)	147
223	Authorisation under carrier boat licence	147
Division 2	Charter fishing licence	
224	Authorisation under charter fishing licence	148
225	Condition of charter fishing licence	148
Part 6	General provisions about authorities for commercial fishing	
Division 1	Authorities for sale of fisheries resources	
226	Conditions of authority	148
Division 2	Conditions about boat marks	
227	Application of div 2	149
228	Reference to a boat mark for an authorised boat	149
229	Requirements for placing boat mark on authorised boat	150
230	Authorised boat must not be used without boat mark	151
231	Requirement to remove boat mark	151
Part 7	Commercial fisher licence	
Division 1	Authorisation—general	
232	Authorisation—commercial fisher	152
233	Authorisation—assistant fisher.	152

Subdivision 1 Preliminary  234 Definitions for div 2	153 154
235 Meaning of ready to fish	154
200 Integrining of ready to high	
Subdivision 2 Fishing priorities	
236 Fishing priority—ocean beach fisheries	155
237 Fishing priority—other commercial fisheries	155
238 Duration of fishing priority	156
Joint fishers taken to be 1 fisher	156
Subdivision 3 Offences relating to fishing priorities	
Interfering with ocean beach fishery flag	156
Obstructing exercise of a fishing priority	156
Division 3 Conditions	
General conditions of a commercial fisher licence	157
Division 4 Other matters	
Commercial fisher licence not transferable	157
Part 8 Commercial fishing boat licence	
Division 1 Issue	
244 Restriction on issue of commercial fishing boat licences	158
245 Requirement to decide number of tender boats for commercial fishing boat licences	158
Division 2 Authorisation	
246 Authorisation under a commercial fishing boat licence	159
Division 3 Conditions	
General conditions of a commercial fishing boat licence	160
Part 9 Commercial harvest fishery licence	
248 Authorisation under a commercial harvest fishery licence	162
Chapter 6 General provisions about fishery symbols	
Part 1 Preliminary	
Simplified outline of ch 6	163
Part 2 Fishery symbols for particular commercial fisheries	
250 Particular fishery symbols included in particular management plans	163
Part 3 Writing fishery symbols	
Division 1 General provisions	
Writing fishery symbols on commercial fishing boat or harvest fishery licence	164

252	Restriction on writing multiple fishery symbols	165
Division 2	Particular fishery symbols	
252A	Restriction on writing fishery symbol 'E'	165
253	Restrictions on writing fishery symbol 'SM'	165
253A	Restrictions on writing fishery symbol 'C2'	165
253B	Restrictions on writing fishery symbol 'C3'	166
Division 3	Fishery symbols on licences for use of boats of particular lengths	
253C	Definition for div 3	166
254	Restriction on writing fishery symbols on licences allowing the use of boats of particular lengths in commercial fisheries	167
254A	Exception for surrender or amendment of authority	167
254B	Exception for particular fishery symbol movement applications	167
Part 4	Moving fishery symbols	
255	Definitions for pt 4	168
256	Application to move fishery symbol to another licence	168
257	Deciding application	169
258	Amendments required if application approved	169
259	Information notice about refusal of conditions	170
Part 5	General provisions about authorisations under licences with fishery symbols	
260	Authorisation under licences on which fishery symbols are written	171
261	Fishery symbol does not authorise taking fish in particular Joint Authority fisheries	171
261A	Restriction on amending a licence to reflect boat modification or replacement	172
Part 6	Conditions applying generally to licences with fishery symbols	
262	Application of pt 6	173
263	Taking fish in a fishery area of a commercial fishery	173
264	Taking fish in an area stated on a licence	173
265	Taking particular fish	173
266	Using fishing apparatus	174
267	Taking fish in a particular way	174
268	Taking fish during a fishery period	175
269	Activities prohibited or restricted in particular areas within fishery areas	175

270	Conditions of licence may apply in more than 1 way	175
271	Conditions of licences on which more than 1 fishery symbol is written	175
271A	Condition of licence if fishery symbol identifies more than 1 fishery	176
Chapter 7	Commercial harvest fisheries	
Part 1	Aquarium fish fishery ('A1', 'A2')	
Division 1	Definition	
272	What is the aquarium fish fishery	177
Division 2	Fishery symbols and area	
273	Fishery symbols	177
274	Fishery area	177
Division 3	Conditions about taking fish in fishery—general	
275	What fish may be taken	178
276	Where fish may be taken	179
277	Other conditions about taking fish	179
278	Use of fishing lines	180
279	Use of cast nets	180
280	Use of scoop nets	180
281	Use of mesh nets	181
282	Selling fish	181
Division 4	Additional authorisations and conditions for licences with fishery symbol 'A1'	
283	Application of div 4	181
284	Nominees for taking or selling fish	181
285	Who may take fish	182
286	Selling fish	182
Division 5	Additional authorisations and conditions for licences with fishery symbol 'A2'	
287	Application of div 5	182
288	Who may take fish	182
Part 2	Bêche-de-mer fishery (east coast) ('B1')	
290	What is the bêche-de-mer fishery	183
291	Fishery symbol	183
292	Fishery area	183
293	What fish may be taken	183
294	Nominees for taking or selling bêche-de-mer	184

295	Who may take bêche-de-mer	184
296	Permitted ways of taking bêche-de-mer	184
297	General conditions of taking bêche-de-mer	184
298	Annual quota	185
299	Selling bêche-de-mer	185
300	VMS equipment and other requirements apply	185
Part 3	Coral fishery ('D')	
301	What is the coral fishery	185
302	Fishery symbol	185
303	Fishery area	186
304	What fish may be taken	186
305	Nominees for taking or selling coral	186
306	Who may take coral	186
307	Where coral may be taken	187
308	Permitted ways of taking coral	187
309	Annual quota	187
310	Selling coral	187
Part 3A	Eel Fishery ('E')	
Division 1	Definition	
310A	What is the eel fishery	188
Division 2	Fishery symbol and area	
310B	Fishery symbol	188
310C	Fishery area	188
Division 3	General conditions	
310D	What fish may be taken	189
310E	Who may take eels	189
310F	Obtaining nominee approval	189
310G	Permitted ways of taking eels	189
310H	Processing or selling eels taken under licence	190
3101	Licence is not transferable	190
Division 4	Requirements for eel traps and round eel traps	
310J	Application of div 4	190
310K	Trap entrance and trap pocket entrance	190
310L	Trap mesh size	191
310M	Trap frame	191
310N	Dimensions	191

3100	Trap pocket	191
310P	Trap float	192
Division 5	Requirements for using eel traps and round eel traps	
310Q	Restriction on trapping times	192
310R	Number of traps that can be used	193
310S	Checking traps	193
Part 4	Shell fishery ('F')	
311	What is the shell fishery	193
312	Fishery symbol	194
313	Fishery area	194
314	What fish may be taken	194
315	Who may take molluscs	194
316	Permitted ways of taking molluscs	194
317	Use of primary boats	194
318	Use of shell dredges	195
Part 5	Shell grit fishery ('G')	
320	What is the shell grit fishery	195
321	Fishery symbol	195
322	Fishery area	195
323	What fish may be taken	195
324	Who may take shell grit	195
325	Where shell grit may be taken	196
326	Permitted way of taking shell grit	196
Part 6	Star sand fishery ('H')	
328	What is the star sand fishery	196
329	Fishery symbol	196
330	Fishery area	196
331	What fish may be taken	197
332	Who may take star sand	197
333	Where star sand may be taken	197
334	Permitted ways of taking star sand	197
Part 7	Trochus fishery (east coast) ('J1')	
336	What is the trochus fishery	197
337	Fishery symbol	198
338	Fishery area	198
339	What fish may be taken	198

340	Nominees for taking trochus	198
341	Who may take trochus	198
342	Permitted ways of taking trochus	198
343	General conditions of taking trochus	199
344	Quantity of trochus that may be taken	199
Part 8	Juvenile eel fishery ('JE')	
346	What is the juvenile eel fishery	199
347	Fishery symbol	199
348	Fishery area	200
349	What fish may be taken	200
350	Who may take juvenile eels	200
351	Where juvenile eels may be taken	200
352	Permitted ways of taking juvenile eels	200
353	General conditions for taking juvenile eels	200
Part 9	Oyster fishery ('O')	
355	What is the oyster fishery	201
356	Fishery symbol	201
357	Fishery area	201
358	What fish may be taken	201
359	Who may take oysters	201
360	Where oysters may be taken	202
361	Permitted ways of taking oysters	202
362	General conditions for taking oysters	202
Part 10	Pearl fishery ('P')	
364	What is the pearl fishery	202
365	Fishery symbol	202
366	Fishery area	203
367	What fish may be taken	203
368	Permitted ways of taking live pearl oysters	203
369	Selling live pearl oysters	203
Part 11	Beachworm fishery ('W1')	
370	What is the beachworm fishery	203
371	Fishery symbol	204
372	Fishery area	204
373	What fish may be taken	204
373A	Nominees for taking or selling beachworms	204

374	Who may take beachworms	204
375	Where beachworms may be taken	204
376	Permitted ways of taking beachworms	205
Part 12	Bloodworm fishery ('W2')	
378	What is the bloodworm fishery	205
379	Fishery symbol	205
380	Fishery area	205
381	What fish may be taken	205
381A	Nominees for taking or selling bloodworms	205
382	Who may take bloodworms	206
383	Permitted ways of taking bloodworms	206
Part 13	Marine yabby fishery ('Y')	
385	What is the marine yabby fishery	206
386	Fishery symbol	207
387	Fishery area	207
388	What fish may be taken	207
388A	Nominees for taking or selling marine yabbies	207
389	Who may take marine yabbies	207
390	Where marine yabbies may be taken	207
391	Permitted ways of taking marine yabbies	208
Chapter 8	Commercial line fisheries	
Part 1	Line fishery (other than Great Barrier Reef region) ('L1')	
393	What is the line fishery (other than Great Barrier Reef region)	208
394	Fishery symbol	208
395	Fishery area	208
396	What fish may be taken	209
397	Permitted ways of taking fin fish	209
398	Use of primary boats	209
399	Use of tender boats	209
400	Permitted distance for an assistant fisher to be under direction	209
Part 2	Line fishery (reef) ('L2', 'L3')	
401	What is the line fishery (reef)	210
402	Fishery symbols	210
403	Fishery area	210
404	What fish may be taken	211
405	Permitted ways of taking fin fish	211

$\sim$		
CiO	nte	nts

406	Use of primary boats	211
407	Use of tender boats	211
408	Permitted distance for an assistant fisher to be under direction	211
Part 3	Line fishery (Gulf of Carpentaria—spanish mackerel and other fin fish) ('L4')	
409	What is the line fishery (Gulf of Carpentaria—spanish mackerel and other fin fish)	212
410	Fishery symbol	212
411	Fishery area	212
412	What fish may be taken	212
413	Permitted ways of taking fin fish	213
414	Use of primary boats	213
415	Use of tender boats	213
416	Permitted distance for an assistant fisher to be under direction	213
Part 4	Line fishery (south Queensland) ('L6', 'L7')	
417	What is the line fishery (south Queensland)	214
418	Fishery symbols	214
419	Fishery area	214
420	What fish may be taken	214
421	Permitted ways of taking fin fish	214
422	Use of primary boats	215
423	Use of tender boats	215
424	Permitted distance for an assistant fisher to be under direction	215
Part 5	Line fishery (multiple hook—east coast) ('L8')	
425	What is the line fishery (multiple hook—east coast)	215
426	Fishery symbol	216
427	Fishery area	216
428	What fish may be taken	216
429	Permitted ways of taking fin fish	216
430	Use of drop lines	216
431	Use of bottom set lines	217
432	Use of primary boats	217
433	Use of tender boats	217
434	Permitted distance for an assistant fisher to be under direction.	217

Chapter 9	Commercial net fisheries	
Part 1	General netting and ocean beach fisheries ('K1' to 'K8')	
Division 1	Net fishery (general netting and ocean beach—area 1) ('K1')	
435	What is the net fishery (general netting and ocean beach—area 1)	218
436	Fishery symbol	218
437	Fishery area	218
Division 2	Net fishery (general netting and ocean beach—area 2) ('K2')	
438	What is the net fishery (general netting and ocean beach—area 2)	219
439	Fishery symbol	219
440	Fishery area	219
Division 3	Net fishery (general netting and ocean beach—area 3) ('K3')	
441	What is the net fishery (general netting and ocean beach—area 3)	220
442	Fishery symbol	220
443	Fishery area	220
Division 4	Net fishery (general netting and ocean beach—area 4) ('K4')	
444	What is the net fishery (general netting and ocean beach—area 4)	220
445	Fishery symbol	221
446	Fishery area	221
Division 5	Net fishery (general netting and ocean beach—area 5) ('K5')	
447	What is the net fishery (general netting and ocean beach—area 5)	221
448	Fishery symbol	221
449	Fishery area	222
Division 6	Net fishery (general netting and ocean beach—area 6) ('K6')	
450	What is the net fishery (general netting and ocean beach—area 6)	222
451	Fishery symbol	222
452	Fishery area	222
Division 7	Net fishery (general netting and ocean beach—area 7) ('K7')	
453	What is the net fishery (general netting and ocean beach—area 7)	223
454	Fishery symbol	223
455	Fishery area	223

Division 8	Net fishery (general netting and ocean beach—area 8) ('K8')	
456	What is the net fishery (general netting and ocean beach—area 8)	223
457	Fishery symbol	224
458	Fishery area	224
Division 9	Authorisations and conditions of licences for ocean beach fisheries	
459	Application of div 9	224
460	What fish may be taken	224
461	Who may take fish	225
462	Permitted ways of taking fish	225
463	Fishery period	225
464	Use of seine nets in original fishery area	225
465	Use of primary boats	226
466	Use of tender boats	226
467	Permitted distance for an assistant fisher to be under direction	226
Part 2	Net fishery (east coast no. 1) ('K1'-'K8', 'N1', 'N2', 'N4', 'N10')	
Division 1	Definition	
468	What is the net fishery (east coast no. 1)	226
Division 2	Fishery symbols and area	
469	Fishery symbols	227
470	Fishery area	227
Division 3	Taking fish	
471	What fish may be taken	227
472	Permitted ways of taking fish	227
Division 4	Use of mesh or seine nets in particular areas within the fishery area	
473	Use of seine nets to take prawns in Lake Weyba	228
474	Use of mesh nets in Lakes Cootharaba, Cooroibah and Weyba .	229
475	Use of seine nets to take prawns north of the Mary River	229
476	Use of general purpose mesh nets south of Baffle Creek	229
477	Use of general purpose mesh nets north of Baffle Creek	230
479	Use of nets that are neither fixed nor hauled in offshore waters of Keppel Bay	230
480	Use of nets that are neither fixed nor hauled in offshore waters—generally	230
481	Use of general purpose mesh nets in nearshore waters	231

400		004
482	Use of general purpose mesh nets in rivers and creeks	231
Division 5	Use of set mesh nets in particular areas within the fishery area	
483	Use of set mesh nets in offshore waters south of Baffle Creek	232
484	Use of set mesh nets in offshore waters of Keppel Bay	232
485	Use of set mesh nets in offshore waters north of Baffle Creek	233
Division 6	Use of set pocket nets in particular areas within the fishery area	
487	Use of set pocket nets in rivers	233
Division 7	Other conditions	
489	Use of primary boats	235
490	Use of tender boats	235
491	Permitted distance for an assistant fisher to be under direction	235
492	Marking nets	235
Part 3	Net fishery (east coast no. 2) ('N2')	
493	What is the net fishery (east coast no. 2)	236
494	Fishery symbol	237
495	Fishery area	237
496	What fish may be taken	237
497	Permitted ways of taking fish	237
497A	Use of set mesh nets in nearshore waters between Burnett River and Baffle Creek	238
498	Use of set mesh nets in nearshore waters between Baffle Creek and Cape Flattery	238
499	Use of set mesh nets in rivers and creeks between Kauri Creek and Cape Flattery	239
502	Use of set mesh nets in rivers and creeks north of Cape Flattery	239
503	Use of set mesh nets in nearshore waters north of Cape Flattery	240
504	Use of primary boats	240
505	Use of tender boats	241
506	Permitted distance for an assistant fisher to be under direction	241
507	Marking nets	241
Part 4	Net fishery (east coast no. 3) ('N4')	
Division 1	Definition	
508	What is the net fishery (east coast no. 3)	242

Division 2	Fishery symbol and area	
509	Fishery symbol	242
510	Fishery area	243
Division 3	Taking fish	
511	What fish may be taken	243
512	Permitted ways of taking fish	243
Division 4	Use of mesh nets	
513	Use of nets that are neither fixed nor hauled in Keppel Bay	244
514	Use of nets that are neither fixed nor hauled	244
515	Use of set mesh nets in Keppel Bay	244
516	Use of set mesh nets in offshore waters	245
Division 5	Other conditions	
517	Use of primary boats	245
518	Use of tender boats	245
519	Permitted distance for an assistant fisher to be under direction	245
520	Marking nets	246
521	VMS equipment requirements	246
Part 4A	Net fishery (east coast no. 4) ('N10')	
522	What is the net fishery (east coast no. 4)	247
523	Fishery symbol	247
524	Fishery area	247
525	What fish may be taken	249
525A	Permitted ways of taking fish	249
525B	Use of tunnel nets	249
525C	Use of primary boats	250
525D	Use of tender boats	250
525E	Permitted distance for an assistant fisher to be under direction	250
525F	Marking nets	250
Part 5	Net fishery (no. 11) ('N11')	
526	What is the net fishery (no. 11)	250
527	Fishery symbol	251
528	Fishery area	251
529	What fish may be taken	251
530	Permitted ways of taking fish	251
531	Use of primary boats	251
532	Use of cast nets	252

533	Use of mesh nets in particular offshore and nearshore waters	252
533A	Use of mesh nets in other offshore and nearshore waters	252
533B	Use of mesh nets in rivers and creeks	253
534	Use of tender boats	253
535	Permitted distance for an assistant fisher to be under direction	253
535A	Marking nets	253
Chapter 10	Licences for spanish mackerel	
Part 1	Spanish mackerel commercial fishery ('SM')	
Division 1	Preliminary	
546	Definitions for pt 1	254
547	What is the spanish mackerel commercial fishery	255
Division 2	Fishery symbol and area	
548	Fishery symbol	255
549	Fishery area	255
Division 3	Authorisations and conditions	
Subdivision 1	General provisions	
550	What fish may be taken	256
551	Permitted ways of taking spanish mackerel	256
552	Use of primary boat	256
553	Use of tender boats	257
554	Permitted distance for an assistant fisher to be under direction.	257
Subdivision 2	SM (Flat Rock) fishery licence	
555	Restriction on transfer of SM (Flat Rock) fishery licences	257
Part 2	Provisions about SM units	
Division 1	General provisions	
556	Nature of an SM unit	258
556A	Restriction on issue of SM units	258
Division 2	Entitlement	
557	Entitlement under SM unit	258
557A	Adjusted weight equivalent for SM units	259
Division 3	Use of SM unit entitlement	
558	When SM unit entitlement is used for an SM year	260
559	No carrying forward of unused entitlement	261
Division 4	SM unit certificates	
560	Content of SM unit certificates	261
561	Evidentiary provision for SM unit certificate	261

Division 5	Evidentiary aids for use of entitlement	
562	Unloaded fish notice is evidence of use of entitlement	262
563	Particular notice is evidence of unused entitlement	262
Part 3	Conditions for SM units	
Division 1	Purpose	
564	Purpose of pt 3	263
Division 2	Interpretation	
565	Definitions for pt 3	263
566	Notices to chief executive	265
Division 3	Requirements for taking or possessing spanish mackerel	
567	Spanish mackerel to be taken or possessed only with unused SM unit entitlements	266
Division 4	Requirements for giving prior notice of spanish mackerel	
568	Requirement to give prior notice	266
569	Particulars to be stated in prior notice	267
570	Requirement to give replacement prior notice if unloading particular changes	268
571	Amendment or withdrawal of prior notice	268
Division 5	Requirements after prior notice of spanish mackerel	
572	General requirements after prior notice given	270
573	Requirement to give retained fish notice	271
574	Requirement to obtain approval to leave unloading area	272
575	Additional requirements if prior notice stated spanish mackerel will be unloaded	272
576	Requirement to give transhipment notice	273
Division 6	Requirements for unloading spanish mackerel	
577	General requirement for unloading spanish mackerel	275
578	Requirement to give unnotifiable landing notice	277
579	Additional requirements for unloading spanish mackerel if prior notice given	279
580	Requirements for weighing unloaded spanish mackerel	280
581	Requirement to give unloaded fish notice	280
Part 4	Transfer of SM units	
Division 1	When SM units may or may not be transferred	
582	Purpose of div 1	282
583	Only whole SM units may be transferred	282
584	Eligibility of transferee	282

Division 2	Other provisions about SM unit transfers	
585	SM unit certificate changes required	282
586	Entitlement of transferee	283
587	Issue of fisher PIN for particular transferees	283
Part 5	Change of PINs	
588	Change of unit PIN	284
589	Change of fisher PIN	284
Part 6	Prescribed criteria for suspending and cancelling SM units	
590	Criteria for suspending SM units	284
591	Criteria for cancelling SM units	285
Chapter 11	Other commercial fisheries	
Part 1	Commercial crab fishery ('C1')	
592	What is the commercial crab fishery	286
593	Fishery symbol	286
594	Fishery area	286
595	What fish may be taken	286
596	Permitted ways of taking crabs	287
596A	Use of particular crab apparatus	287
596B	Possession of crab apparatus	287
597	Use of primary boats	287
598	Use of tender boats	287
599	Permitted distance for an assistant fisher to be under direction	288
600	Marking of fishing apparatus	288
Part 1A	Commercial spanner crab fishery (managed area A) ('C2')	
Division 1	Definition	
600A	What is the commercial spanner crab fishery (managed area A)	289
Division 2	Fishery symbol and area	
600B	Fishery symbol	289
600C	Fishery area	290
Division 3	Taking spanner crab under the licence	
600D	What fish may be taken	290
600E	Taking spanner crabs in more than 1 spanner crab fishery	290
600F	Permitted apparatus—dillies	290
Division 4	General requirements for dillies	
600G	Frame area	291
600H	Net	291

6001	Marking of dillies	291
Division 5	Annual quota	
600J	Annual quota for fishery	292
Division 6	Other conditions	
600K	Use of primary boats	292
600L	Use of tender boats	292
600M	Permitted distance for an assistant fisher to be under direction	292
Division 7	Provisions about ITQ units	
Subdivision 1	General provisions	
600N	Nature of an ITQ unit	293
600NA	Restriction on issue of ITQ units	293
Subdivision 2	Entitlement	
600O	Entitlement under ITQ unit	293
600P	When ITQ unit entitlement is used for an ITQ year	294
600Q	No carrying forward of unused entitlement	294
600R	Particular notice is evidence of unused entitlement	294
Subdivision 3	ITQ unit certificates	
600S	Content of ITQ unit certificates	295
600T	Evidentiary provision for ITQ unit certificate	295
Subdivision 4	Transfer of ITQ units	
600U	Only whole ITQ units may be transferred	296
600V	ITQ unit certificate changes required	296
600W	Entitlement of transferee	296
Part 1B	Commercial spanner crab fishery (managed area B) ('C3')	
Division 1	Definition	
600X	What is the commercial spanner crab fishery (managed area B)	297
Division 2	Fishery symbol and area	
600Y	Fishery symbol	297
600Z	Fishery area	297
Division 3	Taking spanner crab under the licence	
600ZA	What fish may be taken	298
600ZB	Taking spanner crabs in more than 1 spanner crab fishery	298
600ZC	Permitted apparatus—dillies	298
Division 4	Daily quota	
600ZD	Daily quota under licence	299

Other conditions	
Where spanner crabs may be brought ashore	299
Use of primary boats	299
Use of tender boats	300
Permitted distance for an assistant fisher to be under direction	300
Commercial crayfish and rocklobster fishery ('R')	
What is the commercial crayfish and rocklobster fishery	300
Fishery symbol	300
Fishery area	300
What fish may be taken	301
Permitted ways of taking crayfish and rocklobster	301
Annual quota	301
Use of primary boats	301
Use of tender boats	302
Permitted distance for an assistant fisher to be under direction	302
Commercial shark and ray fishery ('S')	
What is the commercial shark and ray fishery	302
Fishery symbol	302
What fish may be taken	303
Relevant authorisations and conditions for taking fish	303
Commercial trawl fishery (fin fish) ('T4')	
What is the commercial trawl fishery (fin fish)	303
Fishery symbol	304
Fishery area	304
What fish may be taken	304
Permitted ways of taking whiting	304
Fishery period	305
Protection of fish habitats and fisheries resources	
Declared fish habitat areas	
Declaration of fish habitat areas	
Areas declared to be fish habitat areas	305
Areas included in declared fish habitat area	306
Areas excluded from declared fish habitat area	306
Particular cables and air space excluded from declared fish habitat area	307
Interpretation of fish habitat area plans	307
	Where spanner crabs may be brought ashore. Use of primary boats Use of tender boats Permitted distance for an assistant fisher to be under direction. Commercial crayfish and rocklobster fishery ('R') What is the commercial crayfish and rocklobster fishery Fishery symbol. Fishery area. What fish may be taken Permitted ways of taking crayfish and rocklobster. Annual quota Use of primary boats Use of tender boats Permitted distance for an assistant fisher to be under direction. Commercial shark and ray fishery ('S') What is the commercial shark and ray fishery Fishery symbol. What fish may be taken Relevant authorisations and conditions for taking fish Commercial trawl fishery (fin fish) ('T4') What is the commercial trawl fishery (fin fish) Fishery symbol Fishery area What fish may be taken Permitted ways of taking whiting Fishery period Protection of fish habitats and fisheries resources Declared fish habitat areas Areas declared to be fish habitat area Areas excluded from declared fish habitat area Particular cables and air space excluded from declared fish habitat area

Division 2	Prohibited activities in or affecting declared fish habitat areas	
620	Person not to take bait using digging implement	308
621	Person not to remove weeds etc	308
Part 2	Diseased fisheries resources	
622	Declared diseases	309
Part 3	Noxious fisheries resources	
623	Fisheries resources prescribed as noxious fisheries resources	310
Part 4	Nonindigenous fisheries resources	
624	Prescribed nonindigenous fisheries resources prohibitions and to which duties apply—Act, ss 90 and 92	310
Chapter 13	Fisheries offences and related matters	
Part 1	Serious fisheries offences	
625	Fisheries offences prescribed as serious fisheries offences—Act, schedule	311
Part 2	Prescribed acts that must be done only by authority holders	
626	Purpose of pt 2	312
627	Using boats	313
628	Conducting charter fishing trips in off shore waters	313
629	Taking fish for trade or commerce	313
630	Carrying fish taken for trade or commerce	314
632	Selling Queensland fisheries resources before second point of sale	314
634	Releasing aquaculture fisheries resources	315
635	Placement of fisheries resources cultivated other than for sale	316
636	Carrying out particular development in declared fish habitat area	316
637	Collecting dead marine wood from unallocated State land	316
638	Nonindigenous fisheries resources	317
639	Noxious fisheries resources	317
640	Entering, or taking particular oysters from, particular areas	318
640A	Taking freshwater fish from prescribed stocked impoundment using fishing or set line	318
Part 3	Miscellaneous offences	
641	Obstructing persons fishing under an authority	319
642	Particulars to be legible, visible and in English	319
Part 4	Other matters	
642A	Prescribed fishing apparatus—Act, s 14	320

642B	Prescribed waters—Act, s 14	320
Chapter 14	Reporting	
Part 1	Preliminary	
643	Simplified outline of ch 14	321
Part 2	Requirements for persons acting under particular authorities	
Division 1	Definitions	
644	Definitions for pt 2	321
Division 2	Person other than relevant authority holder using authorised boat under relevant authority	
645	Application of div 2	322
646	Information requirement for authority holder	323
647	Information requirements for person in control of authorised boat	323
648	Additional requirements for person in control of authorised boat.	323
Division 3	Person other than relevant authority holder fishing under authority	
649	Application of div 3	324
650	Information requirement for relevant authority holder	324
651	Information requirements for relevant person	324
652	Additional requirements for relevant person	324
Part 3	Wholesale selling	
Division 1	Preliminary	
653	Application of pt 3	325
654	Meaning of relevant quantity particulars	325
Division 2	General requirements	
655	Information requirements for wholesale sale of fisheries resources	326
656	Additional requirements for wholesale seller of fisheries resources	327
657	Additional requirements for wholesale buyer of fisheries resources	328
Part 4	Abalone	
658	Information requirements for processing abalone	328
Part 5	Spanish mackerel	
Division 1	Importation	
659	Definition for div 1	329

660	Information requirements—spanish mackerel bought outside the State	32
661	Information requirements—spanish mackerel taken outside 'SM' fishery area	33
Division 2	Commercial carriage	
662	Application of div 2	330
663	Information requirements for commercial carriage of spanish mackerel	33
664	Additional requirements for commercial carriage of spanish mackerel	33
Division 3	Commercial storage	
665	Application of div 3	33
666	Information requirement for storage of spanish mackerel	33
667	Additional requirement for storage of spanish mackerel	332
Part 6	Automated interactive voice response system	
Division 1	Preliminary	
668	Purpose of pt 6	332
Division 2	The AIVR system	
669	Chief executive must establish and operate AIVR system	332
670	Requirements for AIVR system	333
671	Record kept by AIVR system is evidence of particular information	333
672	Transaction number given by AIVR system is evidence of transaction	333
Division 3	Using the AIVR system	
673	Requirement to keep record of transaction number	334
674	Procedure if AIVR system not working properly	334
Part 7	VMS equipment requirements	
Division 1	Preliminary	
675	Purpose and application of pt 7	335
676	Definitions for pt 7	335
Division 2	Requirements about installation, maintenance and use	
677	Installation of VMS equipment	336
678	Nominating an alternative way of communication	336
679	Using and maintaining VMS equipment	337
680	Modifying or replacing VMS equipment	338
Division 3	Requirements if VMS equipment malfunctions	
681	Application of div 3	338

682	Requirement to give notice of malfunction	339
683	Manual reporting requirement	339
683A	Further obligations for VMS malfunction	339
Division 4	Limited exemption from maintenance and use requirements	
684	Application of div 4	341
685	VMS Exemption notice	341
686	Withdrawal notice	342
Part 8	Guidelines for giving information or notices	
687	Chief executive may make guidelines	343
688	Effect of guidelines	343
689	Notification	343
690	Inspection	344
691	Admissibility of guidelines in proceedings	344
Chapter 15	Other matters relating to fisheries management	
Part 1	Enforcement	
Division 1	Inspectors	
692	Persons who may be appointed inspectors	344
Division 2	Matters prescribed for seizure of fisheries resources	
693	Declared fisheries resources for seizure in a heap—Act, s 154	345
694	Threshold percentage for declared fisheries resources—Act, s 154	345
695	Forfeiture offences—Act, s 154	345
Division 3	Evidentiary matters	
696	Prescribed matters and equipment for certificates—Act, s 184	346
Part 2	Chief executive's functions and powers	
Division 1	Agreements or arrangements about fisheries resources	
697	Prescribed entity for entering into agreements or arrangements—Act, s 20A	347
Division 2	Delegation of functions of chief executive	
698	Delegation of functions or powers to a prescribed entity	347
699	Prescribed entity for delegating power under s 20A(1)(h) of the Act—Act, s 21	347
700	Prescribed entities for delegating power to issue stocked impoundment permits—Act, s 21	348
Part 3	Codes for IDAS	
701	Purpose of pt 3	349
702	Codes for building work in declared fish habitat area	349

703	Code for material change of use of premises for aquaculture	350
704	Codes for operational work for constructing or raising a waterway barrier works.	350
705	Codes for operational work completely or partly within a declared fish habitat area	350
706	Codes for operational work that is the removal, destruction or damage of marine plants	351
707	Codes available for inspection	352
Part 4	Fees and allowances	
Division 1	Development fees	
708	Fees relating to development under Planning Act	353
709	What is the relevant assessment fee	353
710	Applicable fee if application relates to more than 1 development.	354
Division 2	Other fees	
711	Other fees payable under the Act	354
712	Chief executive may waive or refund a fee	356
Chapter 16	Repeal and transitional provisions	
Part 1	Repeal provision	
714	Repeal	356
Part 2	Transitional provisions	
Division 1	Transitional provisions for original regulation	
Subdivision 1	Definitions	
715	Definitions for div 1	357
Subdivision 2	General transitional provisions	
716	References to repealed regulation	357
717	References to former scientific names for species of fish	357
Subdivision 3	Authorities	
718	Authorities continue	358
719	Nominees under particular authorities continue	358
720	Licences for boats longer than permitted length	359
Subdivision 4	Particular fees	
721	Fees payable for fishery symbols and authorities for 2007–2008 financial year	359
Subdivision 5	SM units	
722	Saving of operation of pt 13, div 3 of repealed regulation	360
723	SM units continue	360
724	SM unit certificates continue	361

725	Fisher PINs for SM units continue	361
726	Unit PINs for SM units continue	362
727	Declaration of SM unit entitlement for 2009–2010 SM year	362
Division 2	Transitional provisions for the Fisheries Amendment Regulation (No. 5) 2008	
Subdivision 1	Movement of fishery symbols from affected licences	
728	Definitions for sdiv 1	363
729	Temporary restriction on moving 'N1' fishery symbol from affected licence.	364
730	Temporary restriction on moving relevant fishery symbol from affected licence	364
731	Combined movement of 'N1' with relevant fishery symbol not prevented	364
732	Undecided relevant movement application	365
733	Removal of 'N1' fishery symbol from affected licence	365
Subdivision 2	Fees for fishery symbols 'N5' and 'N7'	
734	Fees continue to be payable for 'N5' and 'N7' fishery symbols for 2008–2009 financial year	365
Division 3	Transitional provisions for Primary Industries and Fisheries Legislation Amendment Regulation (No. 1) 2009	
735	Applications for buyer licence	366
736	Buyer licence fees for accreditation holders under seafood food safety scheme	366
Division 4	Transitional provisions for Fisheries and Other Legislation Amendment and Repeal Regulation (No. 1) 2010	
Subdivision 1	Preliminary	
737	Definitions for div 4	367
Subdivision 2	Stocked impoundment permits	
738	Stocked impoundment permits continue	368
739	Undecided applications for stocked impoundment permits	368
740	References to repealed provision in particular documents	368
Subdivision 3	Licences for eel fishery	
741	Licences continue	369
742	Approved nominees under eel licences continue	369
743	Undecided applications for approval of nominee	369
744	Refused applications for approval of nominee	369
Subdivision 4	Licences for commercial spanner crab fisheries	
745	Licences continue	370

#### Contents

Subdivision 5	ITQ units	
746	ITQ units continue	370
747	ITQ unit certificates continue	371
Schedule 1	Regulated waters	372
Schedule 2	Regulated fish declarations	429
Schedule 3	Declared fish habitat areas	469
Schedule 4	Declared diseases	484
Schedule 5	Glossary of scientific names for particular coral reef fin fish species	487
Schedule 6	Glossary of scientific names for particular fish other than regulated coral reef fin fish	494
Schedule 7	Prescribed reference documents for scientific names for fish	512
Schedule 8	Fees relating to development under Planning Act	513
Schedule 9	Other fees	516
Schedule 10	Defined port areas	523
Schedule 10A	Prescribed stocked impoundments	527
Schedule 10B	River basins where nonindigenous fisheries resources can not be released	529
Schedule 10C	River basins where aquaculture fisheries resources can be released	531
Schedule 10D	River basins where particular fish can be used as live bait .	547
Schedule 11	Dictionary	550
Part 1	Extended definitions	
1	References to a commercial fishery identified by a fishery	
	symbol	550
2	References to drainage divisions	550
2A	Meaning of fishing line	550
3	Meaning of length of a boat	550
4	Meaning of length of a net other than an otter trawl net	551
4A	Meaning of nearshore waters	551
5	References to measurements of size of fish	551
6	Meaning of mesh size of a net	552
6A	Meaning of offshore waters	552
6B	Meaning of prescribed stocked impoundment	552
7	References to primary boat and tender boat and related references	553
8	Meaning of recreational fisher and recreational fishing	554

$\overline{}$		
ι.ν	nte	ntc

9	References to river basins by name or reference number	555
-	·	
9A	When is a mesh net a set mesh net	555
9B	References to a stock of fish by location	555
10	Meaning of under direction for an assistant fisher	556
11	Meaning of whole weight of spanish mackerel	557
Part 2	Other definitions	
Endnotes		
1	Index to endnotes	579
2	Date to which amendments incorporated	579
3	Key	580
4	Table of reprints	580
5	Tables in earlier reprints	580
6	List of legislation	580
7	List of annotations	584

# **Fisheries Regulation 2008**

[as amended by all amendments that commenced on or before 1 July 2011]

# Chapter 1 Preliminary

# Part 1 Introduction

#### 1 Short title

This regulation may be cited as the Fisheries Regulation 2008.

#### 2 Commencement

This regulation commences on 1 April 2008.

# Part 2 Interpretation

# Division 1 Relationship with management plans

### 3 Regulation to be read with particular management plans

This regulation must be read together with—

(a) for taking, possessing or using regulated coral reef fin fish—the Coral Reef Plan; or

- (b) for taking particular fish in, or possessing or using particular fish taken in, the east coast trawl fishery area—the East Coast Trawl Plan; or
- (c) for taking, possessing or using gulf fin fish—the Gulf Plan.

Note—

Defined words and other provisions aiding interpretation in this regulation are adopted by each management plan, subject to a contrary intention appearing in a management plan.

#### Division 2 Definitions

## 4 Dictionary

The dictionary in schedule 11 defines particular words used in this regulation.

### Division 3 Scientific names for fish

#### 5 Definition for div 3

In this division—

species includes another taxonomic grouping.

# 6 Scientific names for species of fish

- (1) The scientific name for a species of fish mentioned in schedule 5, column 1 is the scientific name stated opposite the species of fish in schedule 5, column 2.
- (2) The scientific name for a species of fish mentioned in schedule 6, column 1 is the scientific name stated opposite the species of fish in schedule 6, column 2.
- (3) Without limiting subsection (1) or (2), the scientific name for a species of fish mentioned in this regulation or a management

plan follows the scientific name for the species of the fish stated in a document mentioned in schedule 7 (a *prescribed reference document*).

# 7 Alternative scientific names in prescribed reference documents

- (1) Subsection (2) applies if, for a species of fish mentioned in this regulation or a management plan, there are alternative scientific names mentioned in more than 1 prescribed reference document under schedule 7.
- (2) The scientific name for the species follows the scientific name mentioned in the prescribed reference document with the lowest item number under schedule 7.
- (3) This section does not limit section 6.
- (4) In this section—

alternative, to a scientific name, includes a variation of the name.

# 8 Inconsistency between prescribed reference and scheduled names

- (1) This section applies if—
  - (a) in a document, other than a prescribed reference document, a species of fish is referred to by the scientific name for the species stated in a prescribed reference document (the *prescribed reference name*); and
  - (b) the prescribed reference name is not consistent with the scientific name for the species stated in schedule 5 or 6 (the *scheduled name*).
- (2) The reference to the prescribed reference name may, if the context permits, be taken to be a reference to the scheduled name.

# Division 4 Matters relating to fisheries declarations

#### 9 References to regulated waters by name or description

A reference to particular regulated waters by name or description is a reference to the regulated waters with that name or description under schedule 1.

# 10 Regulated period for prohibited or restricted activities in regulated waters

- (1) This section applies if a regulated waters declaration states a particular period (a *regulated period*) in which an activity is prohibited or restricted in particular regulated waters.
- (2) The activity is prohibited or restricted in the waters under the declaration only in the regulated period.

# 11 Activity prohibited or restricted at all times if no regulated period stated

- (1) This section applies if—
  - (a) an activity is prohibited or restricted in particular regulated waters under a regulated waters declaration; and
  - (b) neither this regulation nor a management plan provides for a particular regulated period in which the activity is prohibited or restricted in the waters.
- (2) To remove any doubt, it is declared that the activity is prohibited or restricted in the waters at all times.

### 12 References to taking a particular quantity of fish

For a fisheries declaration, a person takes a particular quantity of fish only if, at any given time, the person possesses that quantity of fish that the person has taken.

# Division 5 Matters relating to authorities and commercial fisheries

#### 13 References to an authority includes its conditions

A reference to an authority includes a reference to its conditions.

#### 14 References to activities carried out under an authority

A person carries out an activity under an authority only if—

- (a) the authority, or a provision of this regulation or a management plan about that type of authority, authorises the person to carry out the activity; and
- (b) the person carries out the activity in accordance with that authorisation.

Note—

See also section 208 (Authorisations subject to regulation, management plans and authorities).

#### 15 Who is a commercial fisher

- (1) Generally, a commercial fisher is anyone who holds a commercial fisher licence.
- (2) However, in a fishery provision about a commercial fishery in chapters 8 to 10, a reference to a commercial fisher is a reference to a commercial fisher acting under the commercial fishing boat licence on which is written a fishery symbol for the fishery.

### 15A What is a commercial fishery

(1) Generally, a commercial fishery is a fishery provided for under chapters 7 to 11 or a management plan.

- (2) A reference to a commercial fishery includes a reference to the authorisations and conditions stated in a fishery provision about the fishery.
- (3) A reference to doing a thing in a commercial fishery includes a reference to doing the thing under the authorisations and conditions stated in a fishery provision about the fishery.

### 16 References to the licence in a fishery provision

In a fishery provision about a commercial fishery, a reference to the licence is a reference to a licence on which is written a fishery symbol for the fishery.

# Division 6 Working out boundaries of areas

#### 17 References to latitudes and longitudes

- (1) Subject to subsection (2), the latitudes and longitudes used to describe the boundary of an area are worked out using GDA 94
- (2) The latitudes and longitudes used to describe the boundary of an area shown on a fish habitat area plan mentioned in schedule 3 are worked out using AGD 84.
- (3) In this section—

AGD 84 means the Australian Geodetic Datum 1984, commonly called 'AGD 84', defined in the technical report by Allman, JS and Veenstra, C titled 'Geodetic Model of Australia 1982', Technical Report 33, published in 1984 by the Commonwealth Department of Resources and Energy, Division of National Mapping.

Editor's note—

The report may be inspected, during office hours on business days, at the southern regional office of the department in which the *Survey and Mapping Infrastructure Act 2003* is administered. On the notification day that office was at the Landcentre, corner of Vulture and Main Streets, Woolloongabba.

*GDA 94* means the Geocentric Datum of Australia 1994, commonly called 'GDA 94', notified in the Commonwealth Government Gazette No. GN 35 on 6 September 1995, at page 3369.

#### 18 References to boundaries, lines, shores and other points

Unless otherwise provided, the following apply—

- (a) a boundary or line along a shore follows high water mark;
- (b) a boundary or line along a shore intersected by a waterway crosses the waterway by the shortest line between its banks;
- (c) other boundaries and lines run from point to point in a straight line;
- (d) a reference to a shore is a reference to the shore at high water mark;
- (e) a reference to a point or to the tip of an island or other geographical feature, is a reference to the point or tip on the shore at high water mark.

# 19 References to waterways

Unless otherwise provided, a reference to a waterway is a reference to all of the following—

- (a) the waterway upstream of the shortest line between its banks at their junction, at low water, with the body of water into which the waterway finally flows;
- (b) the foreshores of the waterway.

# 20 References to banks of waterways

Unless otherwise provided, a reference to a bank of a waterway is a reference to the bank at its junction, at high water, with the body of water into which it finally flows.

# Division 7 Other general provisions aiding interpretation

#### 21 References to aids to navigation

A reference to a beacon, buoy, lead, light or marine mark is a reference to an aid to navigation under the *Transport Operations (Marine Safety) Act 1994*, section 104.

#### 22 References to distances between nets

A reference to a distance between nets is a reference to—

- (a) for nets in a waterway—the distance between the nets measured along the centre line of the waterway; and
- (b) for nets on a foreshore—the distance between the nets measured along the shore.

### 23 References to drops and number of meshes

- (1) A reference to a net's drop is a reference to the distance between the top and the bottom of the net when its meshes are taut.
- (2) A reference to a number of meshes in a net's drop is a reference to the number of rows of mesh between the top and bottom of the net.

### 24 References to periods of days or months

- (1) This section applies if a provision of this regulation or a management plan states a period that—
  - (a) starts on a day or in a month (the *first mentioned day or month*); and
  - (b) ends on a day or in a month (the **second mentioned day or month**).

(2) The period is taken to start at the beginning of the first mentioned day or month and end at the end of the second mentioned day or month.

#### Example—

A stated period from 1 November to 1 February starts immediately after midnight at the beginning of 1 November and ends immediately before midnight at the end of 1 February.

#### 25 References to times

- (1) This section applies if a provision states a period that starts at a time (the *first mentioned time*) and ends at another time (the *second mentioned time*).
- (2) The period is taken to start at the first mentioned time and end at the second mentioned time whether the second mentioned time is on the same, or a different, day, week, month or year.

#### Examples—

- A stated period from midday on 1 November to midday on 1 February is a period of 3 months starting at midday on 1 November and ending at midday on 1 February.
- A stated period from 4p.m. to 4a.m. is a period of 12 hours starting at 4p.m. on a particular day and ending at 4a.m. on the next day.
- A stated period from 3p.m. to 5a.m. from 1 July to 31 October consists of each period of time within the stated days starting at 3p.m. on a particular day and ending at 5a.m. on the next day. The first period of time starts at 3p.m. on 1 July and the last period of time ends at 5a.m. on 31 October.

# Chapter 2 Regulated waters declarations

# Part 1 Preliminary

#### 26 Operation of ch 2

(1) This chapter provides for particular regulated waters declarations under sections 37(5) and 42 of the Act.

Note-

The East Coast Trawl Plan also provides for particular regulated waters declarations.

- (2) Particular waters are—
  - (a) declared to be regulated waters under part 2; and
  - (b) regulated in the way stated under parts 3 to 12.
- (3) Part 13 provides generally for exceptions to regulated waters declarations under this chapter or a management plan.

# Part 2 Declaration of regulated waters

# 27 Particular waters declared as regulated waters

- (1) Each of the waters described in schedule 1, column 2—
  - (a) is declared to be regulated waters, subject to section 28; and
  - (b) has the name set out opposite it in column 1 of the schedule.
- (2) The waters described in schedule 1, part 1 are named by reference to particular fish, the taking or possession of which is regulated in the waters.

- (3) The waters described in schedule 1, part 2 are—
  - (a) named by reference to their location; and
  - (b) listed in approximate order of their location going from south to north.

#### Notes—

- 1 To help users of this regulation, indicative plans of particular regulated waters are available for inspection on the department's website.
- 2 The indicative plans are not applied, adopted or incorporated by this regulation or any management plan.

# 28 Particular regulated waters shown on fisheries regulated waters plans

(1) Subject to section 29, if a plan number for a fisheries regulated waters plan is stated in schedule 1, column 2, the waters shown on the plan as regulated waters are declared to be regulated waters.

#### Note—

Each fisheries regulated waters plan is identified by the prefix 'FRW' followed by the plan number. For example, 'FRW-303'.

(2) Fisheries regulated waters plans are held by the chief executive and copies of the plans may be inspected, free of charge, during office hours on business days at the department's head office.

#### Editor's note—

On the notification day, the department's head office was at 80 Ann Street, Brisbane and copies of the plans were available for inspection on the department's website.

# 29 Boundaries of regulated waters on fisheries regulated waters plans

(1) If a fisheries regulated waters plan shows that particular waters (*excluded waters*) are excluded from the regulated

- waters shown on the plan, the excluded waters are not regulated waters.
- (2) Subject to subsection (3), a line in relation to a boundary of regulated waters on a fisheries regulated waters plan shows what forms the boundary of the regulated waters.
- (3) If a regulated waters plan shows a boundary of regulated waters by reference to a geographical feature or fixed structure—
  - (a) the boundary of the regulated waters is decided by reference to the feature or structure; and
  - (b) to the extent the boundary is decided by reference to the feature or structure, a line in relation to the boundary shown on the plan is only indicative of the current position of the boundary.

#### Example—

Regulated waters are shown on a fisheries regulated waters plan by reference to a shore line. Rough weather alters the location of parts of the shore line. The boundary of the regulated waters is decided by reference to the shore line as altered, despite any inconsistency with the location of the shore line as shown on the plan.

(4) If a boundary shown on a fisheries regulated waters plan has a gap in it, the boundary continues in a straight line across the gap to the nearest point of the boundary on the other side of the gap.

# Part 3 Regulation of activities in regulated waters

# 30 Regulated persons

Each of parts 4 to 12 provide for the persons (each a *regulated person*) to whom particular regulated waters declarations under the relevant part apply.

#### 31 Activities prohibited or otherwise regulated

Particular provisions (each a *regulating provision*) under parts 4 to 12 provide for the activities that are prohibited or restricted in particular regulated waters under the regulating provision.

Note-

For each entry for regulated waters described in schedule 1, column 2, the regulating provisions under which activities in the regulated waters are prohibited or otherwise regulated, are stated opposite the entry in schedule 1, column 3.

# Part 4 Declarations about taking any fish

# Division 1 Regulated persons

# 32 Regulated persons for pt 4

Any person is a regulated person.

# Division 2 Taking any fish in regulated waters

# 33 Regulated waters for div 2

This division applies to the following regulated waters—

- Coombabah Lake and Coombabah Creek
- Swan Bay
- Wolf Rock (grey nurse shark protection area)
- Tinana Creek Barrage
- Mary River Barrage

- Burnett River Barrage
- Kolan River Barrage
- Fitzroy River Barrage
- Keppel Bay (fishing)
- Hook Island (fishing)
- Yanks Jetty at Orpheus Island
- Mission Bay
- Centenary Lakes, Cairns
- Barron River (fishing)
- Bizant River, Princess Charlotte Bay
- Torres Strait near Hammond Island
- South Mitchell River.

#### 34 Prohibited activities

A regulated person must not in the regulated waters—

- (a) take any fish; or
- (b) possess a fish taken in contravention of paragraph (a).

# Division 3 Taking any fish in particular shark protection areas

# Subdivision 1 Regulated waters

# 35 Regulated waters for div 3

This division applies to the following regulated waters—

• Flat Rock (grey nurse shark protection area)

- Cherub's Cave (grey nurse shark protection area)
- Henderson Rock (grey nurse shark protection area).

#### Subdivision 2 Prohibited activities

## 36 Taking fish generally prohibited

A regulated person must not in the regulated waters—

- (a) take any fish; or
- (b) possess a fish taken in contravention of paragraph (a).

# Subdivision 3 Exceptions for division 3

#### 37 Application of sdiv 3

This subdivision applies despite section 36.

# 38 Taking fish by hand or scoop net

A person may take a fish in the regulated waters if the person takes the fish—

- (a) under a licence on which is written the fishery symbol 'A1' or 'A2'; and
- (b) by hand or using a scoop net or seine net; and
- (c) from 6a.m. to 6p.m. on a particular day.

# 39 Taking spanner crab

- (1) A person may take a spanner crab in the regulated waters if the person takes the crab—
  - (a) under a licence on which is written the fishery symbol 'C2'; and

- (b) from 6a.m. to 6p.m. on a particular day.
- (2) A recreational fisher may take a spanner crab in the regulated waters if the fisher—
  - (a) does not use fishing apparatus, other than a prescribed dilly, for taking the crab; and
  - (b) uses no more than 4 prescribed dillies to take the crab.
- (3) In this section—

#### *prescribed dilly* means a dilly that has—

- (a) an area within its frame of no more than 1m<sup>2</sup>; and
- (b) a net drop below its frame of no more than 10cm; and
- (c) a net made up of square or rectangular meshes with a mesh size of at least 25mm; and
- (d) the following attached to it—
  - (i) a tag on which is written the full name and address of the owner of the dilly;
  - (ii) a light coloured float that is at least 15cm in all its dimensions and on which the owner's name is also written

# 40 Surface trolling in Flat Rock (grey nurse shark protection area—western zone)

A person may take a fish by surface trolling in the Flat Rock (grey nurse shark protection area—western zone) if the person takes the fish under an SM (Flat Rock) fishery licence on which is written the fishery symbol 'L1', 'L6', 'L7' or 'SM'.

# Part 5 Declarations about taking or possessing particular fish

# Division 1 Regulated persons

#### 41 Regulated persons for pt 5

Any person is a regulated person.

#### Division 2 Australian bass

#### 42 Prohibited activities and regulated period

- (1) A regulated person must not in the Australian bass regulated waters—
  - (a) take Australian bass in the regulated period; or
  - (b) possess Australian bass taken in contravention of paragraph (a).
- (2) For subsection (1)(a), the regulated period is from 1 June to 31 August.

## Division 3 Barramundi

## 43 Regulated waters for div 3

This division applies to the following regulated waters—

- waters other than the Gulf of Carpentaria waters
- Gulf of Carpentaria waters.

### 44 Prohibited activities and regulated periods

(1) A regulated person must not in the regulated waters—

- (a) take barramundi in a regulated period for the regulated waters; or
- (b) possess barramundi taken in contravention of paragraph (a).
- (2) For subsection (1)(a)—
  - (a) the regulated period for the waters other than the Gulf of Carpentaria waters is from midday on 1 November to midday on 1 February; and
  - (b) the regulated periods for the Gulf of Carpentaria waters are the following—
    - (i) from midday on 7 October 2008 to midday on 2 February 2009;
    - (ii) from midday on 25 September 2009 to midday on 22 January 2010;
    - (iii) from midday on 30 September 2010 to midday on 26 January 2011;
    - (iv) from midday on 4 October 2011 to midday on 30 January 2012;
    - (v) from midday on 7 October 2012 to midday on 3 February 2013;
    - (vi) from midday on 26 September 2013 to midday on 23 January 2014;
    - (vii) from midday on 1 October 2014 to midday on 27 January 2015;
    - (viii) from midday on 4 October 2015 to midday on 1 February 2016;
    - (ix) from midday on 8 October 2016 to midday on 4 February 2017;
    - (x) from midday on 28 September 2017 to midday on 24 January 2018.

#### 45 Exception for div 3

- (1) This section applies despite section 44.
- (2) A recreational fisher may—
  - (a) take no more than 1 barramundi in a prescribed barramundi waterway within the regulated waters; or
  - (b) possess a barramundi taken under paragraph (a).
- (3) However, subsection (2) applies only if the fisher does not possess the barramundi while taking fish in the regulated waters, other than a prescribed barramundi waterway.

# Division 3A Pearl perch, snapper and teraglin

#### 45A Regulated waters for div 3A

This division applies to regulated waters other than the Gulf of Carpentaria waters.

# 45B Prohibited activities and regulated period

- (1) A regulated person must not, in the regulated waters—
  - (a) take pearl perch, snapper or teraglin in the regulated period; or
  - (b) possess pearl perch, snapper or teraglin taken in contravention of paragraph (a).
- (2) For subsection (1)(a), the regulated period is from 15 February to 31 March.

# Division 4 Regulated coral reef fin fish

# Subdivision 1 Regulated waters and prohibited activities etc.

#### 46 Regulated waters for div 4

This division applies to the Coral reef fin fish regulated waters.

#### 47 Prohibited activities and regulated periods

- (1) A regulated person must not in the regulated waters—
  - (a) take a regulated coral reef fin fish in a regulated period; or
  - (b) possess a regulated coral reef fin fish in a regulated period, whether or not the fish have been taken in the waters.
- (2) For subsection (1), each of the following periods is a regulated period—
  - (a) from 15 October 2009 to 19 October 2009;
  - (b) from 14 November 2009 to 18 November 2009;
  - (c) from 5 October 2010 to 9 October 2010;
  - (d) from 3 November 2010 to 7 November 2010;
  - (e) from 24 October 2011 to 28 October 2011;
  - (f) from 22 November 2011 to 26 November 2011;
  - (g) from 12 October 2012 to 16 October 2012;
  - (h) from 11 November 2012 to 15 November 2012;
  - (i) from 2 October 2013 to 6 October 2013;
  - (j) from 31 October 2013 to 4 November 2013.

# Subdivision 2 Exceptions for division 4

#### 48 Application of sdiv 2

This subdivision applies despite section 47.

#### 49 Recreational fishing

A regulated person may, in the regulated waters, possess, on a boat, a regulated coral reef fin fish if—

- (a) the fish has not been taken in the waters in contravention of section 47(1)(a); and
- (b) either of the following apply—
  - (i) the person is in possession of the fish for the purpose of consumption on the boat and the boat is not a commercial fishing boat and does not have a fishing line, spear or spear gun on board;
  - (ii) the boat is being used for a charter fishing trip that has been conducted for an uninterrupted period of at least 24 hours.

# 50 Commercial fishing

- (1) A regulated person may, in the regulated waters, possess, on a boat, a regulated coral reef fin fish if—
  - (a) the fish has not been taken in the waters in contravention of section 47(1)(a); and
  - (b) the fish—
    - (i) has been taken under the Coral Reef Plan, chapter 3, part 3, division 4; and

Editor's note—

Coral Reef Plan, chapter 3, part 3, division 4 (Line units)

(ii) is on an authorised boat; and

- (c) either—
  - (i) the boat is in an unloading area; or
  - (ii) the boat is not in an unloading area but only in a permitted period.
- (2) In this section—

authorised boat see the Coral Reef Plan, section 111.

#### *permitted period* means—

- (a) a period other than a regulated period mentioned in section 47(2); or
- (b) the period from midnight at the beginning of the first day of a regulated period mentioned in section 47(2) to 6a.m. on the day.

unloading area see the Coral Reef Plan, section 111.

# Division 5 Freshwater fish generally

### 51 Regulated waters for div 5

This division applies to the following regulated waters—

- Dumaresq River at Bonshaw Weir
- Pike Creek at Glenlyon Dam
- Barwon River at Mungindi Weir
- Severn River at Queen Mine Waterhole
- Quart Pot Creek at Storm King Dam
- Balonne River at Beardmore Dam and Jack Taylor Weir
- Macintyre River at Goondiwindi Weir
- Macintyre Brook at Coolmunda Dam, Whetstone and Bendor weirs
- Sandy Creek at Leslie Dam

- Burnett Creek at Maroon Dam
- Reynolds Creek at Moogerah Dam
- Nerang River at Hinze Dam
- Albert River at Luscombe Weir
- Logan River at South Maclean and Cedar Grove weirs
- Brisbane River at Old Mt Crosby Weir
- Brisbane River at Mt Crosby Weir
- Brisbane River at Wivenhoe Dam
- Balonne River at Surat Weir
- Condamine River at Chinchilla, Loudon, Lemon Tree, Yarramalong, Cecil Plains and Reilly's weirs
- Dogwood Creek at Gill Weir (formerly Miles Weir)
- Stuart River at Gordonbrook Dam
- Six Mile Creek at Lake MacDonald
- Boyne River (Auburn River Basin) at Boondoomba Dam
- Dawson River at Glebe Weir
- Dawson River at Gyranda Weir
- Nogo River at Wuruma Dam
- Dawson River at Theodore Weir
- Burnett River at Paradise Dam, Claude Wharton, Ned Churchward and Kirar weirs
- Three Moon Creek at Cania Dam
- Dawson River at Moura Weir
- Dawson River at Orange Creek Weir
- Dawson River at Neville Hewitt Weir
- Boyne River (Boyne River Basin) at Awoonga Dam
- Fitzroy River at Eden Bann Weir

- Thomson River at Fairmount Weir
- Fitzroy River at Wattlebank Control Weir
- Nogoa River at Fairbairn Dam
- Pioneer River at the Marian, Mirani and Dumbleton weirs
- Burdekin River at Clare Weir.

#### 52 Prohibited activities

A regulated person must not in the regulated waters—

- (a) take a freshwater fish; or
- (b) possess a freshwater fish taken in contravention of paragraph (a).

# Division 6 Murray cod in Barwon, Dumaresq and Macintyre rivers

# 53 Regulated waters for div 6

This division applies to the following regulated waters—

- Barwon River
- Dumaresq River
- Macintyre River.

# 54 Prohibited activities and regulated period

- (1) A regulated person must not in the regulated waters—
  - (a) take a Murray cod in the regulated period; or
  - (b) possess a Murray cod taken in contravention of paragraph (a).

- (2) For subsection (1)(a), the regulated period is from 1 September to 30 November.
- (3) This section applies despite division 5.

# Division 7 Gastropods or bivalve molluscs

#### 55 Regulated waters for div 7

This division applies to the following regulated waters—

- Wynnum (gastropod area)
- Nudgee Beach
- Bramble Bay
- Deception Bay.

#### 56 Prohibited activities

A regulated person must not in the regulated waters—

- (a) take a gastropod or bivalve mollusc; or
- (b) possess a gastropod or bivalve mollusc taken in contravention of paragraph (a).

# Division 8 Spanner crabs

# 57 Prohibited activities and regulated period

- (1) A regulated person must not in the Spanner crab regulated waters—
  - (a) take a spanner crab in the regulated period; or
  - (b) possess a spanner crab taken in contravention of paragraph (a).
- (2) For subsection (1)(a), the regulated period is from midnight on 20 November to midnight on 20 December.

# Division 9 Saucer scallops

#### 58 Prohibited activities and regulated periods

- (1) A regulated person must not in the Saucer scallop regulated waters—
  - (a) take a saucer scallop in the regulated taking period; or
  - (b) possess a saucer scallop taken in contravention of paragraph (a); or
  - (c) possess a saucer scallop in the regulated possession period.
- (2) For subsection (1)(a), the regulated taking period is from midday on 20 September to midday on 1 November.
- (3) For subsection (1)(c), the regulated possession period is from 6p.m. on 20 September to midday on 1 November.

# 58AA Prohibited activities and regulated periods for particular regulated waters

- (1) A regulated person must not in the Swain Reefs and Hydrographers Passage regulated waters—
  - (a) take a saucer scallop in the regulated taking period; or
  - (b) possess a saucer scallop taken in contravention of paragraph (a); or
  - (c) possess a saucer scallop in the regulated possession period.
- (2) For subsection (1)(a), the regulated taking period is from midday on 1 November to midday on 3 January.
- (3) For subsection (1)(c), the regulated possession period is from 6p.m. on 1 November to midday on 3 January.

# Division 9A Tropical rocklobster

#### 58A Prohibited activities and regulated period

- (1) A regulated person must not in the Northern rocklobster regulated waters—
  - (a) take tropical rocklobster in the regulated period; or
  - (b) possess a tropical rocklobster taken in contravention of paragraph (a).
- (2) For this section the regulated period is from midnight on 1 October to midnight on 31 January.

# Division 10 Other particular fish

#### 59 Prohibited activities—black jewfish

A regulated person must not in the North Cape York regulated waters—

- (a) take a black jewfish; or
- (b) possess a black jewfish taken in contravention of paragraph (a).

#### 60 Prohibited activities—bêche-de-mer

A regulated person must not in the Bêche-de-mer regulated waters—

- (a) take a bêche-de-mer;
- (b) possess a bêche-de-mer taken in contravention of paragraph (a).

#### 61 Prohibited activities—fish other than fin fish

A regulated person must not in the Fitzroy Island–High Island regulated waters—

- (a) take any fish other than a fin fish; or
- (b) possess a fish taken in contravention of paragraph (a).

#### 62 Prohibited activities—mud crab

A regulated person must not in the Eurimbula Creek regulated waters—

- (a) take a mud crab; or
- (b) possess a mud crab taken in contravention of paragraph (a).

#### 63 Prohibited activities—pearl oysters

A regulated person must not in the Darnley Island regulated waters—

- (a) take a pearl oyster; or
- (b) possess a pearl oyster taken in contravention of paragraph (a).

# 64 Prohibited activities—worms of the class *Polychaeta*

A regulated person must not in the Wynnum (worm area) regulated waters—

- (a) take a worm belonging to the class *Polychaeta*; or
- (b) possess a worm taken in contravention of paragraph (a).

# Part 6 Declarations about possessing or using particular apparatus

# Division 1 Regulated persons

### 65 Regulated persons for pt 6

Any person is a regulated person.

# Division 2 Possessing or using fishing lines

#### 66 Prohibited activities

A regulated person must not in the Obi Obi Creek regulated waters—

- (a) possess a fishing line; or
- (b) use a fishing line to take a fish; or
- (c) possess a fish taken in contravention of paragraph (b).

# Division 3 Possessing or using nets

### 67 Regulated waters for div 3

This division applies to the following regulated waters—

- Burnett River (netting)
- Water Park Creek.

#### 68 Prohibited activities

A regulated person must not in the regulated waters—

(a) possess a net; or

- (b) use a net to take a fish; or
- (c) possess a fish taken in contravention of paragraph (b).

# Division 4 Using shell dredges

## 69 Regulated waters for div 4

This division applies to the following regulated waters—

- waterways, lakes and lagoons within the limits of the State
- Moreton Bay (whole)
- Hervey Bay and Great Sandy Strait (shell dredging)
- Hinchinbrook Channel (fishing apparatus area 1).

#### 70 Prohibited activities

A regulated person must not in the regulated waters—

- (a) use a shell dredge to take a fish; or
- (b) possess a fish taken in contravention of paragraph (a).

# Part 7 Declarations applying to recreational fishers

# Division 1 Regulated persons

# 71 Regulated persons for pt 7

A recreational fisher is a regulated person.

# Division 2 Taking or possessing particular fish

# Subdivision 1 Great barracuda, pickhandle barracuda and spanish mackerel

#### 72 Prohibited activities

A regulated person must not in the Platypus Bay regulated waters—

- (a) take a great barracuda, pickhandle barracuda or spanish mackerel; or
- (b) possess a fish taken in contravention of paragraph (a).

#### Subdivision 2 Fin fish

# 73 Prohibited activities and regulated period—Fraser Island (Indian Head–Waddy Point)

- (1) A regulated person must not in the Fraser Island (Indian Head–Waddy Point) regulated waters—
  - (a) take a fin fish in the regulated period; or
  - (b) possess a fin fish taken in contravention of paragraph (a).
- (2) For subsection (1)(a), the regulated period is from midday on 1 August to midday on 30 September.

# 74 Prohibited activities—Pine River Bay

A regulated person must not in the Pine River Bay regulated waters—

- (a) take a fin fish; or
- (b) possess a fin fish taken in contravention of paragraph (a).

# Subdivision 3 Tropical rocklobster

# 75 Prohibited activities and regulated period—Northern rocklobster regulated waters

- (1) Without limiting subsection (2), a regulated person must not in the Northern rocklobster regulated waters—
  - (a) take more than 3 tropical rocklobsters outside the regulated period; or
  - (b) possess a tropical rocklobster taken in contravention of paragraph (a).
- (2) If, outside the regulated period, there is more than 1 regulated person on a boat in the waters, the person in control of the boat must ensure there are no more than 6 tropical rocklobsters on the boat.
- (3) For this section the regulated period is from midnight on 1 October to midnight on 31 January.

# 76 Prohibited activities—Southern rocklobster regulated waters

- (1) Without limiting subsection (2), a regulated person must not in the Southern rocklobster regulated waters—
  - (a) take more than 5 tropical rocklobsters; or
  - (b) possess a tropical rocklobster taken in contravention of paragraph (a).
- (2) If there is more than 1 regulated person on a boat in the waters, each regulated person must ensure there are no more than 10 tropical rocklobsters on the boat.

### Division 3 Possessing or using particular fishing apparatus

### Subdivision 1 Possessing or using any nets

### 77 Regulated waters for sdiv 1

This subdivision applies to the following regulated waters—

- Hervey Bay (recreational netting)
- Rodds Harbour (recreational netting).

#### 78 Prohibited activities

A regulated person must not in the regulated waters—

- (a) possess a net; or
- (b) use a net to take a fish; or
- (c) possess a fish taken in contravention of paragraph (b).

### Subdivision 2 Possessing or using particular nets

#### 79 Prohibited activities

A regulated person must not in the Skyringville Creek regulated waters—

- (a) possess a net, other than a scoop net; or
- (b) use a net, other than a scoop net, to take a fish; or
- (c) possess a fish taken in contravention of paragraph (b).

### Subdivision 3 Possessing or using spears or spear guns

### 80 Regulated waters for sdiv 3

This subdivision applies to the following regulated waters—

- Tallebudgera Creek (spearing)
- Southern Moreton Bay (including The Broadwater)
- Pumicestone Strait (spearing)
- Moreton Island (artificial reef area)
- Jetties in, or south of, the Noosa River
- Mooloolah River (spearing)
- Maroochy River (spearing)
- Noosa River (spearing)
- North Sandy Strait (artificial reef area)
- Hervey Bay (artificial reef area off Woodgate)
- Bargara Beach
- Great Keppel Island
- North Keppel Island
- Seaforth Island
- Dunk Island
- Brampton Island–Pelican Island–Carlisle Island
- Lindeman Island
- Long Island
- Molle Island
- West Molle Island
- Hook Island (spearing)
- Hayman Island

- Main wharf at Port Denison, Bowen
- Cape Edgecumbe
- Jetties at Dungeness and Lucinda Point
- Richards Island
- Cooktown wharf and nearby pontoons.

#### 81 Prohibited activities

A regulated person must not in the regulated waters—

- (a) possess a spear or spear gun; or
- (b) use a spear or spear gun to take fish; or
- (c) possess fish taken in contravention of paragraph (b).

# Part 8 Declarations about taking or possessing fish for trade or commerce

### Division 1 Regulated persons

### 82 Regulated persons for pt 8

Any person is a regulated person.

### Division 2 Taking or possessing any fish for trade or commerce

#### 83 Prohibited activities—Pumicestone Strait

A regulated person must not in the Pumicestone Strait (commercial fishing) regulated waters—

- (a) take any fish for trade or commerce; or
- (b) possess a fish taken in contravention of paragraph (a).

### Prohibited activities and regulated period—Fraser Island (Indian Head–Waddy Point)

- (1) A regulated person must not in the Fraser Island (Indian Head–Waddy Point) regulated waters—
  - (a) take any fish for trade or commerce in the regulated period; or
  - (b) possess a fish taken in contravention of paragraph (a).
- (2) For subsection (1)(a), the regulated period is from midday 1 August to midday on 30 September.

### Division 3 Taking or possessing particular fish for trade or commerce

### 85 Prohibited activities—Platypus Bay

A regulated person must not in the Platypus Bay regulated waters—

- (a) take any of the following fish for trade or commerce—
  - (i) catfish of the family Ariidae;
  - (ii) cobia;
  - (iii) giant queenfish;

- (iv) great barracuda;
- (v) spanish mackerel;
- (vi) pickhandle barracuda;
- (vii) yellowtail kingfish; or
- (b) possess a fish taken in contravention of paragraph (a).

# Part 9 Declarations about possessing or using any nets for taking fish for trade or commerce

### Division 1 Regulated persons

### 86 Regulated persons for pt 9

Any person is a regulated person.

### Division 2 Possessing or using nets—no regulated period

### 87 Regulated waters for div 2

This division applies to the following regulated waters—

- The Broadwater (southern part) and Nerang River
- Gold Coast Seaway
- The Broadwater (western part)
- Currumbin Creek
- Currumbin Beach
- Tallebudgera Creek (netting)

- Coombabah Creek, Oyster Lake and Saltwater Creek
- Coomera River
- Manly Boat Harbour
- Wynnum and Manly
- Brisbane River (netting)
- Brisbane Airport floodway channel to the Pine River
- Sandgate Pier
- South Pine River and North Pine River
- Currimundi Lake and Currimundi Creek near Caloundra
- Mooloolah River (netting)
- Maroochy River and ocean foreshores (netting)
- South Maroochy River and the North Maroochy River
- Weyba Creek
- Noosa River and Noosa's main beach
- Lake Como, Kin Kin Creek, the upper Noosa River and Lake Cootharaba
- Rainbow Beach
- Snapper Creek near Tin Can Bay
- Wide Bay Bar
- Theodolite Creek
- Hervey Bay (commercial netting)
- Coonarr Creek
- Round Hill Creek
- Eurimbula Creek
- Rodds Harbour (commercial netting)
- Calliope River (upstream from Farmers Island)
- Fitzroy River (town reach netting)

- Cawarral Creek
- Causeway Lake, Shoal Bay
- Rocky Dam Creek
- Louisa Creek
- Pioneer River (upstream)
- Constant Creek (upstream)
- Reliance Creek, west of Eimio
- Seaforth Creek
- Victor Creek
- Proserpine River
- Pioneer Bay
- Bowen Harbour and Magazine Island
- Merinda Creek
- Groper Creek, Yellow Gin Creek and the Burdekin River
- Burdekin River Anabranch
- Plantation Creek and Seaforth Creek
- Barramundi Creek
- Haughton River and the Short Cut
- Townsville Harbour and Cleveland Bay
- Rollingstone Creek
- Herbert River
- Hinchinbrook Channel (fishing apparatus area 2)
- Meunga Creek
- Murray River
- Johnstone River
- Russell River, Mulgrave River and Mutchero Inlet

#### [s 87]

- Trinity Inlet
- Trinity Bay
- Daintree River
- Bloomfield River
- Annan River
- Endeavour River
- Bizant River, North Kennedy River and Normanby River
- Mission River, Embley River and Hey River
- Pine River Bay
- Watson River
- Kirke River
- Chapman River
- Chapman River to Moonkan Creek
- Moonkan Creek
- Mitchell River
- Staaten River
- Gilbert River
- Bronco's Creek
- Norman River (downstream)
- Norman River (upstream)
- Bynoe River and Little Bynoe River
- Flinders River and Armstrong Creek
- Albert River
- Nicholson River
- Gin Arm Creek

- Elizabeth River (Mornington Island)
- Sandalwood Place River (Mornington Island).

#### 88 Prohibited activities

A regulated person must not in the regulated waters—

- (a) possess a net for taking fish for trade or commerce; or
- (b) use a net for taking a fish for trade or commerce; or
- (c) possess a fish taken in contravention of paragraph (b).

### 89 Exception for Trinity Bay regulated waters

- (1) This section applies despite section 88.
- (2) A prescribed person may possess and use a net to take a fish in the Trinity Bay regulated waters, if the person takes the fish—
  - (a) under a licence on which is written the fishery symbol 'N1', 'N2' or 'N11'; and
  - (b) between 6p.m. on Sunday and 6p.m. on Friday.
- (3) In this section—

### prescribed person means—

- (a) any of the following persons while the person holds the commercial fisher licence with the licence number stated opposite the person's name—
  - (i) Brent Robert Batch—21515;
  - (ii) Bruce Robert Batch—30443;
  - (iii) Wayne Chadwick—39073;
  - (iv) Errol Francis Copley—39904;
  - (v) George Holman—QMM02946G;
  - (vi) Leonard Henry Parsons—29855;
  - (vii) Richard Murray Tanswell—31756;

[s 90]

(viii) Joseph Tati—36514; or

(b) an assistant fisher who is under direction of a person to whom paragraph (a) applies.

### Division 3 Possessing or using nets—regulated periods

### 90 Regulated waters and regulated periods for div 3

In the table below—

- (a) column 1 states the regulated waters to which this division applies; and
- (b) the regulated period for the regulated waters stated in column 1 is stated in column 2 opposite the entry for the regulated waters.

Column 1	Column 2
Regulated waters	Regulated periods
lakes and lagoons south of the northern bank of the Endeavour River and east of longitude 142°31'49" east	from 6p.m. on Friday to 6p.m. on Sunday
waterways south of Double Island Point	from 6p.m. on Friday to 6p.m. on Sunday
The Broadwater (central part)	the following regulated periods—
	(a) from 1 August to 31 August;
	(b) from 1 September to 30 November, at the following times—
	<ul> <li>Monday to Thursday—from 6a.m. to 6p.m;</li> </ul>
	<ul> <li>from 6a.m. on Friday to 6p.m. on Sunday;</li> </ul>
	(c) from 1 December to the end of February

[s 90]

Column 1	Column 2
Regulated waters	Regulated periods
Tallebudgera Creek to Burleigh (netting)	from 1 September to 30 April
North Stradbroke Island (northern beaches)	from 20 September to 1 April
Dunwich	from 1 August to 30 April
Moreton Bay (including The Broadwater)	from 6p.m. on Friday to 6p.m. on Sunday
Caloundra (Kings Beach to Shelly Beach)	from 1 September to 31 March
Noosa River (ocean foreshore)	from 1 May to 31 August
Fraser Island (Tooloora Creek to Ngkala Rocks)	from midday 1 April to midday on 1 September
Fraser Island (Hook Point to northern tip)	from midday 1 September to midday on 1 April
Great Sandy Strait	from 1 February to 30 November—from 2p.m. Friday to 2p.m. Sunday; and
	from 1 December to 31 January—from 6p.m. Friday to 6p.m. Sunday
Point Vernon to Cape Manifold	from 6p.m. on Friday to 6p.m. on Sunday
Wild Cattle Creek	from 1 September to 30 April
Tannum Sands	from 1 September to 30 April
Boyne River and part of South Trees Inlet	from 1 September to 30 April
Port of Gladstone and The Narrows	from 6p.m. on Friday to 6p.m. on Sunday
Fitzroy River mouth	from 6p.m. on Friday to 6p.m. on Sunday
St. Lawrence Creek to Endeavour River	from 6p.m. on Friday to 6p.m. on Sunday
Hinchinbrook Channel (all nets)	from 6p.m. on Friday to 6p.m. on Sunday

Chapter 2 Regulated waters declarations

Part 10 Declarations about possessing or using particular nets for taking fish for trade or commerce

[s 91]

#### 91 Prohibited activities

A regulated person must not in the regulated waters—

- (a) possess a net for taking fish for trade or commerce in the relevant regulated period for the waters; or
- (b) use a net for taking a fish for trade or commerce in the relevant regulated period for the waters; or
- (c) possess a fish taken in contravention of paragraph (b).

### **Part 10**

Declarations about possessing or using particular nets for taking fish for trade or commerce

### Division 1 Regulated persons

### 92 Regulated persons for pt 10

Any person is a regulated person.

### Division 2 Using any commercial fishing nets

### 93 Prohibited activities—spanish mackerel regulated waters

A regulated person must not in the Spanish mackerel regulated waters—

- (a) use commercial fishing nets to take spanish mackerel for trade or commerce; or
- (b) possess a spanish mackerel taken in contravention of paragraph (a).

[s 94]

### 94 Prohibited activities—Fraser Island (tailor) regulated waters

A regulated person must not in the Fraser Island (tailor) regulated waters—

- (a) use commercial fishing nets to take tailor for trade or commerce; or
- (b) possess tailor taken in contravention of paragraph (a).

### Division 3 Possessing or using particular commercial fishing nets

#### 95 Regulated waters for div 3

This division applies to the regulated waters stated in column 1 of the table below section 96.

#### 96 Prohibited activities

A regulated person must not in the regulated waters stated in column 1 of the table below—

- (a) possess a commercial fishing net of a type stated opposite the regulated waters in column 2 of the table; or
- (b) use a net referred to in paragraph (a) to take a fish for trade or commerce; or
- (c) possess a fish taken in contravention of paragraph (b).

Part 10 Declarations about possessing or using particular nets for taking fish for trade or commerce

[s 97]

Column 1	Column 2
Regulated waters	Prohibited commercial fishing nets
South of North Stradbroke Island	a net that is neither fixed nor hauled of a type mentioned in section 480 or a set mesh net of a type mentioned in section 483
Moreton Bay (area 1)	a net that is neither fixed nor hauled of a type mentioned in section 480 or a set mesh net of a type mentioned in section 483
Moreton Island to Double Island Point	a net that is neither fixed nor hauled of a type mentioned in section 480 or a set mesh net of a type mentioned in section 483
Fraser Island (rivers and creeks)	a general purpose mesh net, of a type, and used in a way, mentioned in section 482(3) or a set mesh net of a type, and used in a way, mentioned in section 499
Hervey Bay (scallop ranching area)	a trawl net
Pioneer River (downstream)	a commercial fishing net other than—  (a) a cast net; or  (b) a mesh net used as a seine net
O'Connell River	a commercial fishing net other than—  (a) a cast net; or  (b) a mesh net used as a seine net
Queens Bay	a set mesh net of a type mentioned in section 485 or a net that is neither fixed nor hauled of a type mentioned in sections 514 and 516

### Division 4 Possessing or using particular set mesh nets to take any fish

### 97 Regulated waters for div 4

This division applies to the following regulated waters—

Part 10 Declarations about possessing or using particular nets for taking fish for trade or commerce

- Bundaberg–Gladstone–Rockhampton (regional waterways)
- Middle Head to Norton Point
- South Trees Inlet
- Calliope River (near mouth)
- Waters off Curtis Island
- Cattle Point to Cardigan Point
- Island Bluff to Charon Point
- Little Cape Creek to Shag Creek
- South Bluff to Coconut Point
- Mackay (regional waterways)
- Constant Creek (near mouth)
- Burdekin–Townsville–Ingham (regional waterways)
- Nobbies Inlet
- Burdekin River Anabranch mouth
- Sheep Station Creek to Barratta Creek
- Victoria Creek
- Gentle Annie Creek
- Hinchinbrook Channel (set mesh nets)
- Macushla Point to Forkey's Creek (Hinchinbrook Island)
- Innisfail (regional waterways)
- Thompson Point to Flying Fish Point
- Cairns and Port Douglas (regional waterways)
- Barron River area (netting)
- Mossman River area.

Part 10 Declarations about possessing or using particular nets for taking fish for trade or commerce

[s 98]

### 98 Prohibited activities and regulated period

- (1) A regulated person must not in the regulated waters—
  - (a) possess a nearshore net or an offshore net in the regulated period; or
  - (b) use a nearshore net or an offshore net to take a fish for trade or commerce in the regulated period; or
  - (c) possess a fish taken in contravention of paragraph (b).
- (2) For subsection (1), the regulated period is from midday 1 November to midday 1 February.
- (3) In this section—

*nearshore net* means a set mesh net that may under this regulation or a management plan, be used in nearshore waters to take fish.

offshore net means a set mesh net that—

- (a) may, under this regulation or a management plan, be used in offshore waters to take fish; and
- (b) has a monofilament diameter of more than 1.06mm.

### Division 5 Possessing or using set mesh nets to take particular fish

### 99 Regulated waters for div 5

This division applies to the following regulated waters—

- Port Musgrave and Wenlock River
- Wellesley Islands Protected Wildlife Area.

#### 100 Prohibited activities

A regulated person must not in the regulated waters—

- (a) possess a set mesh net for taking fin fish, other than regulated coral reef fin fish, for trade or commerce; or
- (b) use a set mesh net to take a fin fish, other than a regulated coral reef fin fish, for trade or commerce; or
- (c) possess a fish taken in contravention of paragraph (b).

### 101 Exceptions for Wellesley Islands Protected Wildlife Area regulated waters

- (1) This section applies despite section 100.
- (2) A person may use or possess a set mesh net to take a fin fish, other than a regulated coral reef fin fish, from the offshore waters in the Wellesley Islands Protected Wildlife Area regulated waters if—
  - (a) the net is made from a continuous filament or strand of synthetic fibre that is joined, knitted or woven into meshes; and
  - (b) the net is no longer than 400m and has a mesh size of at least 162.5mm but no more than 245mm; and
  - (c) the line thickness of the net is no more than 1.04mm; and
  - (d) the net's drop is no more than 50 meshes; and
  - (e) the water in which the net is being used is not shallower than the net's drop; and
  - (f) the person is within 100m of the net while the person is using it; and
  - (g) the total length of all nets on the boat being used to take the fish is no more than 400m.
- (3) A person may use or possess a set mesh net to take fin fish, other than regulated coral reef fin fish, in nearshore waters within the regulated waters if—
  - (a) the net is no longer than 100m and has a mesh size of at least 162.5mm but no more than 245mm; and

Part 11 Declarations about using particular nets in dugong protected regulated waters (zone A)

[s 102]

- (b) the net's drop is no more than 33 meshes; and
- (c) no more than one-third of the net's length extends past the low-water mark; and
- (d) the total length of all nets on the boat being used to take the fish is no more than 600m.

### Part 11

Declarations about using particular nets in dugong protected regulated waters (zone A)

### Division 1 Regulated persons

### 102 Regulated persons for pt 11

Any person is a regulated person.

### **Division 2**

Hervey Bay–Tin Can Bay (greater dugong protection area) regulated waters

### 103 Prohibited activities—Hervey Bay-Tin Can Bay (greater dugong protection area) regulated waters

- (1) A regulated person must not—
  - (a) use a set mesh net in the Hervey Bay–Tin Can Bay (greater dugong protection area) regulated waters; or
  - (b) use a net that is neither fixed nor hauled in offshore waters in the regulated waters.

- (2) Despite subsection (1), the person may use a set mesh net or a net that is neither fixed nor hauled in offshore waters in the regulated waters if the net—
  - (a) is made of monofilament no more than 0.65mm in diameter; and
  - (b) is no more than 33 meshes deep; and
  - (c) is used by at least 2 persons, each of whom is on a boat floating on the water and within 100m of the net.
- (3) This section is subject to—
  - (a) sections 104, 105 and 106; and
  - (b) for a person taking fish in the regulated waters under a licence for a commercial net fishery—the authorisations and conditions of the licence stated in chapter 9.

### 104 Prohibited activities—Mary River–Burrum River (dugong protection area) waters

- (1) This section applies to the following waters (the *Mary River-Burrum River (dugong protection area) waters*)—
  - (a) waters within the following boundary—
    - from latitude 25°10'24" south where it intersects the mainland shore near Burrum River to latitude 25°10'24" south, longitude 152°39'06" east
    - to latitude 25°13'24" south, longitude 152°40'12" east
    - along latitude 25°13'24" south to where it intersects the mainland shore
    - along the mainland shore to latitude 25°10'24" south;
  - (b) waterways adjoining the waters mentioned in paragraph (a), other than waters of the Burrum River upstream of 152°35'50" east;

Part 11 Declarations about using particular nets in dugong protected regulated waters (zone A)

[s 105]

- (c) waters of the Mary River downstream of longitude 152°54'24" east.
- (2) A regulated person must not use a set mesh net in the Mary River–Burrum River (dugong protection area) waters.

### 105 Prohibited activities and regulated period—Hervey Bay (dugong protection area) waters

- (1) This section applies to waters and adjoining waterways south of latitude 25°04'30" south and west of longitude 152°40' east (the *Hervey Bay (dugong protection area) waters*).
- (2) A regulated person must not use a set mesh net or a net that is neither fixed nor hauled in the Hervey Bay (dugong protection area) waters in the regulated period.
- (3) For subsection (2), the regulated period is from 3p.m. to 5a.m. from 1 July to 31 October.

### 106 Prohibited activities—Hervey Bay–Great Sandy Strait waterways (dugong protection area) waters

- (1) This section applies to tidal waters of a river or creek between the north bank of Kauri Creek and latitude 25°01'01" south where it intersects the mainland shore, other than—
  - (a) waters of the Burrum River downstream of 152°35'50" east; and
  - (b) waters of the Mary River that are—
    - (i) downstream of longitude 152°54'24" east; or
    - (ii) upstream of longitude 152°47'30" east (the western tip of Brothers Islands).
- (2) The waters to which this section applies are the *Hervey Bay–Great Sandy Strait waterways (dugong protection area)* waters.
- (3) A regulated person must not use a set mesh net in the Hervey Bay–Great Sandy Strait waterways (dugong protection area) waters unless the net—

- (i) is no longer than 50m; and
- (ii) has a drop of no more than 50 meshes.
- (4) For a person taking fish in the regulated waters under a licence for a commercial net fishery, this section is subject to the authorisations and conditions of the licence stated in chapter 9.

### Division 3 Port Clinton (greater dugong protection area) regulated waters

#### 109 Prohibited activities

- (1) A regulated person must not in the Port Clinton (greater dugong protection area) regulated waters—
  - (a) use a mesh net with a mesh size of more than 115mm; or
  - (b) fix more than 1 part of a mesh net if all of the net is in nearshore waters; or
  - (c) fix any part of a mesh net if part of the net is in offshore waters; or
  - (d) use a set mesh net; or
  - (e) use a net that is neither fixed nor hauled.
- (2) Despite subsection (1), a regulated person may use up to 3 set mesh nets in the Port Clinton (dugong protection area 1) waters only if—
  - (a) each net is no longer than 50m; and
  - (b) each net has a mesh size of at least 150mm but no more than 215mm; and
  - (c) each net has a drop of no more than 50 meshes; and
  - (d) the nets are no more than 800m apart; and
  - (e) any person using the nets is—

Chapter 2 Regulated waters declarations

Part 11 Declarations about using particular nets in dugong protected regulated waters (zone A)

[s 110]

- (i) between the first and the last net; and
- (ii) no more than 800m from any of the nets.

#### (3) In this section—

**Port Clinton (dugong protection area 1) waters** means the waters of that name shown on fisheries regulated waters plan FRW-901.

Note—

Section 28(2) provides for the availability of fisheries regulated waters plans.

### Division 4 Shoalwater Bay (dugong protection area) regulated waters

#### 110 Prohibited activities

A regulated person must not use or possess a net, other than a cast net, in the Shoalwater Bay (dugong protection area) regulated waters.

## Division 5 Upstart Bay (greater dugong protection area) regulated waters and included areas

### 111 Prohibited activities—Upstart Bay (greater dugong protection area) regulated waters

- (1) A regulated person must not in the Upstart Bay (greater dugong protection area) regulated waters—
  - (a) use a mesh net with a mesh size of more than 115mm; or
  - (b) fix more than 1 part of a mesh net if all of the net is in nearshore waters; or
  - (c) fix any part of a mesh net if part of the net is in offshore waters; or

- (d) use a set mesh net; or
- (e) use a net that is neither fixed nor hauled.
- (2) Despite subsection (1), a regulated person may—
  - (a) use up to 3 set mesh nets in a river or creek in the regulated waters only if—
    - (i) the nets are not set downstream of a line between the banks of the river or creek; and
    - (ii) each net is no longer than 50m; and
    - (iii) each net has a mesh size of at least 150mm but no more than 215mm; and
    - (iv) each net has a drop of no more than 50 meshes; and
    - (v) the nets are no more than 800m apart; and
    - (vi) a person using the nets is—
      - (A) between the first and the last net; and
      - (B) no more than 800m from any of the nets; or
  - (b) use up to 3 set mesh nets in the nearshore waters in the Upstart Bay (dugong protection area 1) waters only if—
    - (i) each net is no longer than 200m; and
    - (ii) each net being used is entirely within the nearshore waters; and
    - (iii) each net has a mesh size of at least 100mm but no more than 215mm; and
    - (iv) the distance between the first and last net is no more than 1km; and
    - (v) the nets are no more than 800m apart; and
    - (vi) a person using the nets is—
      - (A) between the first and the last net; and
      - (B) no more than 800m from any of the nets.

Part 11 Declarations about using particular nets in dugong protected regulated waters (zone A)

[s 114]

- (3) Subsection (4) applies to the waters within the following boundary—
  - from latitude 19°43'37" south where it intersects the mainland shore
  - east along latitude 19°43'37" south to 200m seaward from high water mark
  - south parallel to the mainland shore 200m seaward from high water mark to where it intersects latitude 19°48' south
  - west along latitude 19°48' south to the mainland shore at high water mark
  - along the mainland shore to 19°43'37" south.
- (4) Despite subsection (1)(d), a regulated person may use a set mesh net in nearshore waters in the regulated waters if all of the net is in the nearshore waters.

### Division 6 Hinchinbrook Island (dugong protection area) regulated waters

#### 114 Prohibited activities

A regulated person must not in the Hinchinbrook Island (dugong protection area) regulated waters—

- (a) use a mesh net with a mesh size of more than 115mm; or
- (b) fix more than 1 part of a mesh net if all of the net is in nearshore waters; or
- (c) fix any part of a mesh net if part of the net is in offshore waters; or
- (d) use a set mesh net; or
- (e) use a net that is neither fixed nor hauled.

### Division 7 Other particular regulated waters

#### 115 Regulated waters for div 7

This division applies to the following regulated waters—

- Ince Bay (dugong protection area)
- Stewart Peninsula–Newry Islands–Ball Bay (dugong protection area)
- Cleveland Bay–Magnetic Island (dugong protection area).

### 116 Prohibited activities—using mesh nets generally

- (1) A regulated person must not in the regulated waters—
  - (a) use a mesh net with a mesh size of more than 115mm; or
  - (b) fix more than 1 part of a mesh net if all of the net is in nearshore waters; or
  - (c) fix any part of a mesh net if part of the net is in offshore waters; or
  - (d) use a set mesh net; or
  - (e) use a net that is neither fixed nor hauled.
- (2) This section is subject to section 116A.

### 116A Prohibited activities—using set mesh nets in rivers or creeks

A regulated person may use up to 3 set mesh nets in a river or creek in the regulated waters only if—

- (a) the nets are not set downstream of a line between the banks of the river or creek; and
- (b) each net is no longer than 50m; and
- (c) each net has a mesh size of at least 150mm but no more than 215mm; and

Part 12 Declarations about using particular nets in dugong protected regulated waters (zone B)

[s 117]

- (d) each net has a drop of no more than 50 meshes; and
- (e) any person using the nets is—
  - (i) between the first and the last net; and
  - (ii) no more than 800m from any of the nets.

# Part 12 Declarations about using particular nets in dugong protected regulated waters (zone B)

### Division 1 Regulated persons

### 117 Regulated persons for pt 12

Any person is a regulated person.

### Division 2 Regulated waters

### 118 Regulated waters for pt 12

This part applies to the following regulated waters—

- Port of Gladstone–Rodds Bay (dugong protection area)
- Clairview Bluff–Carmilla Creek (dugong protection area)
- Llewellyn Bay (dugong protection area)
- Ball Bay–Sand Bay (dugong protection area)
- Repulse Bay (dugong protection area)
- Edgecumbe Bay–Bowen (dugong protection area)

- Bowling Green Bay (dugong protection area)
- Lucinda to Allingham–Halifax Bay (dugong protection area).

#### Division 3 Prohibited activities

#### 119 Prohibited activities—using mesh nets generally

A regulated person must not in the regulated waters—

- (a) use a mesh net, other than a set mesh net or a net that is neither fixed nor hauled, that has a mesh size of more than 115mm; or
- (b) fix more than 1 part of a mesh net unless the net is—
  - (i) of a type mentioned in sections 120, 120A, 121 and 122; and
  - (ii) used under the relevant section; or
- (c) use a net that is neither fixed nor hauled in nearshore waters; or
- (d) subject to section 120, use a set mesh net or a net that is neither fixed nor hauled in offshore waters within 2km of the high water mark.

### 120 Using mesh nets in offshore waters

A regulated person may in the regulated waters use a set mesh net or a net that is neither fixed nor hauled in offshore waters within 2km of the high water mark only if—

- (a) the net does not touch the seabed; and
- (b) the net has attached to it enough floats to ensure the floats remain on the surface of the water; and
- (c) the net is no longer than 600m; and

Part 12 Declarations about using particular nets in dugong protected regulated waters (zone B)

[s 120A]

- (d) the net has a mesh size of at least 160mm but no more than 165mm; and
- (e) the commercial fisher using the net remains on a boat floating on the water and within 100m of the net while the net is being used.

#### 120A Using set mesh nets in nearshore waters

A regulated person may in the regulated waters use a set mesh net in nearshore waters only if—

- (a) each net is no longer than 200m; and
- (b) each net has a mesh size of at least 100mm but no more than 215mm; and
- (c) the entire net is in nearshore waters while it is being used; and
- (d) the distance between the first and last net is no more than 1km; and
- (e) the nets are no more than 800m apart; and
- (f) any person using the nets is—
  - (i) between the first and the last net; and
  - (ii) no more than 800m from any of the nets.

### 121 Using set mesh nets on a headland

A regulated person may use up to 3 set mesh nets on a headland in the regulated waters only if—

- (a) each net is no longer than 50m; and
- (b) each net has a mesh size of at least 100mm but no more than 215mm; and
- (c) the distance between the first and last net is no more than 1km; and
- (d) the nets are no more than 800m apart; and

- (e) any person using the nets is—
  - (i) between the first and the last net; and
  - (ii) no more than 800m from any of the nets; and
- (f) one end of each net is anchored above the low water mark.

#### 122 Using set mesh nets in rivers or creeks

A regulated person may use up to 3 set mesh nets in a river or creek in the regulated waters only if—

- (a) each net is no longer than 120m; and
- (b) each net has a mesh size of at least 150mm but no more than 215mm; and
- (c) each net has a drop of no more than 50 meshes; and
- (d) the combined lengths of the nets is no more than 360m; and
- (e) the nets are no more than 800m apart; and
- (f) the distance between the first and last net is no more than 1n mile; and
- (g) any person using the nets is—
  - (i) between the first and the last net; and
  - (ii) no more than 800m from any of the nets.

### Part 13 General exceptions

### 124 Application of pt 13

This part applies despite parts 3 to 12.

### 125 Person may carry out prohibited activity under permit

A person may carry out an activity in regulated waters that is prohibited under this chapter or a management plan if the person carries out the activity under a permit.

### 126 Possessing stowed and secured fishing apparatus

- (1) This section applies if possessing fishing apparatus is prohibited in regulated waters under a provision of this chapter or a management plan, unless the provision provides otherwise.
- (2) A person may possess fishing apparatus, other than an otter trawl net, in the waters if the apparatus is stored inboard a boat.
- (3) A person may possess an otter trawl net in the waters if the net is stowed and secured on a boat.
- (4) For subsection (3), an otter trawl net is stowed and secured on a boat if—
  - (a) during the daytime—
    - (i) the net and any other fishing apparatus normally used with it are drawn up to the boat and are visible from an aircraft or another boat; and
    - (ii) the net's cod ends are open; and
    - (iii) the net's lazy lines are on the blocks; and
  - (b) at night—
    - the boat is at anchor in an area marked as an anchorage or boat harbour on a navigational chart;
       or
    - (ii) the net and other fishing apparatus are inboard the boat and are stored or suspended from a mast or boom.

Examples of other fishing apparatus—

otter boards or ground chains or ropes for an otter trawl net

- (1) Subsection (2) applies if, under a provision of this chapter or a management plan, possessing or using a trawl net is prohibited in regulated waters.
- (2) A person may possess or use a trawl net on a boat in the waters if—
  - (a) the use or possession is only for testing the net or other fishing apparatus normally used with the net; and
  - (b) the person in control of the boat has given the nearest Queensland Boating and Fisheries Patrol oral or written notice of the testing; and
  - (c) the net's cod ends are open; and
  - (d) no fish are taken during the test.
- (3) The notice must—
  - (a) be given at least 24 hours before the testing starts; and
  - (b) state—
    - (i) a square area, with boundaries no longer than 1n mile, where the testing is to happen; and
    - (ii) when the testing is to start and end.

### **Chapter 3** Regulated fish declarations

### Part 1 Preliminary

### 128 Operation of ch 3 and sch 2

(1) This chapter and schedule 2 provide for regulated fish declarations under sections 37(2) and 42 of the Act.

- (2) Particular fish are declared to be regulated fish under part 2 and are regulated in the way stated under part 3 and schedule 2.
- (3) Particular fish are also declared to be regulated fish under part 4 and are regulated in the way stated under that part.
- (4) Part 5 regulates the number of fish that may be taken, and the form in which the fish may be possessed, by a recreational fisher on an extended licensed charter fishing trip.
- (5) Part 6 provides for ways of measuring the size, volume or weight of particular fish to decide if the fish are regulated fish.
- (6) Part 7 provides generally for exceptions to regulated fish declarations.

### 129 Relationship with regulated waters declarations

- (1) This section applies if an activity—
  - (a) is not prohibited under a regulated fish declaration; and
  - (b) would, if it were carried out in regulated waters, contravene a regulated waters declaration.
- (2) To remove any doubt, it is declared that the carrying out of the activity is still a contravention of the regulated waters declaration.

### Part 2 Regulated fish

### 130 Declaration of particular fish as regulated fish

- (1) Fish stated in schedule 2, part 2, column 1 and part 3, column 1 are declared to be regulated fish.
- (2) Subsection (1) is subject to sections 131 to 138 and parts 5 and 7.

- (1) This section applies if, for an entry for fish identified in schedule 2, part 2, column 1—
  - (a) the symbol 'F' is stated in schedule 2, part 2, column 2; and
  - (b) a form (the *regulated form*) of the fish is stated opposite the symbol in schedule 2, part 2, column 3.

Examples of forms of a fish—

a fish that is cut, filleted or processed in a particular way

(2) Only the identified fish in the regulated form are declared to be regulated fish.

#### 132 Fish regulated by gender or reproductive capacity

- (1) This section applies if, for an entry for fish identified in schedule 2, part 2, column 1—
  - (a) the symbol 'G' is stated in schedule 2, part 2, column 2; and
  - (b) a gender (the *regulated gender*) or a description of the reproductive capacity of the fish (the *regulated reproductive capacity*) is stated opposite the symbol in schedule 2, part 2, column 3.

Example of a description of the reproductive capacity of a fish—an egg bearing slipper lobster

(2) Only the identified fish of the regulated gender or regulated reproductive capacity are declared to be regulated fish.

### 133 Fish regulated by number separately

- (1) This section applies if, for an entry for fish identified in schedule 2, part 2, column 1—
  - (a) the symbol 'N' is stated in schedule 2, part 2, column 2; and

- (b) a number (the *regulated number*) is stated opposite the symbol in schedule 2, part 2, column 3.
- (2) Only the identified fish in excess of the regulated number are declared to be regulated fish.

### 134 Fish regulated by number separately and in combination

- (1) This section applies if—
  - (a) an entry in schedule 2, part 3, column 1 identifies particular fish separately and in combination; and
  - (b) a number (also the *regulated number*) is stated for the entry in schedule 2, part 3, column 3.
- (2) The particular fish in excess of the regulated number are declared to be regulated fish.
- (3) Also, any fish of the combination in excess of the regulated number are declared to be regulated fish.

### 135 Fish regulated by size

- (1) This section applies if, for an entry for fish identified in schedule 2, part 2, column 1, the symbol 'S' is stated in schedule 2, part 2, column 2.
- (2) If a minimum size (the *regulated minimum size*) is stated opposite the symbol in schedule 2, part 2, column 3, only the identified fish that are smaller than the regulated minimum size are declared to be regulated fish.
- (3) If a maximum size (the *regulated maximum size*) is stated opposite the symbol in schedule 2, part 2, column 3, only the identified fish that are larger than the regulated maximum size are declared to be regulated fish.
- (4) For subsections (2) and (3), the size of a fish may be stated by reference to the size of a part of the fish, including, for example, if the fish is a crab, the size of its carapace.

- (1) This section applies if, for an entry for fish identified in schedule 2, part 2, column 1—
  - (a) the symbol 'V' is stated in schedule 2, part 2, column 2; and
  - (b) a volume (the *regulated volume*) is stated opposite the symbol in schedule 2, part 2, column 3.
- (2) Only the identified fish in excess of the regulated volume are declared to be regulated fish.

### 137 Fish regulated by weight

- (1) This section applies if, for an entry for fish identified in schedule 2, part 2, column 1—
  - (a) the symbol 'W' is stated in schedule 2, part 2, column 2; and
  - (b) a weight (the *regulated weight*) is stated opposite the symbol in schedule 2, part 2, column 3.
- (2) Only the identified fish in excess of the regulated weight are declared to be regulated fish.

### 138 Declaration subject to condition

Despite sections 131 to 137, if the declaration of fish as regulated fish is subject to a condition, however expressed, stated in schedule 2, part 2, column 3 or part 3, column 3, the fish is declared to be regulated fish only if the condition is satisfied.

#### Example—

Under schedule 2, part 2 dead regulated coral reef fin fish is declared to be regulated fish only on the condition, stated in column 3 of the schedule, that the pectoral fin has not been removed from the fish.

### 139 Fish declared to be regulated fish in more than 1 way

Fish may be declared to be regulated fish in more than 1 way under this part.

Example—

Under schedule 2, part 2 black jewfish taken by recreational fishers in the Gulf of Carpentaria waters are regulated by number and size.

### Part 3 Regulation of activities involving regulated fish

### 140 Meaning of activity involving regulated fish

An activity involving regulated fish means—

- (a) taking, buying, selling, possessing or using the regulated fish; or
- (b) taking, buying, selling, possessing or using the regulated fish in a particular way.

### 141 Particular activities involving regulated fish are prohibited activities

- (1) Subject to subsections (2) and (3), for an entry for regulated fish identified in schedule 2, part 2, column 1 or part 3, column 1, an activity involving the regulated fish stated opposite the entry in schedule 2, part 2, column 4 or part 3, column 4 is a prohibited activity.
- (2) If the activity is subject to a condition, however expressed, the activity is a prohibited activity involving regulated fish only if the condition is satisfied.

Examples—

1 Under schedule 2, part 2 a person is prohibited from taking jungle perch only if the relevant stated condition, namely that the person is in possession of a spotted flagtail, is satisfied.

- 2 Under schedule 2, part 2 a recreational fisher is prohibited from possessing a fillet of particular regulated coral reef fin fish only if the relevant stated conditions, namely that the fillet is not at least 40cm long and not all of the skin of the fillet is attached to it, are satisfied.
- (3) If the activity is taking or possessing the fish, or taking or possessing the fish for trade or commerce, the activity is not a prohibited activity if the taking or possessing is carried out under a contract entered into by the chief executive for the establishment or management of the shark control program.
- (4) For subsection (2), a prohibited activity involving regulated fish may be stated to apply only in a particular area.

Example—

Under schedule 2, part 2, taking silver perch is stated to be a prohibited activity if the fish are taken from waters of the Paroo River Basin or Warrego River Basin, other than waters on privately owned land that are not part of a waterway.

# 142 Regulated person not to carry out prohibited activity involving regulated fish

- (1) Subject to section 143, for an entry for regulated fish identified in schedule 2, part 2, column 1 or part 3, column 1, a person (a *regulated person*) stated opposite the entry in schedule 2, part 2, column 4 or part 3, column 4 must not carry out a prohibited activity involving the fish stated opposite the entry in schedule 2, part 2, column 4 or part 3, column 4.
- (2) In this section—

*person* includes a member of a class of persons.

## 143 Regulated fish declarations may apply differently

(1) For an entry for regulated fish identified in schedule 2, part 2, column 1 or part 3, column 1, regulated fish declarations may apply differently to a person or different persons by reference to different matters.

#### Example—

Under schedule 2, part 2, a person is prohibited from taking a grey mackerel less than 60cm. Also, a recreational fisher is prohibited from taking more than 5 of the fish.

#### (2) In this section—

*person* includes a member of a class of persons.

# Part 4 Declaration and regulation of particular regulated fish

# Division 1 Declaration and regulation of total number of regulated coral reef fin fish

## 144 Total number of regulated coral reef fin fish

- (1) Any regulated coral reef fin fish in excess of 20 are declared to be regulated fish.
- (2) A recreational fisher must not take more than 20 regulated coral reef fin fish.

Note-

There is an exception to this regulated fish declaration under section 150 (Extended number for regulated coral reef fin fish).

## 145 When other regulated fish declarations apply despite s 144

- (1) This section applies if a recreational fisher takes regulated coral reef fin fish of only 1 species regulated by number under a regulated fish declaration in schedule 2.
- (2) This section also applies if—

- (a) a recreational fisher takes regulated coral reef fin fish of more than 1 species regulated by number under 1 or more regulated fish declarations in schedule 2; and
- (b) the total of the regulated numbers of the species is no more than 20.
- (3) The regulated fish declarations mentioned in subsection (1) and (2) apply despite section 144.

#### Example—

A recreational fisher takes a combined total of 7 regulated coral trout of different species as allowed under a regulated fish declaration in schedule 2, part 3. Section 144 does not operate to allow the fisher to take more than 7 of the fish.

## 146 When s 144 applies despite other regulated fish declarations

- (1) This section applies if—
  - (a) a recreational fisher takes regulated coral reef fin fish of more than 1 species regulated by number under regulated fish declarations in schedule 2; and
  - (b) the total of the regulated numbers of the species would, apart from subsection (2), be more than 20.
- (2) Section 144 applies despite the regulated fish declarations mentioned in subsection (1).

#### Example—

A recreational fisher takes 10 hussar and a combined total of 7 regulated coral trout as allowed under regulated fish declarations in schedule 2. The fisher would otherwise be able to take an additional 8 redthroat emperor under schedule 2 but section 144 operates to prevent the fisher from taking more than 3 redthroat emperor.

#### 147 Fillets counted as whole fish

For this division and section 150, a person possessing 2 whole or partial fillets of a regulated coral reef fin fish is taken to possess 1 whole regulated coral reef fin fish.

Note—

See also section 184(7) of the Act which provides that if it is relevant to establish a person took fish, evidence that the person possessed the fish at any time is evidence that the person took the fish.

## Division 2 Other particular declarations

#### 148 Particular fish taken from regulated waters

- (1) This section applies if—
  - (a) a regulated person under chapter 2, parts 4 to 12, takes or possesses fish in regulated waters; and
  - (b) the taking or possession of the fish in the regulated waters contravenes a regulated waters declaration under chapter 2, parts 4 to 12; and
  - (c) the fish are outside the regulated waters.
- (2) The fish are declared to be regulated fish.
- (3) A person must not possess the fish.
- (4) If there is an inconsistency between subsection (3) and another regulated fish declaration, subsection (3) prevails to the extent of the inconsistency.

# Part 5 Special provisions for extended licensed charter fishing trips

## Division 1 Application

## 149 Application of pt 5

This part applies despite part 4, division 1 and schedule 2.

## Division 2 Regulated coral reef fin fish

#### 150 Extended number for regulated coral reef fin fish

- (1) Subsections (3) to (5) prescribe the number (the *extended number*) of regulated coral reef fin fish that may be—
  - (a) taken, during an extended licensed charter fishing trip, by a recreational fisher who is on a boat and taking part in the trip; and
  - (b) possessed by the fisher.
- (2) However, subsections (3) to (5) apply only if the trip is conducted for a continuous period of at least 72 hours.
- (3) Subject to subsections (4) and (5), the extended number of regulated coral reef fin fish of a particular species or a group of species is twice the regulated number of the fish for the species or group.
- (4) If the trip is conducted for a continuous period of more than 72 hours and less than 168 hours, the extended number of regulated coral reef fin fish of all species or groups of species is a total of 40 fish.
- (5) If the trip is conducted for a continuous period of more than than 168 hours, the extended number of regulated coral reef fin fish of all species or groups of species is a total of 60 fish.

Note—

See also section 147.

## 151 Form of regulated coral reef fin fish for extended licensed charter fishing trip

- (1) This section applies if a recreational fisher takes regulated coral reef fin fish under section 150.
- (2) The fisher may possess a fillet of the fish on the boat during the charter fishing trip but only if—

- (a) all the skin on the fillet remains attached to the fillet;
- (b) the fillets of each species of fish taken are packaged separately; and
- (c) each package is labelled with the common name of the species of fish in the package.

# Division 3 Fin fish other than regulated coral reef fin fish

#### 152 Extended number for other particular fin fish

- (1) This section applies to a recreational fisher who is, or has been, on a boat and taking part in an extended licensed charter fishing trip.
- (2) The fisher may—
  - (a) during the charter fishing trip, take up to twice the regulated number of a species of fish mentioned in schedule 6, part 5; and
  - (b) possess the fish taken under paragraph (a).

# 153 Form of other particular fin fish for extended licensed charter fishing trip

- (1) This section applies if a recreational fisher takes a fin fish, other than a regulated coral reef fin fish, on a boat, during an extended licensed charter fishing trip.
- (2) The fisher may possess the fish on the boat but only if the fisher ensures a square area of skin with sides of at least 3cm is left on the fish.

## Part 6 Measurement of fish

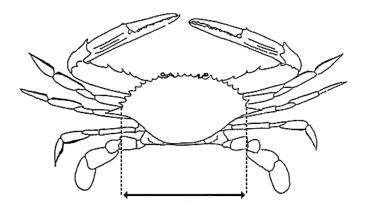
#### Division 1 Size

#### 154 Balmain bug

The size of a Balmain bug must be decided by measuring the widest part of its carapace.

#### 155 Blue swimmer crab

- (1) The size of a blue swimmer crab must be decided by measuring the distance between—
  - (a) the notch immediately forward of the base of the large lateral spine of the crab on one side of the crab; and
  - (b) the notch immediately forward of the base of the large lateral spine of the crab on the other side of the crab.
- (2) The following figure is an example of the operation of subsection (1) in diagrammatic form—



The distance between the 2 vertical dotted lines is the distance to be measured to decide the size of a blue swimmer crab.

#### 156 Moreton Bay bug

The size of a Moreton Bay bug must be decided by measuring the widest part of its carapace.

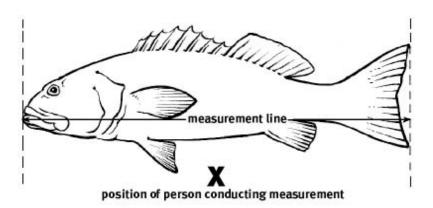
### 157 Fin fish (general provisions)

- (1) The size of a fin fish is decided by measuring, with the fish in the required position—
  - (a) for a flathead, shark or ray—the distance along a straight horizontal line along the centre of the fish's underside from the foremost point of the fish to the end of its tail: or
  - (b) for a fin fish, other than a fish mentioned in paragraph
     (a)—the distance along a straight horizontal line (the *measurement line*) along the fish's side from its mouth to—
    - (i) the point on the measurement line where the fish's tail ends; or
    - (ii) if part of the tail extends further than the point on the measurement line where the fish's tail ends—the point on the measurement line corresponding in length with the end of the longest part of the fish's tail.
- (2) For subsection (1), the size of the fish must be measured without manipulating the fish, other than to the extent reasonably necessary to allow the fish to be measured as required under the subsection.
- (3) In this section—

## required position means—

- (a) for a fish mentioned in subsection (1)(a)—lying on its underside; or
- (b) for a fish mentioned in subsection (1)(b)—lying on its side with the dorsal fin facing outward and its mouth closed.

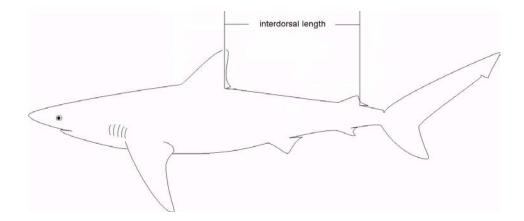
(4) The following figure is an example of the operation of subsections (1)(b) and (3), definition *required position*, in diagrammatic form—



## 157A Fin fish (interdorsal length for shark or ray)

- (1) The interdorsal length for a shark or ray must be decided by measuring the distance along a straight line between—
  - (a) the point where the posterior edge of the first dorsal fin is, or was, attached to the body; and
  - (b) the point where the posterior edge of the second dorsal fin is, or was, attached to the body.

(2) The following figure is an example of the operation of subsection (1) in diagrammatic form—



The distance between the 2 vertical dotted lines is the distance to be measured to decide the interdorsal length for a shark or ray.

#### 158 Mud crab

The size of a mud crab must be decided by measuring the widest part of its carapace.

## 159 Painted crayfish

The size of a painted crayfish must be decided by measuring, in a straight line—

(a) if its carapace is not damaged or missing—from the anterior mid-dorsal margin to the posterior mid-dorsal margin of the cephalothorax; or

(b) if its carapace is damaged or separated from its body—along the dorsal surface from the anterior margin of the first abdominal somite to the posterior margin of the sixth abdominal somite, when the tail is laid flat on a horizontal surface.

#### 160 Pearl oyster

The size of a pearl oyster must be decided by measuring from the edge of its butt or hinge to the opposite edge of its shell, whether or not the shell is broken or chipped.

#### 161 Three-spotted crab

The size of a three-spotted crab must be decided by measuring the widest part of its carapace.

## 162 Saucer scallop

The size of a saucer scallop must be decided by measuring the widest part of its shell, whether or not the shell is broken or chipped.

## 163 Spanner crab

- (1) The size of a spanner crab must be decided by measuring the shortest distance between—
  - (a) the tip of the spike at the middle of the front edge of its carapace; and
  - (b) the mid point of the rear edge of its carapace.
- (2) If the carapace is damaged or separated from the crab's body the size of the crab must be decided by measuring its sternite at the widest part of the front of its breastplate, located directly in front of the bases of the main claws.

#### 164 Trochus

The size of a trochus must be decided by measuring the widest part of the base of its shell.

#### Division 2 Total volume

#### 165 How total volume must be measured

- (1) This section provides for how a total volume of fish must be measured.
- (2) The volume of fish that are in a container (*contained fish*) must be measured by reference to the volume of the container when it is empty.

Editor's notes—

- 1 An empty container with internal dimensions of 571mm x 381mm x 305mm, commonly called a 'lug basket', has a capacity of approximately 66L.
- 2 An empty container with internal dimensions of 605mm x 280mm x 90mm, commonly called a 'prawn carton', has a capacity of approximately 0.0153m<sup>3</sup>.
- (3) For subsection (2), a fish is not a contained fish if any part of it protrudes above the top of the container.
- (4) The volume of any of the fish that are not contained fish (*uncontained fish*) must be measured by—
  - (a) placing them in a container or containers so that no part of any of the fish protrudes above the top of the container or containers; and
  - (b) measuring the volume of each container when it is empty; and
  - (c) referring to the volume of the container or containers.
- (5) The total volume of fish is worked out by adding together the volume of all of the contained and uncontained fish.

## Division 3 Weight

#### 166 Green snails

- (1) This section provides for how the weight of a green snail must be decided.
- (2) The weight of a green snail is its empty shell weight.

## Division 4 Quantity

#### 167 Threshold percentage of saucer scallops

- (1) This section provides for working out the threshold percentage of undersized scallops that are included in a quantity of saucer scallops that have been taken or possessed by a person.
- (2) The threshold percentage must be worked out by—
  - (a) counting all of the undersized scallops and expressing the number of undersized scallops as a percentage of the total number of saucer scallops taken or possessed; or
  - (b) statistical sampling and testing as follows—
    - (i) collecting information (the *sample data*) about the total number of saucer scallops taken or possessed by taking a random sample of the scallops and counting the number of undersized saucer scallops;
    - (ii) using the sample data and a statistical method to estimate, based on a probability of 95%, the percentage of the total number of undersized scallops taken or possessed.
- (3) For subsection (2)(b), a saucer scallop that is not whole, including, for example, a saucer scallop that is cut, dismembered, shelled or shucked, must not be counted or included in a sample.
- (4) In this section—

*undersized scallops* means saucer scallops that are less than the regulated minimum size provided for saucer scallops under a regulated fish declaration.

## Part 7 General exceptions

## 168 Application of pt 7

This part applies despite parts 2 and 3, part 4, division 1, part 5 and schedule 2.

## 169 Person may carry out prohibited activity under permit

A person may carry out an activity that is a prohibited activity involving regulated fish under part 3 and schedule 2 if the person carries out the activity under a permit.

# 170 Person possessing fish in regulated form for immediate consumption

A person may possess a fish in a regulated form if the person possesses the fish in that form for immediate consumption.

## 171 Recreational fisher possessing fin fish for bait

- (1) This section applies if a fin fish is regulated by form or number.
- (2) A recreational fisher may possess 1 fin fish that the fisher has processed or is processing to use as bait for recreational fishing.
- (3) However, if the fish is spanish mackerel or a regulated coral reef fin fish, the fisher must ensure the pectoral fin of the fish has been removed.

A person may possess fish in a regulated form on a boat if—

- (a) the boat is being used only for transporting people or vehicles; and
- (b) the person is a paying passenger on the boat.

# 173 Possession of regulated fish obtained from particular persons

A person may possess a regulated fish if—

- (a) the fish has been cultivated in a way that was authorised under the Planning Act; or
- (b) the fish has been sold by another person who was authorised to sell the fish.

## 174 Possession of fish for display in aquarium

A person may possess a regulated fish if the fish has been bred for display in an aquarium.

#### 175 Possession of mollusc shells for collection

A person may possess a mollusc shell if each of the following apply—

- (a) the person did not take the shell for trade or commerce;
- (b) if the person took the mollusc in the shell, the person did not take the mollusc for trade or commerce:
- (c) the shell is—
  - (i) cleaned and preserved; and
  - (ii) kept in a collection.

## **Chapter 4** Other fisheries declarations

# Part 1 Regulated fishing apparatus declarations

## Division 1 Preliminary

#### 176 Operation of pt 1

- (1) This part provides for particular regulated fishing apparatus declarations under sections 37(3) and 42 of the Act.
- (2) The fishing apparatus mentioned in divisions 2 to 4 is—
  - (a) declared to be regulated fishing apparatus; and
  - (b) regulated in the way stated for the apparatus in divisions 2 to 4.
- (3) For subsection (2)(b), a regulated fishing apparatus declaration applies to a person to whom it is stated to apply in the way it is stated to apply.
- (4) Division 5 provides generally for exceptions to regulated fishing apparatus declarations under this chapter or a management plan.

## 177 Relationship with regulated waters declarations

- (1) This section applies if an activity—
  - (a) is not prohibited under a regulated fishing apparatus declaration; and
  - (b) would, if it were carried out in regulated waters, contravene a regulated waters declaration.
- (2) To remove any doubt, it is declared that the carrying out of the activity is still a contravention of the regulated waters declaration.

## Division 2 Declarations applying generally

#### 178 Regulation of commercial fishing apparatus

- (1) A person must not buy, sell, possess or use commercial fishing apparatus unless—
  - (a) the person holds an authority that authorises the purchase, sale, possession or use of the apparatus; or
  - (b) under this regulation or a management plan, the person is authorised to buy, sell, possess or use the apparatus.
- (2) Despite subsection (1), an Aborigine or Torres Strait Islander may possess, but not use, a commercial fishing net without an authority if—
  - (a) the net has a mesh size of at least 50mm but no more than 215mm; and
  - (b) the net is no longer than 80m.
- (3) A person must not sell commercial fishing apparatus to a person who is not authorised to buy the apparatus under an authority, this regulation or a management plan.

## 179 Using nets—general

- (1) A person must not do any of the following things—
  - (a) join 2 or more nets;
  - (b) allow nets to overlap;
  - (c) set nets less than 1m apart;
  - (d) place a thing or do something else between 2 nets to stop fish escaping.
- (2) However, subsection (1) does not apply if doing the thing is otherwise authorised under this regulation or a management plan.

#### 180 Prohibition of possession or use of purse seine nets

A person must not do the following in Queensland waters—

- (a) possess a purse seine net;
- (b) use a purse seine net to take fish.

#### Division 3 Declarations for trade or commerce

#### 181 Using nets in a commercial fishery

(1) A person using a net in a fishery area of a commercial fishery must not, without a reasonable excuse, do anything that effectively reduces the mesh size of the net below the minimum size stated for the net in this regulation or a management plan.

Examples of doing something that effectively reduces a net's mesh size—covering a net or overlapping nets

(2) However, subsection (1) does not apply if doing something that effectively reduces a net's mesh size is otherwise authorised under this regulation or a management plan.

## Division 4 Declarations for recreational fishers

# Subdivision 1 Regulation of particular fishing apparatus in non-tidal waters

## 182 Application of sdiv 1

This subdivision applies to a recreational fisher for taking fish in non-tidal waters.

## 183 Prohibition of use of particular nets

A recreational fisher must not use a cast net or seine net.

### 184 Scoop nets

A recreational fisher may use a scoop net only if the net—

- (a) is no more than 1m in all its dimensions; and
- (b) has a mesh size of no more than 25mm and a handle or shaft no longer than 2.5m.

#### 185 Canister traps

A recreational fisher may use a canister trap only if—

- (a) the trap—
  - (i) is open at 1 end; and
  - (ii) has a diameter at its open end of no more than 50cm; and
  - (iii) is no longer than 60cm; and
- (b) the trap's diameter, width or height, measured anywhere along its length, is no more than the diameter, width or height of its open end; and
- (c) if the trap does not have a mesh made of rigid material, the size of its mesh is no more than 25mm.

## 185A Collapsible traps

A recreational fisher may use a collapsible trap.

#### 185B Dillies

A recreational fisher may use a dilly only if the dilly has—

- (a) a diameter of no more than 125cm; and
- (b) a mesh size of no more than 25mm.

## 185C Funnel traps

A recreational fisher may use a funnel trap only if—

- (a) the trap—
  - (i) has no more than 4 entrances; and
  - (ii) is no longer than 70cm, no wider than 50cm and no higher than 50cm; and
- (b) the trap's entrance—
  - (i) is made of rigid material; and
  - (ii) is no more than 10cm in all its dimensions; and
- (c) if the trap does not have a mesh made of rigid material, the size of its mesh is no more than 25mm.

#### 185D Round traps

A recreational fisher may use a round trap only if—

- (a) the trap—
  - (i) has no more than 4 entrances; and
  - (ii) has a diameter of no more than 70cm; and
  - (iii) is no higher than 50cm; and
- (b) no entrance of the trap has a diameter, height or width of more than 10cm; and
- (c) if the trap does not have a mesh made of rigid material, the size of its mesh is no more than 25mm.

## 185E Freshwater traps

- (1) A recreational fisher may use a canister trap, collapsible trap, dilly, funnel trap or round trap (each of which is a *freshwater trap*) only if the fisher uses the trap for taking freshwater fish in compliance with subsections (2) to (5).
- (2) The fisher must not use more than a total of 4 freshwater traps, including any combination of freshwater traps, to take freshwater fish.
- (3) Also, the fisher must ensure—

- (a) a tag, on which is written the surname and address of the owner of the freshwater trap, is attached to the trap; and
- (b) while the trap is being used, it is attached to—
  - (i) something that is stationary above the surface of the water; or
  - (ii) a float that complies with subsection (4).
- (4) The float must—
  - (a) be light coloured and clearly visible on the surface of the water; and
  - (b) be at least 15cm in all its dimensions; and
  - (c) have written on it the surname of the owner of the freshwater trap to which it is attached.
- (5) However, subsection (4)(b) does not apply if the float is a 2L or 3L plastic milk container.

## 185F Fishing lines and hooks

(1) This section does not apply to the use of a fishing line or set line in waters, other than waters of a waterway, on privately owned land.

Example of waters to which the section does not apply—
a pond or dam, that is not part of a waterway, on private land

- (2) A recreational fisher must not—
  - (a) at any one time, use more than—
    - (i) 6 fishing lines; or
    - (ii) 6 set lines; or
    - (iii) 6 lines consisting of any combination of fishing lines or set lines; or
  - (b) set a fishing line as a cross-line.
- (3) Also, the fisher must not attach more than 1 hook or lure to a fishing line or set line the fisher is using.

- (4) If the fisher is using a set line—
  - (a) the fisher must not be more than 200m from the line; and
  - (b) a tag, on which is written the surname and address of the owner of the line, must be attached to the line.

# Subdivision 2 Regulation of particular fishing apparatus in tidal waters

### 186 Application of sdiv 2

This subdivision applies to a recreational fisher for taking fish in tidal waters or on tidal land.

### 187 Prohibition of use of particular traps

A recreational fisher must not use a canister trap, funnel trap or a round trap.

#### 187A Cast nets

A recreational fisher may use a cast net only if the net—

- (a) is no longer than 3.7m; and
- (b) has a mesh size of no more than 28mm.

## 187B Scoop nets

A recreational fisher may use a scoop net only if the net—

- (a) is no more than 2m in any dimension; and
- (b) has a mesh size of at least 25mm and a handle or shaft no longer than 2.5m.

#### 187C Seine nets

A recreational fisher may use a seine net only if—

- (a) the net—
  - (i) is no longer than 16m; and
  - (ii) has a mesh size of no more than 28mm; and
  - (iii) does not contain a pocket; and
  - (iv) is not fixed; and
- (b) the net's drop is no more than 3m.

#### 188 Using crab apparatus

- (1) A recreational fisher may use a crab pot, collapsible trap or dilly (each of which is an item of *crab apparatus*) only if the fisher uses the crab apparatus for taking a crab in compliance with—
  - (a) subsections (2) to (4); and
  - (b) subsection (5), if applicable.
- (2) The recreational fisher must not use more than a total of 4 items of crab apparatus, including any combination of items of crab apparatus, to take crabs.
- (3) Also, the recreational fisher must ensure that—
  - (a) a tag, on which is written the surname and address of the owner of the crab apparatus, is attached to the apparatus; and
  - (b) the crab apparatus is attached by a rope to either—
    - (i) a float complying with subsection (4); or
    - (ii) a fixed object above the high water mark, including for example, a jetty or tree; and
  - (c) if the crab apparatus is attached to a fixed object under paragraph (b)(ii)—a tag, on which is written the

surname of the owner of the apparatus, is attached to the part of the rope above the high water mark.

- (4) For subsection (3)(b)(i), the float must—
  - (a) be light coloured and clearly visible on the surface of the water; and
  - (b) be at least 15cm in all its dimensions; and
  - (c) have written on it the surname of the owner of the crab apparatus to which it is attached.
- (5) Also, if the recreational fisher is using a collapsible trap for taking spanner crabs, the collapsible trap must—
  - (a) be made of rigid material; and
  - (b) have at least 1 collapsible side.

#### 189 Using fishing lines and hooks

- (1) A recreational fisher must not use more than 3 fishing lines at a time.
- (2) Also, the fisher must not attach more than a total of 6 hooks or lures to the fishing lines the fisher is using.

Example—

A recreational fisher might use—

- (a) 1 fishing line with 6 hooks attached; or
- (b) 2 fishing lines each with 1 lure attached and another fishing line with 4 hooks attached.
- (3) A recreational fisher must not use a set line.
- (4) If a recreational fisher is taking fish in the Gulf of Carpentaria waters that are tidal waters, the fisher must not use a fishing line with a mechanically operated reel.

## 190 Using hand-held forks

A recreational fisher may use a hand-held fork only for taking worms.

#### 191 Using hand pumps

A recreational fisher may use a hand pump only for taking yabbies.

#### 192 Using shell dredges

- (1) A recreational fisher may use a shell dredge only—
  - (a) for taking a permitted mollusc; and
  - (b) if the shell dredge has—
    - (i) a mouth no wider than 0.6m; and
    - (ii) teeth, prongs or tines no longer than 75mm.
- (2) In this section—

*permitted mollusc* means a mollusc other than a green snail, oyster, pearl oyster, scallop or trochus.

## 194 Using spears or spear guns

A recreational fisher may use a spear or a spear gun.

Note—

See schedule 11, part 2, definition recreational fishing apparatus, paragraphs (o) and (p).

## Division 5 General exception

## 195 Person may carry out prohibited activity under permit

- (1) This section applies despite divisions 2 to 4.
- (2) A person may carry out an activity that is prohibited under divisions 2 to 4 or a management plan if the person carries out the activity under a permit.

# Part 2 Regulated fishing method declarations

## Division 1 Preliminary

#### 196 Operation of pt 2

- (1) This part provides for regulated fishing method declarations under sections 37(4) and 42 of the Act.
- (2) Each fishing method mentioned in division 2 is—
  - (a) declared to be a regulated fishing method; and
  - (b) regulated in the way stated in division 2.
- (3) For subsection (2)(b), a regulated fishing method declaration applies to a person to whom it is stated to apply in the way it is stated to apply.
- (4) Division 3 provides generally for exceptions to regulated fishing method declarations.

## Division 2 Declarations applying generally

## 197 Taking fish using fishing apparatus

- (1) This section applies to a person using fishing apparatus for—
  - (a) taking regulated fish unintentionally; or
  - (b) taking other fish the person does not intend to keep.
- (2) The person must immediately release the fish into water deep enough to allow the fish to escape.
- (3) The person must not allow a part of the apparatus containing a regulated fish to be out of the water other than to immediately remove the fish from the apparatus.

(4) Subsections (2) and (3) do not apply if the person has a reasonable excuse.

#### 198 Particular fishing methods prohibited

- (1) A person must not take fish in any of the following ways—
  - (a) by jagging or foul-hooking;
  - (b) using underwater breathing apparatus, other than a snorkel;
  - (c) using a crab hook;
  - (d) using fishing apparatus across a waterway or navigation channel in a way that makes more than half of its width impassable to a boat or fish.
- (2) In this section—

*crab hook* means a hook, other than a baited hook, used for impaling or extracting crabs.

*jagging* or *foul-hooking* means using a device consisting of a hook or a collection of hooks that is used, other than with a lure or bait, for taking fish.

# Division 3 Declarations applying to recreational fishers

## 199 Taking regulated coral reef fin fish

A recreational fisher must not take a regulated coral reef fin fish other than by using—

- (a) a hand or mechanically operated fishing line; or
- (b) a fishing rod with a hand or mechanically operated reel; or
- (c) a hand-held spear or spear gun.

## Division 4 General exception

#### 200 Person may carry out prohibited activity under permit

- (1) This section applies despite divisions 2 and 3.
- (2) A person may carry out an activity that is prohibited under division 2 or 3 if the person—
  - (a) carries out the activity under a permit; or
  - (b) is otherwise authorised to carry out the activity under this regulation or a management plan.

## **Chapter 5** Authorities

## Part 1 Preliminary

## 201 Simplified outline of ch 5

In outline, this chapter provides for authorities and related matters as follows—

- (a) part 2 describes particular types of authorities that may be issued and sets out provisions applying generally to authorities and to more than 1 type of authority;
- (b) parts 3 to 5 provide generally for particular types of authorities, other than authorities relating to commercial fishing;
- (c) part 6 provides generally for authorities relating to commercial fishing;
- (d) parts 7 to 9 provide for particular authorities relating to commercial fishing.

# Part 2 General provisions about authorities

## Division 1 Types of authorities

#### Subdivision 1 Prescribed authorities

#### 202 Purpose of sdiv 1

This subdivision prescribes particular authorities that the chief executive may issue under the Act.

Notes—

1 Authority is defined in the schedule of the Act as follows—

'authority means—

- (a) a licence, permit, resource allocation authority or other authority issued, and in force, under this Act; or
- (b) a quota in force under this Act.'
- 2 Under section 49(1) of the Act authorities may also be prescribed under a management plan.

## 203 Types of authorities

The types of authorities the chief executive may issue, other than a quota, are the following—

(a) resource allocation authorities;

Note-

Part 3 provides for matters relating to the issue of, and authorisation under, resource allocation authorities.

- (b) permits;
- (c) licences.

#### 204 Types of permits

The types of permit the chief executive may issue are the following—

- (a) developmental fishing permits;
- (b) indigenous fishing permits;
- (c) stocked impoundment permits;
- (d) permits (*general fisheries permits*) for activities—
  - (i) other than activities that may be carried out under another type of authority; and
  - (ii) that would otherwise be unlawful under this regulation or a management plan.

Note-

Part 4 provides for matters relating to the issue of, and authorisation under, particular permits.

## 205 Types of licences

The types of licence the chief executive may issue are the following—

- (a) a carrier boat licence;
- (b) a charter fishing licence;
- (c) a commercial fisher licence;
- (d) a commercial fishing boat licence;
- (e) a commercial harvest fishery licence.

Note-

Part 5 provides for matters relating to licences mentioned in paragraphs (a) and (b) and parts 6 to 9 provide for matters relating to the licences mentioned in paragraphs (c) to (e).

#### Subdivision 2 Other authorities

#### 206 Types of quota authorities under regulation

- (1) Chapter 10, parts 2 to 6, provide for the quota authority, SM units.
- (2) Chapter 11, part 1A, division 7 provides for the quota authority, ITQ units.

### 207 Types of quota authorities under management plans

The following types of quota authorities are provided for under the management plans as follows—

- (a) T1 effort units and T2 effort units—under the East Coast Trawl Plan;
- (b) CT line units, OS line units and RTE line units—under the Coral Reef Plan.

## Division 2 Authorisations under authorities

## 208 Authorisations subject to regulation, management plans and authorities

- (1) This section applies if an activity is authorised to be carried out under an authority under—
  - (a) a provision in—
    - (i) parts 3 to 9; or
    - (ii) chapter 6, part 5; or
    - (iii) chapters 7 to 11; or
  - (b) a management plan; or
  - (c) the authority itself.

(2) The carrying out of the activity is subject to any relevant prohibitions or restrictions under this regulation, a management plan or the authority itself.

Examples of relevant restrictions—

- restrictions under fisheries declarations under chapter 2, 3 or 4
- conditions applying generally to licences with fishery symbols under chapter 6, part 6

### 209 Authority holder only requires 1 authority for an activity

- (1) This section applies to the holder of an authority if the authority authorises an activity for which another authority may be issued under this regulation or a management plan.
- (2) The holder of the authority does not require another authority for the activity.

## Division 3 Register of authorities

## 210 Particulars to be contained in register—Act, s 73

- (1) For section 73(2) of the Act, the register must contain the following particulars about each authority issued by the chief executive—
  - (a) the type, category and number of the authority;
  - (b) the fishery symbols, if any, written on the authority;
  - (c) the authority holder's full name;
  - (d) the holder's postal address;
  - (e) other relevant particulars about each boat identified in the authority;
  - (f) third party interests in the authority, if any, notified to the chief executive;
  - (g) for all quota authorities of the same type held by the same person—

- (i) the person's name; and
- (ii) the number of authorities held by the person; and
- (iii) if conditions have been imposed on any of the authorities—the conditions; and
- (iv) if any of the authorities are suspended—the number of the authorities and the period of the suspension;
- (h) for an 'M2' licence under the East Coast Trawl Plan—
  - (i) the boat mark for the boat identified in the licence; and
  - (ii) the boat's hull units, beam, depth and length worked out under that plan; and
  - (iii) the boat's main engine power in maximum continuous brake kW;
- (i) if the authority holder is required under this regulation or a management plan to install VMS equipment on a boat identified in the authority—
  - (i) a description of the VMS equipment installed on the boat; and
  - (ii) the name and address of the person who installed the equipment.

## 211 Holder to notify chief executive of particular changes—Act, s 73

For section 73(3) of the Act, an authority holder must give the chief executive written particulars of any of the following changes in circumstances—

- (a) a change of the holder's name;
- (b) if the holder is an individual—a change of the holder's residential, business or postal address;
- (c) if the holder is a corporation—

- (i) a change of the address of the holder's registered office; or
- (ii) a change of the address of the holder's office, if any, in the State; or
- (iii) a person becoming, or ceasing to be, an executive officer of the holder;
- (d) a change in a third party interest in the authority notified to the chief executive;
- (e) a change in details contained in the register about a boat identified in the authority.

### Division 4 Other matters

#### 212 Authorities that continue after holder's death—Act, s 70C

The following authorities are prescribed for section 70C(1) of the Act—

- (a) a charter fishing licence;
- (b) a commercial fishing boat licence;
- (c) a commercial harvest fishery licence;
- (d) an effort unit;
- (e) an ITQ unit;
- (f) a line unit;
- (g) a resource allocation authority;
- (h) an SM unit.

## 213 Authorities in which inspectors may have an interest

An inspector may hold or have an interest in an authority for—

- (a) conducting research or training about fisheries resources, fishing apparatus or commercial fishing boats; or
- (b) taking or possessing fish for stocking waters; or
- (c) releasing fish; or
- (d) taking fish from a stocked impoundment by using a fishing line or a set line.

## Part 3 Resource allocation authorities

## Division 1 Preliminary

## 214 Meaning of *prescribed development purpose* for declared fish habitat area

A *prescribed development purpose* for a declared fish habitat area, means any of the following in, or directly affecting, the area—

(a) restoring the fish habitat or natural processes;

Examples—

- reinstating tidal profiles for allowing restoration of marine plant communities
- restoring tidal flows and inundation patterns
- (b) managing fisheries resources or fish habitat;

Example—

constructing a boardwalk for public access within a declared fish habitat area for preventing uncontrolled disturbance of the habitat

- (c) researching, including monitoring, or educating;
- (d) ensuring public health or safety;

(e) providing public infrastructure to facilitate fishing;

Examples of public infrastructure—

a boat ramp or jetty for public use

- (f) providing subterranean public infrastructure if the chief executive is satisfied the surface of the area can be restored, after the completion of the relevant works or activity, to its condition before the performance of the works or activity;
- (g) constructing a temporary structure;
- (h) maintaining a structure that was constructed before the area was declared to be a fish habitat area under the Act;
- (i) maintaining a structure, other than a structure mentioned in paragraph (h), that has been lawfully constructed;
- (j) for a part of the area that is a management B area—
  - (i) constructing a permanent structure on tidal land or within the area; or
  - (ii) depositing material for beach replenishment in the area.

# Division 2 Issue of and authorisation under resource allocation authorities

## 215 Restriction on issue of particular resource allocation authorities

- (1) The chief executive may issue a resource allocation authority for a prescribed declared fish habitat area development only if the chief executive is satisfied the development is for a prescribed development purpose for the declared fish habitat area to which the development relates.
- (2) Also, before deciding whether to issue the authority, the chief executive must have regard to the following for the declared fish habitat area to which the development relates—

- (a) the effect of the development on the maintenance of the community use of the area, in particular, in relation to fishing activities;
- (b) for a part of the area that is a management A area—the effect of the development on the maintenance of the natural condition of fish habitats and natural processes in the area;
- (c) for a part of the area that is a management B area—the effect of the development on the maintenance of the current fish habitat values and functions of the area.

### 216 Authorisation under resource allocation authority

- (1) A resource allocation authority holder may do any of the following under the authority—
  - (a) for an authority relating to prescribed declared fish habitat area development or development mentioned in the Planning Regulation, schedule 3, part 2, table 1, item 3(d) or table 4, item 3(d) or (e)—interfere with the declared fish habitat area mentioned in the authority;
  - (b) for an authority relating to prescribed aquaculture development—interfere with the fish habitat in the Queensland waters or on the unallocated tidal land mentioned in the authority;
  - (c) for an authority relating to development mentioned in the Planning Regulation, schedule 3, part 2, table 4, item 4(a)—collect dead marine wood for trade or commerce from the unallocated State land mentioned in the authority;
- (2) However, the holder may do an act mentioned in subsection (1) only if—
  - (a) the holder does the act in relation to the development to which the authority relates; and
  - (b) the development is carried out in a way that is authorised under the Planning Act.

## Part 4 Permits

## Division 1 Restrictions on issue of particular permits

## 217 Prohibition on issue of permit for possessing or using purse seine net

The chief executive can not issue a permit allowing any of the following—

- (a) possessing a purse seine net;
- (b) using a purse seine net to take fish;
- (c) possessing fish taken in contravention of paragraph (b).

## 218 Restriction on issue of permit for taking or possessing maray or Australian sardine

- (1) The chief executive can not issue a permit allowing the taking or possession of maray or Australian sardines for trade or commerce.
- (2) However, subsection (1) does not apply if—
  - (a) the permit allows the taking or possession of maray or Australian sardines for only 1 of the following—
    - (i) to use as bait for fishing under a commercial fishing boat licence or commercial fisher licence held by the person applying for the permit;
    - (ii) to use as food for display fish;
    - (iii) for research; or
  - (b) the permit is a replacement permit issued under section 71 of the Act.

## Division 2 Authorisations under particular permits

### 219 Developmental fishing permit

A person who holds a developmental fishing permit and anyone else identified in the permit may do any of the following under the permit—

- (a) assess the commercial viability of a fishing activity, fishing apparatus or boat for a fishery, other than a commercial fishery, identified in the permit;
- (b) buy, use or possess fishing apparatus to carry out the assessment:
- (c) take, possess and process fish taken for carrying out the assessment;
- (d) sell the fish.

## 220 Indigenous fishing permit

An person who holds an indigenous fishing permit and anyone else identified in the permit may do any of the following under the permit—

- (a) assess the commercial viability of a fishing activity proposed to be carried out, or fishing apparatus or a boat proposed to be used, by an indigenous person or a community of indigenous persons in a commercial fishery identified in the permit;
- (b) buy, use or possess fishing apparatus to carry out the assessment;
- (c) take, possess and process fish taken for carrying out the assessment;
- (d) sell the fish.

## 220A Stocked impoundment permit

A person who holds a stocked impoundment permit may take freshwater fish using a fishing line or set line from a prescribed stocked impoundment.

## Division 3 Conditions under particular permits

## 220B General fisheries permit for release of nonindigenous fisheries resources into nontidal waters

- (1) This section applies to a general fisheries permit authorising the release of nonindigenous fisheries resources into non-tidal waters.
- (2) It is a condition of the permit that a person acting under the permit must not release the fisheries resources into the waters of the river basins mentioned in schedule 10B.

## Part 5 Licences, other than licences for commercial fishing

## Division 1 Carrier boat licence

## 222A Restriction on issue of licence for commercial spanner crab fishery (managed area A)

- (1) The chief executive must not issue a carrier boat licence that allows the use of a boat in the fishery area for the commercial spanner crab fishery (managed area A).
- (2) However, the chief executive may issue a replacement for a licence mentioned in subsection (1).

Note-

See chapter 11, part 1A (Commercial spanner crab fishery (managed area A) ('C2')), section 600C (Fishery area).

## 222B Restriction on issue of licence for commercial spanner crab fishery (managed area B)

The chief executive must not issue a carrier boat licence to carry spanner crabs taken in the fishery area for the commercial spanner crab fishery (managed area B) for—

- (a) a primary boat identified in a commercial fishing boat licence on which the fishery symbol 'C3' is written; or
- (b) a tender boat for a primary boat mentioned in paragraph (a).

Note-

See chapter 11, part 1B (Commercial spanner crab fishery (managed area B) ('C3')), section 600Z (Fishery area).

#### 223 Authorisation under carrier boat licence

A person who holds a carrier boat licence may under the licence—

- (a) use the boat identified in the licence to carry fish taken for trade or commerce by—
  - (i) a commercial fisher or assistant fisher; or
  - (ii) someone else who, under this regulation or a management plan, is authorised to take fish for trade or commerce under another authority; or
- (b) authorise someone else to use the boat in the way mentioned in paragraph (a).

## Division 2 Charter fishing licence

### 224 Authorisation under charter fishing licence

A person who holds a charter fishing licence may under the licence—

- (a) conduct charter fishing trips in offshore waters; or
- (b) authorise someone else to conduct charter fishing trips in offshore waters.

### 225 Condition of charter fishing licence

It is a condition of a charter fishing licence that a person who conducts a charter fishing trip under the licence must not take, or allow someone else to take, maray or Australian sardines during the trip unless—

- (a) the maray or Australian sardines are taken to use as bait for fishing during the trip; and
- (b) the taking complies with chapter 4, part 1, division 4.

# Part 6 General provisions about authorities for commercial fishing

## Division 1 Authorities for sale of fisheries resources

## 226 Conditions of authority

(1) This section prescribes conditions for an authority that authorises a person to sell fisheries resources.

- (3) Subsection (4) applies if—
  - (a) a fishery symbol is written on the authority; and
  - (b) a fishery provision about a commercial fishery identified by the fishery symbol states the way in which fisheries resources may be sold.
- (4) A person may sell fisheries resources under the authority only in the way stated in the fishery provision.
- (5) This section does not limit another provision of this regulation or a management plan applying to the sale of fisheries resources by the authority holder or another person acting under the authority.

### Division 2 Conditions about boat marks

## 227 Application of div 2

This division applies to an authority that authorises the use of a boat (an *authorised boat*) if—

- (a) the authority states a sequence of letters or numbers for the boat; or
- (b) the chief executive has given the authority holder a written notice (a *boat mark notice*) stating a sequence of letters or numbers for the boat.

### 228 Reference to a boat mark for an authorised boat

A reference to a *boat mark* for an authorised boat used under an authority is a reference to—

(a) if the authorised boat is a primary boat or another boat identified in the authority—the sequence of letters or

- numbers for the boat stated in the authority or boat mark notice issued for the boat; or
- (b) if the authorised boat is a tender boat or another boat not identified in the authority—the sequence of letters or numbers for the boat stated in the authority or boat mark notice, followed by—
  - (i) a dash; and
  - (ii) a number, chosen by the authority holder, that is not the same as the number for any other authorised boat of a type mentioned in this paragraph that is used under the authority.

### 229 Requirements for placing boat mark on authorised boat

- (1) It is a condition of the authority that the authority holder must ensure the boat mark for the authorised boat is placed on the boat in a way that complies with subsections (2) to (7).
- (2) The boat mark must be written in black on a yellow background.
- (3) If the boat has a length of less than 10m—
  - (a) each letter or number in the boat mark must have a height of at least 20cm; and
  - (b) each stroke or serif of the letter or number must have a width of at least 2cm but no more than 2.5cm.
- (4) If the boat has a length of 10m or more but less than 25m—
  - (a) each letter or number in the boat mark must have a height of at least 30cm; and
  - (b) each stroke or serif of the letter or number must have a width of at least 3.5cm but no more than 4cm.
- (5) If the boat has a length of 25m or more—
  - (a) each letter or number in the boat mark must have a height of at least 45cm; and

- (6) The boat mark must be placed on—
  - (a) each side of the boat's hull; and
  - (b) the following place—
    - (i) if the boat has a deck or shelter at its front—the deck or shelter or an enclosed cabin or wheelhouse on the deck;
    - (ii) if the boat does not have a deck or shelter at its front—a flat surface on the boat.
- (7) The boat mark must not—
  - (a) be placed below the water line of the boat; or
  - (b) otherwise be obscured from view.

### 230 Authorised boat must not be used without boat mark

It is also a condition of the authority that a person in control of an authorised boat must not use the boat, or allow it to be used, to take fish for trade or commerce, unless a boat mark for the boat has been placed, and remains, on the boat in compliance with section 229.

## 231 Requirement to remove boat mark

- (1) It is a condition of the authority that the holder must remove the boat mark from an authorised boat if—
  - (a) the boat is replaced; or
  - (b) the authority expires; or
  - (c) the authority is surrendered or cancelled.
- (2) This section applies whether or not the boat mark has been placed on the boat, or allowed to remain on the boat, in a way that complies with section 229.
- (3) In this section—

**holder**, of an authority that has expired, or has been surrendered or cancelled, means the person who held the authority immediately before the expiry, surrender or cancellation.

## Part 7 Commercial fisher licence

## Division 1 Authorisation—general

### 232 Authorisation—commercial fisher

A person who holds a commercial fisher licence may do any of the following under the licence—

- (a) buy commercial fishing apparatus;
- (b) possess commercial fishing apparatus;
- (c) use commercial fishing apparatus, but only while using a commercial fishing boat under a commercial fishing boat licence on which is written a fishery symbol authorising the use of the apparatus;
- (d) take fish for trade or commerce, but only while using a commercial fishing boat under a commercial fishing boat licence;
- (e) possess the fish;
- (f) sell the fish;
- (g) process the fish.

#### 233 Authorisation—assistant fisher

(1) Subject to subsections (2) to (4), a person who holds a commercial fisher licence may authorise someone else (an

assistant fisher) to do a thing under the licence that the commercial fisher may do under section 232.

Note—

For the fishery under the East Coast Trawl Plan there are restrictions on what an assistant fisher may do. See section 33 (Assistant fishers) of that plan.

- (2) An assistant fisher may do a thing mentioned in section section 232(b) to (d) under a commercial fisher licence only if the assistant fisher is acting under direction of the commercial fisher.
- (3) An assistant fisher may do a thing mentioned in section 232(e) to (g) under a commercial fisher licence on a boat only if the assistant fisher is acting under direction of the commercial fisher.
- (4) An assistant fisher may do a thing mentioned in section 232(a), (e), (f) or (g) under a commercial fisher licence, other than on a boat, only if the assistant fisher complies with the commercial fisher's instructions.

## Division 2 Authorisation—fishing priority

## Subdivision 1 Preliminary

#### 234 Definitions for div 2

In this division—

ocean beach fishery flag, for an ocean beach net area, means a flag that—

- (a) is orange; and
- (b) has an area of at least1m<sup>2</sup>; and
- (c) has the following written on it—
  - (i) the boat mark for the boat being used to take fish in the ocean beach net area; and

(ii) the words 'fishing priority'.

ocean beach net area means an area of an ocean beach fishery that is—

- (a) identified by 2 ocean beach fishery flags placed—
  - (i) no more than 1km apart; and
  - (ii) along, and as near as possible to, the water's edge; and
- (b) within the boundary formed by the following lines—
  - (i) a straight line, at right angles to a straight line between the ocean beach fishery flags, extending from the point that is 500m seaward of 1 of the flags (the *first flag*) to the point that is 500m landward of the first flag;
  - (ii) another straight line, at right angles to the straight line between the flags, extending from the point that is 500m seaward of the other flag (the **second flag**) to the point that is 500m landward of the second flag;
  - (iii) a straight line joining the landward ends of the lines mentioned in subparagraphs (i) and (ii);
  - (iv) a straight line joining the seaward ends of the lines mentioned in subparagraphs (i) and (ii).

## 235 Meaning of ready to fish

A commercial fisher is *ready to fish* with a net in a fishery area of a commercial fishery if—

- (a) the fisher has, in the area—
  - (i) a commercial fishing boat that can be used to take fish in the area under a commercial fishing boat licence; and
  - (ii) at least the minimum number of assistant fishers required to take fish in the area; and

(b) there is, on the boat, a net authorised to be used to take fish in the area of the fishery.

## Subdivision 2 Fishing priorities

### 236 Fishing priority—ocean beach fisheries

- (1) This section applies—
  - (a) to each commercial fisher acting under a commercial fishing boat licence with the fishery symbols 'K1', 'K2', 'K3', 'K4', 'K5', 'K6', 'K7' or 'K8' written on it; and
  - (b) for using a net in an ocean beach net area for which the licence is issued.
- (2) Each of the fishers is authorised under the commercial fishing boat licence to use a net in the ocean beach net area in the order in which the fishers are ready to fish with the nets in the area.

## 237 Fishing priority—other commercial fisheries

- (1) This section applies—
  - (a) to each commercial fisher acting under a commercial fishing boat licence; and
  - (b) for using a net in a commercial fishery, other than an ocean beach fishery, for which the licence is issued.
- (2) Each of the fishers is authorised under the commercial fishing boat licence to use a net in the commercial fishery—
  - (a) in an area around the fisher's boat within a radius equal to the length of a net the fisher is authorised to use in the fishery; and
  - (b) in the order in which the fishers are ready to fish with the nets in the area.

## 238 Duration of fishing priority

An authorisation for a commercial fisher to use nets in an area of a commercial fishery under section 236 or 237 continues—

- (a) for no more than 6 hours from when the fisher is ready to fish with a net in the area; and
- (b) only while the fisher is ready to fish with a net in the area.

#### 239 Joint fishers taken to be 1 fisher

If 2 or more commercial fishers mentioned in section 236 or 237 jointly use nets, they are taken to be 1 commercial fisher.

## Subdivision 3 Offences relating to fishing priorities

## 240 Interfering with ocean beach fishery flag

- (1) This section applies if a commercial fisher or an assistant fisher acting under a commercial fishing boat licence has placed an ocean beach fishery flag for identifying an ocean beach net area under section 234, definition *ocean beach net area*, paragraph (a).
- (2) A person, other than the commercial fisher or assistant fisher, must not remove, or otherwise interfere with, the ocean beach fishery flag.

Maximum penalty—20 penalty units.

## 241 Obstructing exercise of a fishing priority

A person must not obstruct a commercial fisher in exercising a fishing priority under this division, unless the person has a reasonable excuse.

Maximum penalty—20 penalty units.

### Division 3 Conditions

#### 242 General conditions of a commercial fisher licence

(1) This section prescribes general conditions to which a commercial fisher licence is subject.

Note—

Chapter 10, part 3 (Conditions for SM units) also prescribes conditions for a commercial fisher licence if the holder is acting under SM units held by another person.

- (2) A commercial fisher must not act, or direct an assistant fisher to act, in the same commercial fishery under more than 1 commercial fishing boat licence at the same time.
- (3) Subsection (4) applies to a commercial fisher using a commercial fishing boat under a commercial fishing boat licence if the holder of the commercial fishing boat licence is required under this regulation or a management plan to comply with VMS equipment requirements for VMS equipment on the boat.
- (4) The commercial fisher must comply with the VMS equipment requirements.

## Division 4 Other matters

#### 243 Commercial fisher licence not transferable

A commercial fisher licence is not transferable.

## Part 8 Commercial fishing boat licence

### Division 1 Issue

### 244 Restriction on issue of commercial fishing boat licences

The chief executive may issue a commercial fishing boat licence that identifies a primary boat only if the boat is not already identified in a commercial fishing boat licence.

## 245 Requirement to decide number of tender boats for commercial fishing boat licences

- (1) This section applies if the chief executive decides to issue a commercial fishing boat licence.
- (2) Before issuing the licence, the chief executive must decide the number (the *authorised number*) of tender boats that are, for section 246, authorised for use under each fishery symbol to be written on the licence.
- (3) Without limiting subsection (2), the chief executive may decide that—
  - (a) no tender boats are authorised; or
  - (b) an unlimited number of tender boats are authorised.
- (4) Despite subsections (2) and (3), if the fishery symbol 'L2' or 'L3' is to be written on a commercial fishing boat licence, the authorised number of tender boats can not be more than the following—
  - (a) under the fishery symbol 'L2'—4;
  - (b) under the fishery symbol 'L3'—1.
- (5) If the chief executive decides that no tender boats or a particular number of tender boats are to be authorised for use under a fishery symbol to be written on a licence, the licence

- must state the authorised number of tender boats, in brackets, immediately after the fishery symbol.
- (6) If the chief executive decides that an unlimited number of tender boats are to be authorised for use under a fishery symbol to be written on a licence, the licence can not have any brackets or numbers in brackets written immediately after the fishery symbol.

### Division 2 Authorisation

### 246 Authorisation under a commercial fishing boat licence

- (1) A person who holds a commercial fishing boat licence may do any of the following under the licence—
  - (a) allow the primary commercial fishing boat identified in the licence to be used to take fish for trade or commerce in a commercial fishery identified in the licence;
  - (b) for any single commercial fishery identified in the licence, allow to be used, at the same time, to take fish for trade or commerce, no more than the authorised number of tender boats under the fishery symbol for the fishery;
  - (c) allow a tender boat mentioned in paragraph (b) to be used as if it were the primary boat if—
    - (i) the primary boat is not also being used to take fish for trade or commerce; and
    - (ii) the licence is kept on the tender boat while it is being used as the primary boat;
  - (d) allow a boat mentioned in this subsection to be used to carry fish taken under this subsection if the fish have been lawfully taken in a commercial fishery;
  - (e) sell fish taken under this subsection;
  - (f) process fish taken under this subsection;

- (g) authorise someone else to do any thing the licence holder may do under paragraphs (a) to (f).
- (2) For subsection (1)(a) and (b), a commercial fishery is identified in the licence only if the fishery symbol for the fishery is written on the licence.
- (3) For subsection (1)(c), the primary boat is not being used to take fish for trade or commerce only because there is fishing apparatus or fish on the boat.
- (4) While a tender boat is being used under subsection (1)(c), the provisions of this regulation and any relevant management plan apply to the boat as if it were a primary boat.
- (5) Despite subsection (4), the licence holder need not comply with a VMS equipment requirement for a tender boat being used as the primary boat under subsection (1)(c) if—
  - (a) the VMS equipment requirement for the primary boat is complied with; and
  - (b) during the whole period the tender boat is being used as the primary boat—
    - (i) no trawl net is on, or attached to, the tender boat;
    - (ii) no fish taken using a trawl net are on the tender boat.

## Division 3 Conditions

## 247 General conditions of a commercial fishing boat licence

(1) This section prescribes general conditions to which a commercial fishing boat licence is subject.

Note—

If a fishery symbol for a commercial fishery is written on a commercial fishing boat licence, the licence is also subject to the applicable conditions stated in chapters 7 to 11 for licences on which the symbol is written.

- (2) Only a commercial fisher or an assistant fisher under direction of the commercial fisher may use the primary boat identified in the licence or a tender boat authorised for use under the licence.
- (3) The primary boat may be used in a commercial fishery, other than the 'N11' fishery, only if the fishery symbol for the fishery is written on the licence.
- (4) The primary boat and any of its tender boats may be used in the 'N11' fishery to take 'N11' fish without the 'N11' fishery symbol being written on the licence if the boat and the taking of the fish complies with the 'N11' fishery provisions.
- (5) However, if the primary boat or any of its tender boats is used under subsection (4), the 'N11' fish may be sold only if the 'N11' fishery symbol is written on the licence.
- (6) A tender boat may be used in a commercial fishery only if—
  - (a) its length is no more than 7m; and
  - (b) its primary boat—
    - (i) may be used in the fishery; and
    - (ii) is not being used in another commercial fishery, other than the crab fishery.
- (7) In this section—

'N11' fish means fish that may, under the 'N11' fishery provisions, be taken in the 'N11' fishery.

'N11' fishery means any of the fisheries described in chapter 9, part 5 and the Gulf Plan, section 37.

*'N11' fishery provisions* means chapter 9, part 5 and the Gulf Plan, part 5, division 4.

## Part 9 Commercial harvest fishery licence

### 248 Authorisation under a commercial harvest fishery licence

- (1) A person who holds a commercial harvest fishery licence may do any of the following under the licence—
  - (a) buy or possess commercial fishing apparatus;
  - (b) use commercial fishing apparatus for fishing only in the commercial fisheries identified in the licence:
  - (c) take fish for trade or commerce in the commercial fisheries identified in the licence;
  - (d) use a boat to take the fish and to carry the fish;
  - (e) possess the fish;
  - (f) sell the fish;
  - (g) process the fish;
  - (h) authorise the following persons to do any thing the licence holder may do under paragraphs (a) to (f)—
    - (i) a nominated person;
    - (ii) another person authorised to do the thing under a fishery provision.
- (2) For subsection (1)(b) and (c), a commercial fishery is identified in the licence only if the fishery symbol for the fishery is written on the licence.
- (3) In this section—

## nominated person means—

- (a) generally—a person who, under chapter 7, has been nominated by the licence holder; or
- (b) if the licence is an eel licence, the licence holder's approved nominee under section 310F.

## Chapter 6 General provisions about fishery symbols

## Part 1 Preliminary

### 249 Simplified outline of ch 6

In outline, this chapter provides for particular fishery symbols written on licences and related matters as follows—

- (a) part 2 identifies particular fishery symbols provided for under particular management plans;
- (b) part 3 provides for writing fishery symbols on licences and related matters;
- (c) part 4 provides for moving fishery symbols between licences:
- (d) part 5 provides for authorisations applying generally to licences on which fishery symbols are written;
- (e) part 6 provides for conditions applying generally to licences on which fishery symbols are written.

## Part 2 Fishery symbols for particular commercial fisheries

## 250 Particular fishery symbols included in particular management plans

- (1) Subsections (2) to (4) state particular fishery symbols provided for under particular management plans.
- (2) The Coral Reef Plan provides for—
  - (a) the fishery symbol 'RQ'; and

- (b) taking regulated coral reef fin fish under licences on which are written—
  - (i) the fishery symbols 'L1', 'L2', 'L3' and 'L6'; or
  - (ii) the fishery symbols 'L7' or 'L8'.

#### Note—

Chapter 8, part 1 also provides for fishery symbol 'L1', chapter 8, part 2 provides for fishery symbols 'L2' and 'L3' and chapter 8, part 4 provides for fishery symbols 'L6' and 'L7'.

- (3) The East Coast Trawl Plan provides for the fishery symbols 'M1', 'M2', 'T1', 'T2', 'T5', 'T6', 'T7', 'T8' and 'T9'.
- (4) The Gulf Plan provides for—
  - (a) the fishery symbols 'N3' and 'N9'; and
  - (b) the taking of gulf fin fish under licences on which the fishery symbol 'N11' is written.

Note—

Chapter 9, part 5 also provides for the fishery symbol 'N11'.

## Part 3 Writing fishery symbols

## Division 1 General provisions

## 251 Writing fishery symbols on commercial fishing boat or harvest fishery licence

- (1) The chief executive can not write a fishery symbol on an authority other than a commercial fishing boat licence or commercial harvest fishery licence.
- (2) Subject to the other provisions of this part or any relevant management plan, the chief executive may—

- (a) write any fishery symbol for a commercial fishery on a commercial fishing boat licence; or
- (b) write on a commercial harvest fishery licence any fishery symbol for a commercial fishery under chapter 7.

## 252 Restriction on writing multiple fishery symbols

The chief executive can not write the same fishery symbol, other than the fishery symbol 'C3', more than once on a licence.

## Division 2 Particular fishery symbols

### 252A Restriction on writing fishery symbol 'E'

The chief executive may write the fishery symbol 'E' on a commercial harvest fishery licence only if the licence is a replacement of a commercial harvest fishery licence on which the symbol was written.

## 253 Restrictions on writing fishery symbol 'SM'

The chief executive may write the fishery symbol 'SM' on a commercial fishing boat licence only if—

- (a) the chief executive has approved a fishery symbol movement application and, under the application, the symbol is to be written on the licence; or
- (b) the licence is a replacement of a commercial fishing boat licence on which the symbol was written.

## 253A Restrictions on writing fishery symbol 'C2'

The chief executive may write the fishery symbol 'C2' on a commercial fishing boat licence only if—

- (a) the chief executive—
  - (i) has approved an application to transfer ITQ units to the licence holder; and
  - (ii) transfers the ITQ units to the licence holder when the chief executive writes the symbol on the licence; or
- (b) the chief executive has approved a fishery symbol movement application and under the application the symbol is to be written on the licence; or
- (c) the licence is a replacement of a 'C2' fishery licence.

## 253B Restrictions on writing fishery symbol 'C3'

The chief executive may write the fishery symbol 'C3' on a commercial fishing boat licence only if—

- (a) the chief executive has approved a fishery symbol movement application and under the application the symbol is to be written on the licence; or
- (b) the licence is a replacement of a commercial fishing boat licence on which the symbol was written.

## Division 3 Fishery symbols on licences for use of boats of particular lengths

#### 253C Definition for div 3

In this division—

relevant fishery provision see section 254(1).

## 254 Restriction on writing fishery symbols on licences allowing the use of boats of particular lengths in commercial fisheries

(1) The chief executive may write a fishery symbol on a licence allowing the use of a boat in a commercial fishery only if the boat is no longer than the length permitted under a fishery provision (the *relevant fishery provision*) about the fishery.

Note—

See however section 720.

(2) This section is subject to sections 254A and 254B.

### 254A Exception for surrender or amendment of authority

- (1) The chief executive may write a fishery symbol on a licence allowing the use in a commercial fishery of a boat that is longer than the length permitted under the relevant fishery provision if—
  - (a) the boat is no longer than 20m; and
  - (b) the application to write the fishery symbol on the licence is accompanied by—
    - (i) the surrender of another authority held by the licence holder; or
    - (ii) a request to amend another authority held by the licence holder if the chief executive is satisfied the request is consistent with the purposes of the Act.
- (2) This section does not apply to writing the fishery symbols 'M1', 'M2', 'T1', 'T2', 'T5', 'T6', 'T7', 'T8' or 'T9' on a licence.

## 254B Exception for particular fishery symbol movement applications

(1) The chief executive may write a fishery symbol on a licence (the *second licence*) allowing the use in a commercial fishery

of a boat that is longer than the length permitted under the relevant fishery provision if—

- (a) a person has applied, under section 256, to move the fishery symbol from another licence (the *first licence*) to the second licence; and
- (b) the boat to be used under the second licence is no longer than the lesser of the following—
  - (i) 20m;
  - (ii) the length of a boat that is allowed to be used under the first licence.
- (2) This section does not apply to writing the fishery symbols 'M1', 'M2', 'T1', 'T2', 'T5', 'T6', 'T7', 'T8' or 'T9' on a licence.

## Part 4 Moving fishery symbols

## 255 Definitions for pt 4

In this part—

administrative conditions, of the first licence or second licence, means the conditions of the licence imposed by the chief executive under section 61 of the Act.

*first licence* see section 256(1)(a).

second licence see section 256(1)(b).

## 256 Application to move fishery symbol to another licence

- (1) This section applies if—
  - (a) a fishery symbol is written on a commercial fishing boat licence or commercial harvest fishery licence (either of which is the *first licence*); and

- (b) the fishery symbol may, under this chapter or a management plan, be written on another licence (the *second licence*).
- (2) The holder of the first licence and the holder of the second licence may apply to the chief executive to move the fishery symbol and the authorised number of tender boats for use under the symbol from the first licence to the second licence.
- (3) The application must—
  - (a) be in the approved form; and
  - (b) be accompanied by—
    - (i) the fee prescribed under schedule 9; and
    - (ii) the written approval of each person, other than the holder of the first licence, who has a registered interest in the first licence.
- (4) The application may be made even if the same person holds the first licence and second licence.
- (5) However, the application can not be made by a person who holds the licence because of a temporary transfer.

## 257 Deciding application

The chief executive may—

- (a) approve the application, with or without conditions; or
- (b) refuse the application.

## 258 Amendments required if application approved

- (1) This section applies if the chief executive—
  - (a) approves the application without conditions; or
  - (b) approves the application with conditions and the applicants agree in writing to the conditions within 28 days after the approval.

- (2) The chief executive must amend the first licence and second licence by—
  - (a) removing from the first licence—
    - (i) the fishery symbol; and
    - (ii) the authorised tender boat number for the fishery symbol and the brackets containing the authorised tender boat number; and
  - (b) writing on the second licence—
    - (i) the fishery symbol; and
    - (ii) the authorised tender boat number for the fishery symbol, in the way required under section 245; and
  - (c) if the first licence or second licence contains administrative conditions—amending the conditions in a way the chief executive considers is consistent with the amendments under paragraphs (a) and (b).
- (3) In this section—

authorised tender boat number for a fishery symbol means the number of tender boats, other than an unlimited number, that is authorised for use under the fishery symbol under section 245.

### 259 Information notice about refusal of conditions

- (1) This section applies if the chief executive decides to—
  - (a) refuse the application; or
  - (b) approve the application with conditions and the applicants have not agreed in writing to the conditions within 28 days after the approval; or
  - (c) amend the administrative conditions of the first licence or second licence and the applicants have not agreed in writing to the amendment within 28 days after the amendment.

(2) The chief executive must give the applicants an information notice about the decision.

# Part 5 General provisions about authorisations under licences with fishery symbols

## 260 Authorisation under licences on which fishery symbols are written

A person acting under a licence on which is written a fishery symbol may do a thing under the licence that is permitted to be done under the licence under—

- (a) this part or part 6; or
- (b) chapters 7 to 11; or
- (c) a management plan.

## 261 Fishery symbol does not authorise taking fish in particular Joint Authority fisheries

- (1) This section applies to a person who is—
  - (a) in a Joint Authority fishery managed under Queensland law; and
  - (b) acting under a licence.
- (2) Neither this chapter nor chapters 7 to 11 authorises the person to take fish to which the Joint Authority fishery applies under the licence unless—
  - (a) the Joint Authority endorses the licence to extend its operation to activities over which the Joint Authority has powers under the Act; and

(b) taking the fish is an activity over which the Joint Authority has powers under the Act.

## 261A Restriction on amending a licence to reflect boat modification or replacement

- (1) The chief executive may amend a licence on which is written a fishery symbol to include the details for a new or modified boat (the *replacement boat*) longer than the length permitted under a fishery provision about the fishery if—
  - (a) the replacement boat is no longer than the lesser of the following—
    - (i) 20m;
    - (ii) the length of the boat currently mentioned in the licence; or
  - (b) the application to write the fishery symbol on the licence is accompanied by—
    - (i) the surrender of another authority held by the licence holder; or
    - (ii) a request to amend another authority held by the licence holder if the chief executive is satisfied the request is consistent with the purposes of the Act.
- (2) This section does not apply to amending or replacing a 'M1', 'M2', 'T1', 'T2', 'T5', 'T6', 'T7', 'T8' or 'T9' licence under chapter 3, part 8 of the East Coast Trawl Plan.

# Part 6 Conditions applying generally to licences with fishery symbols

## 262 Application of pt 6

This part applies to a person (the *authorised person*) acting under a licence on which a fishery symbol is written.

### 263 Taking fish in a fishery area of a commercial fishery

- (1) It is a condition of the licence that the authorised person may take fish only in a fishery area of the commercial fishery (the *relevant fishery*) identified by the fishery symbol.
- (2) Subsection (1) is subject to—
  - (a) sections 264 to 270; and
  - (b) the fishery provisions about the relevant fishery.

## 264 Taking fish in an area stated on a licence

- (1) This section applies if—
  - (a) a fishery provision about the relevant fishery states that fish may only be taken in an area stated on the licence; and
  - (b) an area for taking fish is stated on the licence.
- (2) The authorised person may take fish only in the stated area.

## 265 Taking particular fish

If a fishery provision about the relevant fishery states that only particular fish may be taken in the fishery the authorised person must not take fish other than the stated fish in the fishery.

### 266 Using fishing apparatus

- (1) If a fishery provision about the relevant fishery states that only particular fishing apparatus may be used for taking fish in the fishery, the authorised person must not take fish in the fishery unless the person uses the stated fishing apparatus.
- (2) If a fishery provision about the relevant fishery states the way in which fishing apparatus must be used for taking fish in the fishery, the authorised person must not take fish in the fishery unless the person uses the apparatus in the stated way.
- (3) If a fishery provision about the relevant fishery states the number of items of fishing apparatus of a particular type that may be used for taking fish in the fishery, the authorised person must not use more than the stated number of items of fishing apparatus of that type for taking fish in the fishery.
- (4) If no fishery provision about the relevant fishery states the number of items of a particular type of fishing apparatus that may be used for taking fish in the fishery, no more than 1 item of the type of fishing apparatus may be used at the same time for taking fish in the fishery.
- (5) Subsection (4) applies even if more than 1 person is acting under the licence.

Example for subsection (4)—

In the net fishery (east coast no.1), a net that is neither fixed nor hauled may be used in offshore waters and a general purpose mesh net may be used in nearshore waters. The number of the nets is not stated, so (if all other relevant licence conditions are satisfied), a person acting under the licence is authorised, at any one time, to use either, 1 net that is neither fixed nor hauled in the offshore waters, or 1 general purpose mesh net in the nearshore waters. The person, however, can not use both of the nets at the same time or more than 1 of each of the nets.

## 267 Taking fish in a particular way

If a fishery provision about the relevant fishery states that fish may only be taken in the fishery in a particular way, the authorised person may take fish in the fishery only in the stated way.

(1) This section applies if a fishery provision about the relevant fishery states a period (a *fishery period*) during which particular fish may be taken or particular fishing apparatus may be used in the fishery.

Part 6 Conditions applying generally to licences with fishery symbols

(2) The authorised person may take the fish or use the apparatus in the fishery only if the person takes the fish or uses the apparatus in the fishery period.

## 269 Activities prohibited or restricted in particular areas within fishery areas

If a fishery provision about the relevant fishery prohibits or restricts an activity in a particular area within a fishery area the activity is prohibited or restricted in the particular area in the way stated in the fishery provision.

## 270 Conditions of licence may apply in more than 1 way

A condition under this part, chapters 7 to 11, or a management plan may apply to a licence in more than 1 way.

Example—

A fishery provision about a commercial fishery identified by a fishery symbol may provide for taking fish in a particular area within a fishery area using only a particular type of fishing apparatus or only in a particular way.

## 271 Conditions of licences on which more than 1 fishery symbol is written

- (1) If a commercial fishing boat licence or commercial harvest fishery licence has more than 1 fishery symbol written on it, a person acting under the licence must not take fish in more than 1 commercial fishery at the same time.
- (2) Despite subsection (1), if 1 of the fishery symbols is 'C1', the person may take crabs in the crab fishery and fish in 1 other commercial fishery at the same time.

- (3) Also, despite subsection (1), the person may take the following fish at the same time—
  - (a) spanish mackerel under the fishery symbol 'SM';
  - (b) regulated coral reef fin fish under the fishery symbol 'RQ';
  - (c) fin fish other than spanish mackerel or regulated coral reef fin fish, under the fishery symbol 'L1', 'L2', 'L3', 'L6', 'L7' or 'L8';
  - (d) shark under the fishery symbol 'S'.
- (4) Also, despite subsection (1), the person may take the following fish at the same time—
  - (a) fin fish, other than regulated coral reef fin fish and spanish mackerel, under the fishery symbol 'N1', 'N2', 'N4', 'N10', 'K1', 'K2', 'K3', 'K4', 'K5', 'K6', 'K7', 'K8' or 'K9';
  - (b) shark under the fishery symbol 'S'.

## 271A Condition of licence if fishery symbol identifies more than 1 fishery

- (1) This section applies to a commercial fishing boat licence if more than 1 commercial fishery is identified by a fishery symbol on the licence.
- (2) A person acting under the licence must not take fish or use fishing apparatus in more than 1 of the fisheries at the same time.

#### Example—

The fishery symbol 'N4' is written on a licence authorising use of a net in offshore waters in the net fishery (east coast no. 3) and use of a net in nearshore waters in the net fishery (east coast no. 1). A person acting under the licence must not use the nets in the fisheries at the same time.

## Chapter 7 Commercial harvest fisheries

## Part 1 Aquarium fish fishery ('A1', 'A2')

## Division 1 Definition

### 272 What is the aquarium fish fishery

The *aquarium fish fishery* is the following activities by way of fishing carried out under the authorisations and conditions stated in this part—

- (a) taking the fish mentioned in section 275 in the fishery area mentioned in section 274;
- (b) selling the fish.

## Division 2 Fishery symbols and area

## 273 Fishery symbols

The fishery symbols for the fishery are 'A1' and 'A2'.

## 274 Fishery area

- (1) The fishery area consists of the following waters—
  - (a) tidal waters within the Moreton Bay Marine Park;
  - (b) tidal waters north of Cape Moreton and south of latitude 26°18' south, other than waters within the Moreton Bay Marine Park;
  - (c) tidal waters west of longitude 151°08' east and between latitude 23°15' south and latitude 23° south;

- (d) tidal waters within the area described as area 1 in the Whitsundays Plan of Management, schedule 1;
- (e) tidal waters within the following boundary—
  - from the intersection of latitude 17°08' south with the mainland shore to latitude 17°08' south, longitude 146°12' east
  - to latitude 16°51' south, longitude 146°28' east
  - to latitude 15°55' south, longitude 145°51' east
  - along latitude 15°55' south to the mainland shore
  - along the mainland shore to latitude 17°08' south;
- (f) tidal waters south of latitude 10°41' south and east of longitude 142°31'49" east, other than the waters mentioned in paragraphs (a) to (e).
- (2) In this section—

Moreton Bay Marine Park means the marine park mentioned and described in the Marine Parks (Declaration) Regulation 2006, schedule 1.

Whitsundays Plan of Management means the Whitsundays Plan of Management 1998 prepared under the Great Barrier Reef Marine Park Act 1975 (Cwlth), section 39ZD.

Editor's note—

On the notification day the Whitsundays Plan of Management 1998 could be accessed on the internet at <www.gbrmpa.gov.au>.

## Division 3 Conditions about taking fish in fishery—general

## 275 What fish may be taken

- (1) Fish other than the following fish may be taken under the licence—
  - (a) barramundi;

- (b) bêche-de-mer;
- (c) shell grit;
- (d) star sand;
- (e) any species of coral, oyster, pearl oyster or trochus.
- (2) In this section—

*bêche-de-mer* does not include fish of the following species—

- (a) Bohadschia graeffei;
- (b) Calachrius crassus;
- (c) Cucmaria miniata;
- (d) Euapta godeffroyi;
- (e) Holothuria edulis:
- (f) Holothuria hilla:
- (g) Opheodesoma spp.;
- (h) Pentacta anceps;
- (i) Pentacta lutea;
- (j) Pseudocolchirus violaceus;
- (k) Stichopus noctivagus;
- (1) Synapta maculata.

#### 276 Where fish may be taken

Fish may be taken from—

- (a) the waters mentioned in section 274(1)(f); and
- (b) the waters mentioned in section 274(1)(a) to (e), if the waters are stated on the licence.

#### 277 Other conditions about taking fish

(1) No more than 3 persons may take fish at the same time.

- (2) Only the boat identified in a licence and 1 other boat may be used to take fish in the same location.
- (3) Fish must not be taken for human consumption.
- (4) Fish may only be taken—
  - (a) by hand; or
  - (b) using underwater breathing apparatus or a herding device, including, for example, a rod; or
  - (c) using fishing lines or cast, scoop or mesh nets under this division.

#### 278 Use of fishing lines

A fishing line may be used for taking fish under the licence only if it is has a single barbless hook.

#### 279 Use of cast nets

A cast net may be used for taking fish under the licence only if the net—

- (a) is no longer than 3.7m; and
- (b) has a mesh size of no more than 28mm.

#### 280 Use of scoop nets

A scoop net may be used for taking fish under the licence only if the net—

- (a) is no more than 2m in any dimension; and
- (b) has—
  - (i) a mesh size of no more than 25mm; and
  - (ii) a handle or shaft no longer than 2.5m.

#### 281 Use of mesh nets

- (1) A mesh net may be used for taking fish under the licence only if the net—
  - (a) is no longer than 16m; and
  - (b) has—
    - (i) a mesh size of no more than 28mm; and
    - (ii) a drop of no more than 3m.
- (2) A person using the net under the licence must be within 100m of it.

#### 282 Selling fish

Fish may be sold under the licence only if the fish are to be used for—

- (a) display as aquarium fish; or
- (b) broodstock; or
- (c) a purpose related to a purpose mentioned in paragraph (a) or (b).

# Division 4 Additional authorisations and conditions for licences with fishery symbol 'A1'

#### 283 Application of div 4

This division applies to a licence on which is written the fishery symbol 'A1'.

#### 284 Nominees for taking or selling fish

(1) The licence holder may nominate a total of no more than 3 persons (*nominees*) to do either or both of the following—

- (a) take fish under the licence;
- (b) sell fish under the licence.
- (2) The licence holder must give written notice to the chief executive of the nomination of each nominee under subsection (1).

#### 285 Who may take fish

Subject to section 277(1), fish may be taken only by—

- (a) the licence holder; or
- (b) a nominee of the licence holder under section 284(1)(a); or
- (c) another person in the presence of the licence holder or nominee.

#### 286 Selling fish

Fish taken under the licence may be sold under the licence by—

- (a) the licence holder; or
- (b) a nominee of the licence holder under section 284(1)(b).

# Division 5 Additional authorisations and conditions for licences with fishery symbol 'A2'

#### 287 Application of div 5

This division applies to a licence on which is written the fishery symbol 'A2'.

#### 288 Who may take fish

(1) Subject to section 277(1), fish may be taken only by—

- (a) the licence holder; or
- (b) another person in the presence of the licence holder.
- (2) A person taking fish must not take or possess—
  - (a) more than 10 fish; or
  - (b) more than 2 fish of the same species.

## Part 2 Bêche-de-mer fishery (east coast) ('B1')

#### 290 What is the *bêche-de-mer fishery*

The *bêche-de-mer fishery* is the following activities by way of fishing carried out under the authorisations and conditions stated in this part—

- (a) taking bêche-de-mer in the fishery area mentioned in section 292;
- (b) selling bêche-de-mer.

#### 291 Fishery symbol

The fishery symbol for the fishery is 'B1'.

#### 292 Fishery area

The fishery area consists of all tidal waters east of longitude 142°31'49" east between latitude 10°41' south and latitude 26° south.

#### 293 What fish may be taken

Only bêche-de-mer may be taken under the licence.

#### 294 Nominees for taking or selling bêche-de-mer

- (1) The licence holder may nominate a total of no more than 3 persons (*nominees*) to do either or both of the following—
  - (a) take bêche-de-mer under the licence:
  - (b) sell bêche-de-mer taken under the licence.
- (2) The licence holder must give written notice to the chief executive of the nomination of each nominee.

#### 295 Who may take bêche-de-mer

Subject to section 297(1), bêche-de-mer may be taken only by—

- (a) the licence holder; or
- (b) a nominee of the licence holder under section 294(1)(a); or
- (c) another person in the presence of the licence holder or nominee.

#### 296 Permitted ways of taking bêche-de-mer

- (1) Bêche-de-mer may only be taken by hand.
- (2) However, underwater breathing apparatus may also be used when taking bêche-de-mer.

#### 297 General conditions of taking bêche-de-mer

- (1) No more than 10 persons may take bêche-de-mer at the same time.
- (2) Only the boat identified in the licence and 4 other boats may be used to take bêche-de-mer in the same location.
- (3) A boat, other than the boat identified in the licence, must not be longer than 7m.

#### 298 Annual quota

The annual quota of bêche-de-mer that may be taken under the licence is the quota stated on the licence.

#### 299 Selling bêche-de-mer

Bêche-de-mer taken under the licence may be sold only by the licence holder or a nominee of the licence holder under section 294(1)(b).

#### 300 VMS equipment and other requirements apply

The licence holder or person in control of a boat identified in the licence must ensure VMS equipment is installed, maintained and used on the boat in compliance with the VMS equipment requirements.

## Part 3 Coral fishery ('D')

#### 301 What is the coral fishery

The *coral fishery* is the following activities by way of fishing carried out under the authorisations and conditions stated in this part—

- (a) taking the fish mentioned in section 304 in the fishery area mentioned in section 303:
- (b) selling the fish.

#### 302 Fishery symbol

The fishery symbol for the fishery is 'D'.

#### 303 Fishery area

The fishery area consists of all tidal waters and foreshores south of latitude 10°41' south and east of longitude 142°31'49" east.

#### 304 What fish may be taken

Only the following fish may be taken under the licence—

- (a) coral of the class Anthozoa or Hydrozoa, including its uncompacted skeletons;
- (b) any marine organism living in or on coral mentioned in paragraph (a), other than a marine organism that is a regulated fish;
- (c) coral sand consisting of fine remnants of coral.

#### 305 Nominees for taking or selling coral

- (1) The licence holder may nominate a total of no more than 3 persons (*nominees*) to do either or both of the following—
  - (a) take coral under the licence;
  - (b) sell coral taken under the licence.
- (2) The licence holder must give written notice to the chief executive of the nomination of each nominee.

#### 306 Who may take coral

- (1) Coral may be taken only by—
  - (a) the licence holder; or
  - (b) a nominee of the licence holder under section 305(1)(a); or
  - (c) another person in the presence of the licence holder or nominee.

(2) However, no more than 3 persons mentioned in subsection (1) may take coral under the licence at the same time.

#### 307 Where coral may be taken

Coral may be taken only from the area, within the fishery area, stated in the licence.

#### 308 Permitted ways of taking coral

- (1) Coral may only be taken by—
  - (a) hand; or
  - (b) using hand-held implements, other than mechanical implements.
- (2) Underwater breathing apparatus may also be used when taking coral.

#### 309 Annual quota

The annual quota of coral that may be taken under the licence is the quota stated on the licence.

#### 310 Selling coral

Coral taken under the licence may be sold by—

- (a) the licence holder; or
- (b) a nominee of the licence holder under section 305(1)(b).

[s 310A]

### Part 3A Eel Fishery ('E')

#### Division 1 Definition

#### 310A What is the eel fishery

The *eel fishery* is the following activities by way of fishing carried out under the authorisations and conditions stated in this part—

- (a) taking the eels mentioned in section 310D in the fishery area mentioned in section 310C;
- (b) processing the eels;
- (c) selling the eels.

#### Division 2 Fishery symbol and area

#### 310B Fishery symbol

The fishery symbol for the fishery is 'E'.

#### 310C Fishery area

The fishery area consists of either or both of the following—

- (a) waters in an impoundment formed by a dam stated on the licence;
- (b) waters in a privately owned artificially created impoundment within a catchment stated on the licence.

#### Division 3 General conditions

#### 310D What fish may be taken

Only longfin eels and Southern shortfin eels may be taken under the licence.

#### 310E Who may take eels

- (1) Eels may be taken only by—
  - (a) the licence holder; or
  - (b) an approved nominee of the licence holder under section 310F.
- (2) However, only 1 person may take eels under the licence at a time.

#### 310F Obtaining nominee approval

- (1) The licence holder may apply in writing to the chief executive for someone else to be the holder's approved nominee.
- (2) The chief executive may grant the approval only if the chief executive is satisfied the holder has become temporarily incapacitated or is otherwise temporarily unable to act under the licence.
- (3) The approval may be granted only for the period during which the chief executive considers the holder will be incapacitated or otherwise temporarily unable to act under the licence.
- (4) If the chief executive decides to refuse the application, the chief executive must give the applicant an information notice about the decision.

#### 310G Permitted ways of taking eels

(1) A person may take eels under the licence only by using an eel trap or a round eel trap.

- (2) A person may use an eel trap or round eel trap under the licence only if—
  - (a) the trap complies with division 4; and
  - (b) the use of the trap complies with division 5.

#### 310H Processing or selling eels taken under licence

- (1) The licence holder or an approved nominee of the holder may process or sell eels taken under the licence.
- (2) The sale may be to anyone, whether or not the buyer holds an authority that allows the sale.

#### 310l Licence is not transferable

The licence is not transferable.

## Division 4 Requirements for eel traps and round eel traps

#### 310J Application of div 4

This division applies to an eel trap or a round eel trap.

#### 310K Trap entrance and trap pocket entrance

- (1) The trap must have only—
  - (a) 1 entrance into the trap itself (the *trap entrance*); and
  - (b) 1 entrance from the trap into its pocket (the *trap pocket entrance*).
- (2) The trap entrance must not be extended by attaching wings.
- (3) The aperture of the trap pocket entrance must be at least 20cm in all its dimensions.

#### 310L Trap mesh size

- (1) The trap, other than its pocket, must have a mesh size of at least 25mm.
- (2) However, any meshes on the trap that are made of rigid material must be at least 22mm in each of their dimensions.

#### 310M Trap frame

The trap when set must have a frame made of rigid material.

#### 310N Dimensions

The trap when set must have the following dimensions—

- (a) for an eel trap, a frame that is—
  - (i) no longer than 2m; and
  - (ii) no wider than 0.6m; and
  - (iii) no deeper than 0.6m;
- (b) for a round eel trap—
  - (i) a diameter no more than 1m; and
  - (ii) a height of no more than 0.6m.

#### 3100 Trap pocket

- (1) The pocket of the trap must—
  - (a) be long enough and attached to a float in a way so that an air-breathing animal trapped in the trap or the pocket can access the surface of the water to breathe; and
  - (b) have rings that are—
    - (i) made of rigid material; and
    - (ii) no more than 1m apart; and
    - (iii) at least 20cm in all their dimensions.

- (2) The ring nearest the trap pocket entrance must be no more than 1m from the trap pocket entrance.
- (3) The ring nearest the closed end of the pocket must be no more than 0.5m from the closed end.

#### 310P Trap float

The trap must have attached to it a float that is—

- (a) light coloured and clearly visible on the surface of the water; and
- (b) at least 15cm in all its dimensions; and
- (c) marked with—
  - (i) the number of the licence under which the trap is being used; and
  - (ii) the licence holder's first name and surname.

## Division 5 Requirements for using eel traps and round eel traps

#### 310Q Restriction on trapping times

- (1) This section applies to an eel trap or round eel trap in waters in the fishery area, other than waters—
  - (a) in a privately owned impoundment; or
  - (b) to which the public does not have access.

Example for paragraph (b)—

waters in a balancing storage, including, for example, the Bullyard Balancing storage

- (2) The trap must not be used on—
  - (a) an ordinary weekend from 9a.m. on Saturday to 4p.m. on Sunday; or

- (b) a long weekend from 9a.m. on the first day of the long weekend to 4p.m. on the last day of the long weekend.
- (3) However, the trap may remain in the water if it is not baited and its pocket is open.
- (4) In this section—

*long weekend* means any period of 3 or 4 days, including, for example, Easter, made up of a weekend and 1 or 2 public holidays immediately before or immediately after the weekend.

*ordinary weekend* means a weekend other than a long weekend.

#### 310R Number of traps that can be used

No more than the number of eel traps or round eel traps stated on the licence can be used at a time at any 1 place stated on the licence.

#### 310S Checking traps

An eel trap or a round eel trap that is in use must be checked within 24 hours after being set.

## Part 4 Shell fishery ('F')

#### 311 What is the shell fishery

The *shell fishery* is the following activities by way of fishing carried out under the authorisations and conditions stated in this part—

- (a) taking the molluscs to which section 314 applies in the fishery area mentioned in section 313;
- (b) selling the molluscs.

#### 312 Fishery symbol

The fishery symbol for the fishery is 'F'.

#### 313 Fishery area

The fishery area consists of all tidal waters and foreshores.

#### 314 What fish may be taken

Molluscs, other than green snails, oysters, pearl oysters, trochus or scallops, may be taken under the licence.

#### 315 Who may take molluscs

Molluscs may be taken only by—

- (a) the licence holder; or
- (b) another person in the presence of the licence holder.

#### 316 Permitted ways of taking molluscs

- (1) Broken remnants of molluscs may only be taken—
  - (a) by hand; or
  - (b) using hand-held implements that are not mechanical implements; or
  - (c) if stated on the licence, using mechanical equipment.
- (2) Molluscs, other than broken remnants, may only be taken—
  - (a) by hand, without using digging or sieving implements; or
  - (b) if stated on the licence, using shell dredges.

#### 317 Use of primary boats

A primary boat must not be longer than 20m.

#### 318 Use of shell dredges

A shell dredge used for taking molluscs must not have a mouth wider than 1.2m or teeth or prongs longer than 75mm.

### Part 5 Shell grit fishery ('G')

#### 320 What is the shell grit fishery

The *shell grit fishery* is the following activities by way of fishing carried out under the authorisations and conditions stated in this part—

- (a) taking shell grit in the fishery area mentioned in section 322;
- (b) selling shell grit.

#### 321 Fishery symbol

The fishery symbol for the fishery is 'G'.

#### 322 Fishery area

The fishery area consists of all tidal waters and foreshores south of latitude 10°41' south, and east of longitude 142°31'49" east.

#### 323 What fish may be taken

Only shell grit may be taken under the licence.

#### 324 Who may take shell grit

Shell grit may be taken only by the licence holder.

#### 325 Where shell grit may be taken

Shell grit may be taken only in an area, within the fishery area, stated in the licence.

#### 326 Permitted way of taking shell grit

A person may take shell grit only if the person replaces the total volume of shell grit taken with an equal volume of sand that has been lawfully obtained.

### Part 6 Star sand fishery ('H')

#### 328 What is the star sand fishery

The *star sand fishery* is the following activities by way of fishing carried out under the authorisations and conditions stated in this part—

- (a) taking star sand in the fishery area mentioned in section 330:
- (b) selling star sand.

#### 329 Fishery symbol

The fishery symbol for the fishery is 'H'.

#### 330 Fishery area

The fishery area consists of all tidal waters and foreshores south of latitude 10°41' south, and east of longitude 142°31'49" east.

#### 331 What fish may be taken

Only star sand composed of the calcareous skeletons of unicellular animals known as Foraminifera may be taken under the licence.

#### 332 Who may take star sand

Star sand may be taken only by the licence holder.

#### 333 Where star sand may be taken

Star sand may be taken only in an area, within the fishery area, stated in the licence.

#### 334 Permitted ways of taking star sand

Star sand may be taken only by—

- (a) hand; or
- (b) using hand-held implements that are not mechanical implements.

## Part 7 Trochus fishery (east coast) ('J1')

#### 336 What is the trochus fishery

The *trochus fishery* is the following activities by way of fishing carried out under the authorisations and conditions stated in this part—

- (a) taking trochus in the fishery area mentioned in section 338;
- (b) selling trochus.

#### 337 Fishery symbol

The fishery symbol for the fishery is 'J1'.

#### 338 Fishery area

The fishery area consists of all tidal waters south of latitude 10°41' south, and east of longitude 142°31'49" east.

#### 339 What fish may be taken

Only trochus may be taken under the licence.

#### 340 Nominees for taking trochus

- (1) The licence holder may nominate persons (*nominees*) to take trochus under the licence.
- (2) The licence holder must give written notice to the chief executive of the nomination of each nominee.

#### 341 Who may take trochus

Subject to section 343(3), trochus may be taken in the fishery area only by—

- (a) the licence holder; or
- (b) a nominee of the licence holder under section 340; or
- (c) another person in the presence of the licence holder or nominee.

#### 342 Permitted ways of taking trochus

- (1) Trochus may be taken only by—
  - (a) hand; or
  - (b) using hand-held implements that are not mechanical implements.

(2) A person may use underwater breathing apparatus when taking trochus.

#### 343 General conditions of taking trochus

- (1) The boat identified in the licence and 4 other boats may be used to take trochus under the licence in the same location.
- (2) A boat, other than the boat identified in the licence, must not be longer than 7m.
- (3) No more than the number of persons stated in the licence may, at the same time, dive for or gather trochus under the licence.

#### 344 Quantity of trochus that may be taken

The licence holder must not in a year take, or allow to be taken, more trochus than the quantity stated for the year on the licence.

## Part 8 Juvenile eel fishery ('JE')

#### 346 What is the *juvenile eel fishery*

The *juvenile eel fishery* is the following activities by way of fishing carried out under the authorisations and conditions stated in this part—

- (a) taking the juvenile eels mentioned in section 349 in the fishery area mentioned in section 348;
- (b) selling the juvenile eels.

#### 347 Fishery symbol

The fishery symbol for the fishery is 'JE'.

#### 348 Fishery area

The fishery area consists of Queensland waters.

#### 349 What fish may be taken

Only a juvenile eel of the genus *Anguilla* may be taken under the licence.

#### 350 Who may take juvenile eels

- (1) Subject to section 353, juvenile eels may only be taken only by—
  - (a) the licence holder; or
  - (b) a person nominated by the licence holder (a *nominee*); or
  - (c) another person in the presence of the licence holder or nominee.
- (2) The licence holder must give the chief executive written notice of the nomination of each nominee.

#### 351 Where juvenile eels may be taken

Juvenile eels may be taken only in the area, within the fishery area, stated on the licence.

#### 352 Permitted ways of taking juvenile eels

Juvenile eels may only be taken in the way stated on the licence.

#### 353 General conditions for taking juvenile eels

If the licence states the number of persons that may take juvenile eels, no more than the stated number of persons may take juvenile eels under the licence at the same time.

## Part 9 Oyster fishery ('O')

#### 355 What is the *oyster fishery*

The *oyster fishery* is the following activities by way of fishing carried out under the authorisations and conditions stated in this part—

- (a) taking oysters in the fishery area mentioned in section 357;
- (b) selling oysters.

#### 356 Fishery symbol

The fishery symbol for the fishery is 'O'.

#### 357 Fishery area

The fishery area consists of all foreshores between low water and high water.

#### 358 What fish may be taken

Only the following oysters may be taken under the licence—

- (a) blacklip oysters;
- (b) milky oysters.

#### 359 Who may take oysters

- (1) Subject to section 362, oysters may be taken only by—
  - (a) the licence holder; or
  - (b) a person nominated by the licence holder (a *nominee*); or
  - (c) another person in the presence of the licence holder or nominee.

(2) The licence holder must give the chief executive written notice of the nomination of each nominee.

#### 360 Where oysters may be taken

Oysters may only be taken only in the area, within the fishery area, stated on the licence.

#### 361 Permitted ways of taking oysters

Oysters may only be taken in the way stated on the licence.

#### 362 General conditions for taking oysters

If the licence states the number of persons that may take oysters, no more than the stated number of persons may take oysters under the licence at the same time.

### Part 10 Pearl fishery ('P')

#### 364 What is the *pearl fishery*

The *pearl fishery* is the following activities by way of fishing carried out under the authorisations and conditions stated in this part—

- (a) taking live pearl oysters in the fishery area mentioned in section 366;
- (b) selling live pearl oysters.

#### 365 Fishery symbol

The fishery symbol for the fishery is 'P'.

#### 366 Fishery area

The fishery area consists of tidal waters south of latitude 10°41' south and east of longitude 142°31'49" east.

#### 367 What fish may be taken

Only live pearl oysters may be taken under the licence.

#### 368 Permitted ways of taking live pearl oysters

- (1) Live pearl oysters may be taken only by—
  - (a) hand; or
  - (b) using hand-held implements.
- (2) Underwater breathing apparatus may also be used when taking live pearl oysters.

#### 369 Selling live pearl oysters

The licence holder may sell live pearl oysters taken under the licence only to a person acting under a development approval for prescribed aquaculture development.

### Part 11 Beachworm fishery ('W1')

#### 370 What is the beachworm fishery

The *beachworm fishery* is the following activities by way of fishing carried out under the authorisations and conditions stated in this part—

- (a) taking beachworms in the fishery area mentioned in section 372:
- (b) selling beachworms.

#### 371 Fishery symbol

The fishery symbol for the fishery is 'W1'.

#### 372 Fishery area

The fishery area consists of all foreshores south of latitude 10°41' south, and east of longitude 142°31'49" east.

#### 373 What fish may be taken

Only beachworms may be taken under the licence.

#### 373A Nominees for taking or selling beachworms

- (1) The licence holder may nominate a total of no more than 3 persons (*nominees*) to do either or both of the following—
  - (a) take beachworm under the licence;
  - (b) sell beachworm taken under the licence.
- (2) The licence holder must give written notice to the chief executive of the nomination of each nominee.

#### 374 Who may take beachworms

- (1) Beachworms may be taken only by—
  - (a) the licence holder; or
  - (b) a nominee of the licence holder under section 373A(1)(a).
- (2) For subsection (1), only 1 person may take beachworms under the licence at a time.

#### 375 Where beachworms may be taken

Beachworms may be taken only in the area, within the fishery area, stated on the licence.

#### 376 Permitted ways of taking beachworms

Beachworms may only be taken by hand.

### Part 12 Bloodworm fishery ('W2')

#### 378 What is the *bloodworm fishery*

The *bloodworm fishery* is the following activities by way of fishing carried out under the authorisations and conditions stated in this part—

- (a) taking bloodworms in the fishery area mentioned in section 380;
- (b) selling bloodworms.

#### 379 Fishery symbol

The fishery symbol for the fishery is 'W2'.

#### 380 Fishery area

The fishery area consists of all foreshores south of latitude 10°41' south, and east of longitude 142°31'49" east.

#### 381 What fish may be taken

Only bloodworms may be taken under the licence.

#### 381A Nominees for taking or selling bloodworms

- (1) The licence holder may nominate a total of no more than 3 persons (*nominees*) to do either or both of the following—
  - (a) take bloodworms under the licence;
  - (b) sell bloodworms taken under the licence.

(2) The licence holder must give written notice to the chief executive of the nomination of each nominee.

#### 382 Who may take bloodworms

- (1) Bloodworms may be taken only by—
  - (a) the licence holder; or
  - (b) a nominee of the licence holder under section 381A(1)(a).
- (2) For subsection (1), only 1 person may take bloodworms under the licence at a time.

#### 383 Permitted ways of taking bloodworms

- (1) Bloodworms may only be taken by hand or by using hand held forks.
- (2) If a person digs up an area while taking bloodworms under the licence, the person must put any seagrass disturbed or removed by the digging in an upright position immediately after the worms are taken.

## Part 13 Marine yabby fishery ('Y')

#### 385 What is the *marine yabby fishery*

The *marine yabby fishery* is the following activities by way of fishing carried out under the authorisations and conditions stated in this part—

- (a) taking marine yabbies in the fishery area mentioned in section 387;
- (b) selling marine yabbies.

#### 386 Fishery symbol

The fishery symbol for the fishery is 'Y'.

#### 387 Fishery area

The fishery area consists of all foreshores south of latitude 10°41' south, and east of longitude 142°31'49" east.

#### 388 What fish may be taken

Only marine yabbies may be taken under the licence.

#### 388A Nominees for taking or selling marine yabbies

- (1) The licence holder may nominate a total of no more than 3 persons (*nominees*) to do either or both of the following—
  - (a) take marine yabbies under the licence;
  - (b) sell marine yabblies taken under the licence.
- (2) The licence holder must give written notice to the chief executive of the nomination of each nominee.

#### 389 Who may take marine yabbies

- (1) Marine yabbies may be taken only by—
  - (a) the licence holder; or
  - (b) a nominee of the licence holder under section 388A(1)(a).
- (2) For subsection (1), only 1 person may take marine yabbies under the licence at a time.

#### 390 Where marine yabbies may be taken

Marine yabbies may be taken only in the area, within the fishery area, stated on the licence.

#### 391 Permitted ways of taking marine yabbies

Marine yabbies may only be taken by using—

- (a) hand pumps; or,
- (b) if stated on the licence, mechanical pumps.

## **Chapter 8** Commercial line fisheries

## Part 1 Line fishery (other than Great Barrier Reef region) ('L1')

## 393 What is the *line fishery (other than Great Barrier Reef region)*

The *line fishery (other than Great Barrier Reef region)* is activities by way of fishing—

- (a) in the fishery area mentioned in section 395; and
- (b) under the authorisations and conditions stated in this part.

#### 394 Fishery symbol

The fishery symbol for the fishery is 'L1'.

Note—

The Coral Reef Plan also provides for the fishery symbol.

#### 395 Fishery area

The fishery area consists of tidal waters south of latitude 24°30' south.

#### 396 What fish may be taken

Fin fish, other than spanish mackerel or regulated coral reef fin fish, may be taken under the licence.

#### 397 Permitted ways of taking fin fish

- (1) Fin fish may only be taken by using fishing lines.
- (2) A person must not use more than 3 fishing lines at a time.
- (3) The total number of hooks or lures attached to the lines must not be more than 6.

Example—

A person might use—

- (a) 1 fishing line with 6 hooks attached to it; or
- (b) 3 fishing lines with 1 lure attached to 2 of the lines and 4 hooks attached to the other line.

#### 398 Use of primary boats

A primary boat must not be longer than 20m.

#### 399 Use of tender boats

A tender boat must not be used more than 5n miles from its primary boat.

## 400 Permitted distance for an assistant fisher to be under direction

If a commercial fisher and an assistant fisher are on separate commercial fishing boats, the permitted distance for the assistant fisher to be under direction of the commercial fisher is 5n miles.

## Part 2 Line fishery (reef) ('L2', 'L3')

#### 401 What is the *line fishery (reef)*

The *line fishery (reef)* is activities by way of fishing—

- (a) in the fishery area mentioned in section 403; and
- (b) under the authorisations and conditions stated in this part.

#### 402 Fishery symbols

The fishery symbols for the fishery are 'L2' or 'L3'.

Note-

The Coral Reef Plan also provides for these fishery symbols.

#### 403 Fishery area

The fishery area consists of all tidal waters within the following boundary—

- from the northern tip of Cape York along latitude 10°41' south, to longitude 145° east
- to latitude 13° south, longitude 145° east
- to latitude 15° south, longitude 146° east
- to latitude 17°30' south, longitude 147° east
- to latitude 21° south, longitude 152°55' east
- to latitude 24°30' south, longitude 154° east
- along latitude 24°30′ south to the mainland shore
- along the shore to the northern tip of Cape York at latitude 10°41' south.

#### 404 What fish may be taken

Fin fish, other than barramundi, spanish mackerel or regulated coral reef fin fish, may be taken under the licence.

#### 405 Permitted ways of taking fin fish

- (1) Fin fish may only be taken by using fishing lines.
- (2) A person must not use more than 3 fishing lines at a time.
- (3) The total number of hooks or lures attached to the lines must not be more than 6.

Example—

A person might use—

- (a) 1 fishing line with 6 hooks attached to it; or
- (b) 3 fishing lines with 1 lure attached to 2 of the lines and 4 hooks attached to the other line.

#### 406 Use of primary boats

A primary boat must not be longer than 20m.

#### 407 Use of tender boats

- (1) A tender boat must not be used further than 5n miles from its primary boat.
- (2) Subsection (1) does not apply if the tender boat and its primary boat are located on the same reef.

## 408 Permitted distance for an assistant fisher to be under direction

(1) If a commercial fisher and an assistant fisher are on separate commercial fishing boats, the permitted distance for the assistant fisher to be under direction of the commercial fisher is 5n miles.

[s 409]

(2) However, any distance is permitted if the boats are located on the same reef

# Part 3 Line fishery (Gulf of Carpentaria—spanish mackerel and other fin fish) ('L4')

## 409 What is the line fishery (Gulf of Carpentaria—spanish mackerel and other fin fish)

The *line fishery* (Gulf of Carpentaria—spanish mackerel and other fin fish) is activities by way of fishing—

- (a) in the fishery area mentioned in section 411; and
- (b) under the authorisations and conditions stated in this part.

#### 410 Fishery symbol

The fishery symbol for the fishery is 'L4'.

#### 411 Fishery area

The fishery area consists of all tidal waters in the Gulf of Carpentaria south of latitude 10°48' south.

#### 412 What fish may be taken

Fin fish, other than the following fish, may be taken under the licence—

- (a) barramundi;
- (b) black jewfish;
- (c) blue threadfin;

- (d) giant queenfish;
- (e) king threadfin;
- (f) scaly jewfish;
- (g) silver javelin.

#### 413 Permitted ways of taking fin fish

- (1) Fish may only be taken by using fishing lines.
- (2) A person must not use more than 3 fishing lines at a time.
- (3) The total number of hooks or lures attached to the lines must not be more than 6.

Example—

A person might use—

- (a) 1 fishing line with 6 hooks attached to it; or
- (b) 3 fishing lines with 1 lure attached to 2 of the lines and 4 hooks attached to the other line.

#### 414 Use of primary boats

A primary boat must not be longer than 20m.

#### 415 Use of tender boats

A tender boat must not be used more than 10n miles from its primary boat.

## 416 Permitted distance for an assistant fisher to be under direction

If a commercial fisher and an assistant fisher are on separate commercial fishing boats, the permitted distance for the assistant fisher to be under direction of the commercial fisher is 10n miles

## Part 4 Line fishery (south Queensland) ('L6', 'L7')

#### 417 What is the line fishery (south Queensland)

The *line fishery* (south Queensland) is activities by way of fishing—

- (a) in the fishery area mentioned in section 419; and
- (b) under the authorisations and conditions stated in this part.

#### 418 Fishery symbols

The fishery symbols for the fishery are 'L6' or 'L7'.

Note—

The Coral Reef Plan also provides for these fishery symbols.

#### 419 Fishery area

The fishery area consists of all tidal waters east of the territorial sea baseline and south of latitude 25° south.

#### 420 What fish may be taken

Fin fish, other than barramundi, spanish mackerel or regulated coral reef fin fish, may be taken under the licence.

#### 421 Permitted ways of taking fin fish

- (1) Fin fish may only be taken by using fishing lines.
- (2) A person must not use more than 3 fishing lines at a time.
- (3) The total number of hooks or lures attached to the lines must not be more than 6.

#### Example—

A person might use—

- (a) 1 fishing line with 6 hooks attached to it; or
- (b) 3 fishing lines with 1 lure attached to 2 of the lines and 4 hooks attached to the other line.

### 422 Use of primary boats

A primary boat must not be longer than 20m.

#### 423 Use of tender boats

A tender boat must not be used more than 5n miles from its primary boat.

### 424 Permitted distance for an assistant fisher to be under direction

If a commercial fisher and an assistant fisher are on separate commercial fishing boats, the permitted distance for the assistant fisher to be under direction of the commercial fisher is 5n miles.

# Part 5 Line fishery (multiple hook—east coast) ('L8')

### 425 What is the line fishery (multiple hook—east coast)

The *line fishery (multiple hook—east coast)* is activities by way of fishing—

- (a) in the fishery area mentioned in section 427; and
- (b) under the authorisations and conditions stated in this part.

### 426 Fishery symbol

The fishery symbol for the fishery is 'L8'.

### 427 Fishery area

The fishery area consists of all tidal waters deeper than 200m that are east of longitude 142°31'49" east and the 200m bathometric line.

### 428 What fish may be taken

Fin fish, other than barramundi, snapper, spanish mackerel or regulated coral reef fin fish, may be taken under the licence.

### 429 Permitted ways of taking fin fish

- (1) Fin fish may only be taken by using a line that is—
  - (a) weighted so the line is vertical while it is being used in water (a *drop line*); or
  - (b) anchored to the bed of a body of water in which the line is being used (a *bottom set line*).
- (2) A person must be within 100m of a line or group of lines while they are in use.
- (3) A bottom set line and a drop line must not be used at the same time.

### 430 Use of drop lines

- (1) A drop line must not have more than 50 hooks attached to it.
- (2) No more than 6 drop lines may be used at a time.
- (3) Each drop line must have attached to it a light coloured float that is at least 30cm in all its dimensions.

#### 431 Use of bottom set lines

- (1) A bottom set line must not have more than 300 hooks attached to it.
- (2) No more than 3 bottom set lines may be used at a time.
- (3) However, if more than 1 bottom set line is used, the combined number of hooks on the lines must not be more than 300.
- (4) Each end of a bottom set line must have attached to it a light coloured float that is at least 30cm in all its dimensions.

### 432 Use of primary boats

A primary boat must not be longer than 20m.

#### 433 Use of tender boats

A tender boat must not be used more than 800m from its primary boat.

### 434 Permitted distance for an assistant fisher to be under direction

If a commercial fisher and an assistant fisher are on separate commercial fishing boats, the permitted distance for the assistant fisher to be under direction of the commercial fisher is 800m.

### **Chapter 9** Commercial net fisheries

# Part 1 General netting and ocean beach fisheries ('K1' to 'K8')

# Division 1 Net fishery (general netting and ocean beach—area 1) ('K1')

## What is the net fishery (general netting and ocean beach—area 1)

The *net fishery (general netting and ocean beach—area 1)* is activities by way of fishing in only 1 of the following at any one time—

- (a) the fishery area mentioned in section 437 under the authorisations and conditions stated in division 9;
- (b) the fishery area mentioned in section 470 under the authorisations and conditions stated in part 2.

### 436 Fishery symbol

The fishery symbol for the fishery is 'K1'.

### 437 Fishery area

The fishery area under section 435(a) consists of all tidal waters within 400m of a line—

- from a point on the shore at the State's border with New South Wales along the shore to the seaward tip of the southern breakwater wall of the Gold Coast Seaway
- to the seaward tip of the northern breakwater wall of the Gold Coast Seaway

• along South Stradbroke Island's eastern shore to 1km north of the northern breakwater wall of the Gold Coast Seaway on South Stradbroke Island.

## Division 2 Net fishery (general netting and ocean beach—area 2) ('K2')

### 438 What is the *net fishery (general netting and ocean beach—area 2)*

The *net fishery* (*general netting and ocean beach—area 2*) is activities by way of fishing in only 1 of the following at any one time—

- (a) the fishery area mentioned in section 440 under the authorisations and conditions stated in division 9;
- (b) the fishery area mentioned in section 470 under the authorisations and conditions stated in part 2.

### 439 Fishery symbol

The fishery symbol for the fishery is 'K2'.

### 440 Fishery area

The fishery area under section 438(a) consists of all tidal waters within 400m of a line—

- from a point on the shore 1km south of the southern breakwater wall of the Gold Coast Seaway along the shore to the seaward tip of the breakwater wall
- to the seaward tip of the northern breakwater wall of the Gold Coast Seaway
- along South Stradbroke Island's eastern shore to the island's north eastern tip.

# Division 3 Net fishery (general netting and ocean beach—area 3) ('K3')

## 441 What is the *net fishery* (general netting and ocean beach—area 3)

The *net fishery* (*general netting and ocean beach—area 3*) is activities by way of fishing in only 1 of the following at any one time—

- (a) the fishery area mentioned in section 443 under the authorisations and conditions stated in division 9:
- (b) the fishery area mentioned in section 470 under the authorisations and conditions stated in part 2.

### 442 Fishery symbol

The fishery symbol for the fishery is 'K3'.

### 443 Fishery area

The fishery area under section 441(a) consists of all tidal waters within 400m of a line—

- from North Stradbroke Island's south-eastern tip
- along North Stradbroke Island's eastern and northern shores to the island's north-western tip.

## Division 4 Net fishery (general netting and ocean beach—area 4) ('K4')

## 444 What is the net fishery (general netting and ocean beach—area 4)

The *net fishery* (*general netting and ocean beach—area 4*) is activities by way of fishing in only 1 of the following at any one time—

- (a) the fishery area mentioned in section 446 under the authorisations and conditions stated in division 9;
- (b) the fishery area mentioned in section 470 under the authorisations and conditions stated in part 2.

### 445 Fishery symbol

The fishery symbol for the fishery is 'K4'.

### 446 Fishery area

The fishery area under section 444(a) consists of all tidal waters within 400m of a line from the southern tip of Moreton Island along the island's eastern and northern shores to Comboyuro Point.

## Division 5 Net fishery (general netting and ocean beach—area 5) ('K5')

## 447 What is the *net fishery (general netting and ocean beach—area 5)*

The *net fishery* (*general netting and ocean beach—area 5*) is activities by way of fishing in only 1 of the following at any one time—

- (a) the fishery area mentioned in section 449 under the authorisations and conditions stated in division 9;
- (b) the fishery area mentioned in section 470 under the authorisations and conditions stated in part 2.

### 448 Fishery symbol

The fishery symbol for the fishery is 'K5'.

### 449 Fishery area

The fishery area under section 447(a) consists of all tidal waters within 400m of a line—

- from the F\u2228B sign at the southern end of South Esplanade, Bongaree, Bribie Island
- along Bribie Island's western, southern and eastern shores to latitude 26°49.5' south where it intersects the eastern shore of Bribie Island.

## Division 6 Net fishery (general netting and ocean beach—area 6) ('K6')

## 450 What is the *net fishery (general netting and ocean beach—area 6)*

The *net fishery* (*general netting and ocean beach—area 6*) is activities by way of fishing in only 1 of the following at any one time—

- (a) the fishery area mentioned in section 452 under the authorisations and conditions stated in division 9;
- (b) the fishery area mentioned in section 470 under the authorisations and conditions stated in part 2.

### 451 Fishery symbol

The fishery symbol for the fishery is 'K6'.

### 452 Fishery area

The fishery area under section 450(a) consists of all tidal waters within 400m of a line—

- from latitude 26°48.38' south, longitude 153°08.36' east (the groyne at the southern end of Kings Beach)
- along the shore to the eastern tip of Point Cartwright.

# Division 7 Net fishery (general netting and ocean beach—area 7) ('K7')

## 453 What is the *net fishery (general netting and ocean beach—area 7)*

The *net fishery* (*general netting and ocean beach—area 7*) is activities by way of fishing in only 1 of the following at any one time—

- (a) the fishery area mentioned in section 455 under the authorisations and conditions stated in division 9:
- (b) the fishery area mentioned in section 470 under the authorisations and conditions stated in part 2.

### 454 Fishery symbol

The fishery symbol for the fishery is 'K7'.

### 455 Fishery area

The fishery area under section 453(a) consists of all tidal waters within 400m of a line from the eastern tip of Point Cartwright along the shore to the eastern tip of Noosa Heads.

# Division 8 Net fishery (general netting and ocean beach—area 8) ('K8')

## 456 What is the *net fishery (general netting and ocean beach—area 8)*

The *net fishery* (*general netting and ocean beach—area 8*) is activities by way of fishing in only 1 of the following at any one time—

(a) the fishery area mentioned in section 458 under the authorisations and conditions stated in division 9:

(b) the fishery area mentioned in section 470 under the authorisations and conditions stated in part 2.

#### 457 Fishery symbol

The fishery symbol for the fishery is 'K8'.

### 458 Fishery area

The fishery area under section 456(a) consists of all tidal waters within 400m of—

- (a) a line from—
  - the eastern tip of Noosa Heads along the shore to the eastern tip of Inskip Point
  - to the southern tip of Fraser Island
  - along Fraser Island's eastern shore to the island's northern tip; and
- (b) the shore of Breaksea Spit.

## Division 9 Authorisations and conditions of licences for ocean beach fisheries

### 459 Application of div 9

- (1) This division applies to a licence under which fish may be taken in a commercial fishery under part 1.
- (2) However, if fish are taken under part 2, the authorisations and conditions under part 2 apply to the licence instead of this division.

### 460 What fish may be taken

Any fish, other than barramundi or regulated coral reef fin fish, may be taken under the licence.

Note-

See, however, section 208 (Authorisations subject to regulation, management plans and authorities).

#### 461 Who may take fish

- (1) Subject to subsections (2) and (3), fish may be taken only by—
  - (a) a commercial fisher; and
  - (b) at least 2, but no more than 4, assistant fishers.
- (2) Subsection (3) applies, if—
  - (a) fish are taken by 2 or more commercial fishers jointly using 1 or more primary boats and seine nets; and
  - (b) each of the primary boats may be used in the fishery under a commercial fishing boat licence.
- (3) The maximum number of assistant fishers is 4 for each commercial fisher.

### 462 Permitted ways of taking fish

Fish may only be taken by using seine nets.

### 463 Fishery period

Fish may only be taken from 1 April to 31 August.

### 464 Use of seine nets in original fishery area

A seine net may be used in an original ocean beach fishery area only if the net—

- (a) is no longer than 500m; and
- (b) has—
  - (i) a mesh size of at least 12mm but no more than 70mm; and

(ii) a drop of at least 150 meshes for at least half of its length.

### 465 Use of primary boats

A primary boat must not be longer than 14m.

#### 466 Use of tender boats

A tender boat must not be used more than 800m from its primary boat.

### 467 Permitted distance for an assistant fisher to be under direction

The permitted distance for an assistant fisher to be under direction of a commercial fisher is 800m.

# Part 2 Net fishery (east coast no. 1) ('K1'-'K8', 'N1', 'N2', 'N4', 'N10')

### Division 1 Definition

### 468 What is the net fishery (east coast no. 1)

The *net fishery* (east coast no. 1) is activities by way of fishing—

- (a) in the fishery area mentioned in section 470; and
- (b) under the authorisations and conditions stated in this part.

Note—

The fishery area and authorisations and conditions are also applied under the following commercial fisheries—

- the general netting and ocean beach fisheries under sections 435, 438, 441, 444, 447, 450, 453 and 456
- the net fishery east coast (no. 2) under section 493
- the net fishery east coast (no. 3) under section 508
- the net fishery east coast (no. 4) under section 522.

### Division 2 Fishery symbols and area

#### 469 Fishery symbols

The fishery symbols for the fishery are 'K1', 'K2', 'K3', 'K4', 'K5', 'K6', 'K7', 'K8', 'N1', 'N2', 'N4' or 'N10'.

### 470 Fishery area

The fishery area consists of all tidal waters east of longitude 142°31'49" east, other than tidal waters of waterways that flow to the sea west of longitude 142°31'49" east.

### Division 3 Taking fish

### 471 What fish may be taken

Any fish, other than barramundi or regulated coral reef fin fish, may be taken under the licence.

Note—

See, however, section 208 (Authorisations subject to regulation, management plans and authorities).

### 472 Permitted ways of taking fish

- (1) Fish may be taken only by using—
  - (a) mesh nets in the way stated in divisions 4, 5 and 7; or
  - (b) set pocket nets in the way stated in division 6.

- (2) Unless otherwise stated in this part, a net that is neither fixed nor hauled must not be used, and a set mesh net must not be set—
  - (a) in a marked navigation channel; or
  - (b) within—
    - (i) 400m of a jetty or wharf; or
    - (ii) 100m of another net that is being used.
- (3) Only 1 net may be used at a time to take fish.
- (4) Despite subsection (3), a single net may be split into 2 or more pieces after the fish are taken, to remove the fish from the net.
- (5) Only 1 part of a general purpose mesh net may be fixed while it is being used in offshore waters.
- (6) One end of a mesh net may be fixed temporarily while shooting or hauling the net.
- (7) Unless otherwise stated in this part, a person using a mesh net must remain on a boat floating on the water within 100m of the net unless the person is setting or retrieving the net.

# Division 4 Use of mesh or seine nets in particular areas within the fishery area

### 473 Use of seine nets to take prawns in Lake Weyba

- (1) A seine net may be used in Lake Weyba only if it is no longer than 25m and has a mesh size of at least 25mm.
- (2) However, a seine net may only be used to take prawns in the lake.

### 474 Use of mesh nets in Lakes Cootharaba, Cooroibah and Weyba

A mesh net may be used in Lake Cootharaba, Cooroibah or Weyba only if it is no longer than 1500m and has a mesh size of at least 50mm but no more than 175mm.

### 475 Use of seine nets to take prawns north of the Mary River

- (1) A seine net may be used in waters north of the northern bank of the Mary River only if the net—
  - (a) is no longer than 100m; and
  - (b) has a pocket extending over no more than one-quarter of the length of the net; and
  - (c) has a mesh size of at least 31mm in the pocket and at least 45mm in the rest of the net.
- (2) However, a seine net may only be used to take prawns in the waters.

### 476 Use of general purpose mesh nets south of Baffle Creek

- (1) This section applies for using a general purpose mesh net in waters south of the northern bank of Baffle Creek.
- (2) A general purpose mesh net may be used in the waters only if the net—
  - (a) is no longer than 800m; and
  - (b) has a mesh size of at least 50mm (other than in a back net), but no more than 165mm.
- (3) A back net may be used with a general purpose mesh net if it has a mesh size of no less than 25mm and no more than 50mm.
- (4) Despite subsection (2), a general purpose mesh net must not be used in an original ocean beach fishery area from 1 April to 31 August.

### 477 Use of general purpose mesh nets north of Baffle Creek

- (1) This section applies for using a general purpose mesh net in waters north of the northern bank of Baffle Creek.
- (2) A general purpose mesh net may be used in the waters only if the net—
  - (a) is no longer than 400m; and
  - (b) has a mesh size of at least 50mm but no more than 165mm
- (3) From midday on 1 November to midday on 1 February a general purpose mesh net may be used in a waterway or in nearshore waters only if it has a mesh size of at least 50mm but no more than 115mm.

## 479 Use of nets that are neither fixed nor hauled in offshore waters of Keppel Bay

- (1) This section applies for using a net that is neither fixed nor hauled in offshore waters in Keppel Bay west of a line from Cape Capricorn to Water Park Point.
- (2) If all of the net is used within the waters, the net must—
  - (a) be no longer than 200m; and
  - (b) have a mesh size of at least 160mm but no more than 165mm.

## 480 Use of nets that are neither fixed nor hauled in offshore waters—generally

- (1) This section applies for using a net that is neither fixed nor hauled in offshore waters, other than the waters mentioned in section 479.
- (2) If all of the net is used within the waters, the net must—
  - (a) be no longer than 600m; and
  - (b) have a mesh size of at least 160mm but no more than 165mm.

- (3) The net must not be used in—
  - (a) the waters north of Cape Flattery from midday 1 November to midday 1 February; or
  - (b) an original ocean beach fishery area from 1 April to 31 August.

### 481 Use of general purpose mesh nets in nearshore waters

Both ends of a general purpose mesh net may be fixed for no more than 2 hours if—

- (a) the net has a mesh size of at least 50mm but no more than 115mm; and
- (b) each end of the net remains in nearshore waters or on a foreshore while the net is being used; and
- (c) the commercial fisher using the net remains on a boat floating on the water and within 100m of the net while the net is being used.

### 482 Use of general purpose mesh nets in rivers and creeks

- (1) A general purpose mesh net may be used in rivers and creeks only if the net—
  - (a) has a mesh size of at least 50mm but no more than 165mm; and
  - (b) is no longer than—
    - (i) 400m; or
    - (ii) if the net is a seine net—200m.
- (2) Both ends of a general purpose mesh net may be fixed for up to 1 hour if—
  - (a) the mesh size of the net is no more than 75mm; and
  - (b) the net is being used in rivers or creeks between Cape Gloucester and the northern bank of St. Lawrence Creek.

- (3) Both ends of a general purpose mesh net may be fixed if it is being used in a river or creek between the northern bank of Baffle Creek and the southern bank of Kauri Creek.
- (4) Only 1 end of a general purpose mesh net may be fixed if it is used in a river or creek south of the southern bank of Kauri Creek.
- (5) No part of a general purpose mesh net may be fixed if it is used in a river or creek north of the northern bank of Baffle Creek, other than a river or creek mentioned in subsection (2)(b).

# Division 5 Use of set mesh nets in particular areas within the fishery area

### 483 Use of set mesh nets in offshore waters south of Baffle Creek

- (1) A set mesh net may be used in offshore waters south of the northern bank of Baffle Creek only if the net—
  - (a) is no longer than 600m; and
  - (b) has a mesh size of at least 100mm but no more than 165mm; and
  - (c) the commercial fisher using the net remains on a boat floating on the water and within 200m of the net while the net is being used.
- (2) Despite subsection (1), the net must not be used in an original ocean beach fishery area from 1 April to 31 August.

### 484 Use of set mesh nets in offshore waters of Keppel Bay

A set mesh net may be used in offshore waters of Keppel Bay west of a line from Water Park Point to Cape Capricorn only—

(a) if the net—

- (i) is no longer than 200m; and
- (ii) has a mesh size of at least 160mm but no more than 165mm; and
- (b) the commercial fisher using the net remains on a boat floating on the water and within 200m of the net while the net is being used.

### 485 Use of set mesh nets in offshore waters north of Baffle Creek

- (1) This section applies for using a set mesh net in offshore waters north of Baffle Creek, other than the waters mentioned in section 484.
- (2) A set mesh net may be used in the waters only if—
  - (a) the net—
    - (i) is no longer than 600m; and
    - (ii) has a mesh size of at least 160mm but no more than 165mm; and
  - (b) the commercial fisher using the net remains on a boat floating on the water and within 200m of the net while the net is being used.
- (3) Despite subsection (2), a set mesh net must not be used in waters north of Cape Flattery from midday 1 November to midday 1 February.

# Division 6 Use of set pocket nets in particular areas within the fishery area

### 487 Use of set pocket nets in rivers

- (1) A set pocket net may be used in the following waters only if it is no longer than 10m and has a mesh size of at least 25mm—
  - (a) the Fitzroy, Kolan, Burnett, Albert and Logan rivers;

- (b) the following waters of the Mary River—
  - (i) the waters between longitude 152°46.22' east and the Old Bruce Highway Bridge;
  - (ii) the waters between the lines between the following places marked by F\Delta B signs—
    - longitude 152°46.67' east on the northern bank and longitude 152°46.83' east on the southern bank
    - longitude 152°51.74' east on the northern bank (near 'Tandora') and longitude 152°51.71' east on the shore of Crab Island (Meteor Point)
    - longitude 152°51.62' east on the shore of Crab Island and longitude 152°51.95' east on the southern bank.
- (2) However, a set pocket net may only be used to take prawns in the waters.
- (3) A set pocket net must not be set within 20m of a jetty or wharf or 100m of another net that is in use.
- (4) More than 1 set pocket net may be attached to a head rope if the combined length of the nets is no more than 10m.
- (5) The closed end of the pocket of a set pocket net must be marked on the surface of the water by a yellow float that is at least 8cm in all its dimensions.
- (6) A person using a set pocket net is not required to be within 100m of it.
- (7) Anything used to set a set pocket net must be removed from the water after the net is taken from the water.
- (8) However, subsection (7) does not apply for using a set pocket net in the waters mentioned in subsection (1)(b).
- (9) In this section—

*head rope* means that part of a set pocket net from which the meshes of the net are suspended.

#### Division 7 Other conditions

### 489 Use of primary boats

- (1) A primary boat must not be longer than 14m.
- (2) Despite subsection (1), section 517 applies if the fishery symbol 'N4' is written on the licence.

#### 490 Use of tender boats

A tender boat must not be used more than 800m from its primary boat.

### 491 Permitted distance for an assistant fisher to be under direction

The permitted distance for an assistant fisher to be under direction of a commercial fisher is 800m.

### 492 Marking nets

- (1) A mesh net must be marked by—
  - (a) light coloured floats no more than 20m apart along its length; and
  - (b) a white float—
    - (i) at least 15cm in all its dimensions; and
    - (ii) with the commercial fisher's name written on it at one end of the net.
- (2) A set mesh net or a net that is neither fixed nor hauled used in offshore waters must also be marked by—

- (a) a pole, with an orange flag on it at least 2m above the water, attached to one end of the net; and
- (b) light coloured floats, each not less than 15cm in all its dimensions, no more than 100m apart along the length of the net.
- (3) Despite subsections (1)(a) and (2)(b), floats are not required along the length of a set mesh net used in offshore waters deeper than its drop if no part of the net is on the surface at any time.
- (4) Also, if a set mesh net or a net that is neither fixed nor hauled is used at night, the net must be marked by—
  - (a) if the combined length of the net and equipment used to set it is no more than 50m—
    - (i) a white light, visible at least 400m in all directions from the light, at one end of the net; and
    - (ii) a reflectorised float, at least 15cm in all its dimensions, at the other end of the net;
  - (b) if the combined length of the net and equipment used to set it is more than 50m—a white light, visible at least 400m in any direction from the light, at both ends of the net.

# Part 3 Net fishery (east coast no. 2) ('N2')

### 493 What is the net fishery (east coast no. 2)

The *net fishery* (*east coast no.* 2) is activities by way of fishing in only 1 of the following at any one time—

(a) the fishery area mentioned in section 495 under the authorisations and conditions stated in this part;

(b) the fishery area mentioned in section 470 under the authorisations and conditions stated in part 2.

### 494 Fishery symbol

The fishery symbol for the fishery is 'N2'.

### 495 Fishery area

The fishery area under section 493(a) consists of all tidal waters east of longitude 142°31'49" east and north of the southern bank of Kauri Creek, other than tidal waters of waterways that flow to the sea west of longitude 142°31'49" east.

### 496 What fish may be taken

Any fish, other than regulated coral reef fin fish, may be taken under the licence.

Note—

See, however, section 208 (Authorisations subject to regulation, management plans and authorities).

### 497 Permitted ways of taking fish

- (1) Fish may only be taken using set mesh nets.
- (2) Unless otherwise stated in this part, a set mesh net must not be set within 100m of another net that is being used.
- (3) Despite subsection (2), a person using more than 1 set mesh net, other than in a river or creek, may set the nets within 100m of each other.
- (4) Unless otherwise stated in this part, a person using the net must not be more than 800m from the net or, if more than one net is set, within 800m of the first or last net or between the nets.

### 497A Use of set mesh nets in nearshore waters between Burnett River and Baffle Creek

- (1) A set mesh net may be used in nearshore waters between the northern bank of the Burnett River and the northern bank of Baffle Creek only if the net—
  - (a) is no longer than 120m; and
  - (b) has—
    - (i) a mesh size of at least 100mm but no more than 215mm; and
    - (ii) a drop of no more than 50 meshes.
- (2) A set mesh net must not be used within 200m of a jetty or wharf.
- (3) A set mesh net must not be used from midday on 1 September to midday on 1 February.

### 498 Use of set mesh nets in nearshore waters between Baffle Creek and Cape Flattery

- (1) A set mesh net may be used in nearshore waters between the northern bank of Baffle Creek and Cape Flattery.
- (2) No part of a set mesh net used in nearshore waters around Girt Island may be more than 1km from the shore of Girt Island at low water.
- (3) A set mesh net used in any nearshore waters in the fishery area must have 1 part of the net in nearshore waters or on a foreshore while the net is being used.
- (4) A set mesh net must be no longer than 600m and must have a mesh size of at least 100mm but no more than 215mm.
- (5) However, if a set mesh net is used from midday 1 November to midday 1 February in nearshore waters north of the northern bank of St. Lawrence Creek, the mesh size of the net must not be more than 115mm.

- (6) A person may set up to 3 set mesh nets if their combined length is no more than 600m and the distance between the first and last net is no more than 1n mile.
- (7) A set mesh net must not be set within 200m of a jetty, wharf or another net that is being used.

### 499 Use of set mesh nets in rivers and creeks between Kauri Creek and Cape Flattery

- (1) A set mesh net may be used in rivers and creeks between the southern bank of Kauri Creek and Cape Flattery only if the net—
  - (a) is no longer than 120m; and
  - (b) has—
    - (i) a mesh size of at least 150mm but no more than 215mm; and
    - (ii) a drop of no more than 50 meshes.
- (2) A set mesh net must not be used within 400m of a jetty or wharf.
- (3) No more than 3 set mesh nets may be set if their combined length is no more than 360m and the distance between the first and last net is no more than 1n mile.
- (4) A set mesh net must not be used from midday 1 November to midday 1 February in rivers and creeks north of the northern bank of Baffle Creek.
- (5) Despite subsection (1)(b)(i), from midday 1 May to midday 31 August, 1 (but no more than 1) of the set mesh nets used under this section may have a mesh size of at least 125mm but no more than 215mm.

## 502 Use of set mesh nets in rivers and creeks north of Cape Flattery

(1) A set mesh net may be used in rivers and creeks north of Cape Flattery only if the net—

- (a) is no longer than 120m; and
- (b) has a mesh size of at least 150mm but no more than 215mm and a drop of no more than 50 meshes.
- (2) No more than 6 set mesh nets may be set if their combined length is no more than 360m and the distance between the first and last net is no more than 1n mile.
- (3) A set mesh net must not be used within 400m of a jetty or wharf.
- (4) A set mesh net must not be used from midday on 1 November to midday on 1 February.

## 503 Use of set mesh nets in nearshore waters north of Cape Flattery

- (1) A set mesh net may be used in nearshore waters north of Cape Flattery only if it is no longer than 600m and has a mesh size of at least 150mm but no more than 215mm.
- (2) A part of the set mesh net must be in nearshore waters or on a foreshore while the net is being used.
- (3) No more than 6 mesh nets may be set if their combined length is no more than 600m and the distance between the first and last net is no more than 1n mile.
- (4) A set mesh net must not be used within 200m of a jetty or wharf.
- (5) A set mesh net must not be used from midday on 1 November to midday on 1 February.

### 504 Use of primary boats

- (1) A primary boat must not be longer than 14m.
- (2) Despite subsection (1), section 517 applies if the fishery symbol 'N4' is written on the licence.

#### 505 Use of tender boats

- (1) A tender boat must not be used more than 800m from its primary boat.
- (2) However, if more than 1 net is used, a tender boat may be used within 800m of the first or last net or between the nets.
- (3) Subsection (2) only applies if the primary boat is also within 800m of the first or last net or between the nets.

### 506 Permitted distance for an assistant fisher to be under direction

- (1) The permitted distance for an assistant fisher to be under direction of a commercial fisher is 800m.
- (2) However, if more than 1 net is used, the assistant fisher is taken to be within the permitted distance if the fisher is within 800m of the first or last net or between the nets.
- (3) Subsection (2) only applies if the commercial fisher is also within 800m of the first or last net or between the nets.

### 507 Marking nets

- (1) A set mesh net used during the day must be marked by—
  - (a) light coloured floats no more than 20m apart along its length; and
  - (b) a white float—
    - (i) at least 15cm in all its dimensions; and
    - (ii) with the commercial fisher's name written on the end of the net farthest from the shore.
- (2) A set mesh net used at night must also be marked by—
  - (a) if the combined length of the net and equipment used in setting it is no more than 50m—

- (i) a white light, visible at least 400m in all directions from the light, at its end farthest from the shore; and
- (ii) a reflectorised float, at least 15cm in all its dimensions, at the end of the net nearest the shore; and
- (b) if the combined length of the net and equipment used to set it is more than 50m—a white light, visible at least 400m in any direction from the light, at both ends of the net.

# Part 4 Net fishery (east coast no. 3) ('N4')

### Division 1 Definition

### 508 What is the net fishery (east coast no. 3)

The *net fishery* (*east coast no. 3*) is activities by way of fishing in only 1 of the following at any one time—

- (a) the fishery area mentioned in section 510 under the authorisations and conditions stated in this part;
- (b) the fishery area mentioned in section 470 under the authorisations and conditions stated in part 2, other than sections 473, 474, 475 and 487.

### Division 2 Fishery symbol and area

### 509 Fishery symbol

The fishery symbol for the fishery is 'N4'.

### 510 Fishery area

The fishery area under section 508(a) consists of all offshore waters deeper than 20m deep east of longitude 142°31'49" east and north of latitude 26° south.

### Division 3 Taking fish

### 511 What fish may be taken

Any fish, other than barramundi or regulated coral reef fin fish, may be taken under the licence.

Note-

See, however, section 208 (Authorisations subject to regulation, management plans and authorities).

### 512 Permitted ways of taking fish

- (1) Fish may only be taken using set mesh nets or nets that are neither fixed nor hauled.
- (2) A net mentioned in subsection (1) must have a mesh size of at least 160mm but no more than 165mm.
- (3) Unless otherwise stated in this part, a net that is neither fixed nor hauled must not be used and a set mesh net must not be set—
  - (a) in a marked navigation channel; or
  - (b) within—
    - (i) 400m of a jetty or wharf; or
    - (ii) 100m of another net that is being used.

### Division 4 Use of mesh nets

## 513 Use of nets that are neither fixed nor hauled in Keppel Bay

A net that is neither fixed nor hauled may be used in Keppel Bay west of a line from Cape Capricorn to Water Park Point only if—

- (a) the net is no longer than 200m; and
- (b) the commercial fisher using the net remains on a boat floating on the water and within 100m of the net while the net is being used.

#### 514 Use of nets that are neither fixed nor hauled

- (1) This section applies for using a net that is neither fixed nor hauled in the fishery area mentioned in section 510, other than the waters mentioned in section 513.
- (2) A net that is neither fixed nor hauled may be used in the waters only if—
  - (a) the net is no longer than 1200m; and
  - (b) the commercial fisher using the net remains on a boat floating on the water and within 100m of the net while the net is being used.
- (3) Despite subsection (2), a net that is neither fixed nor hauled must not be used in the waters north of Cape Flattery from midday 1 November to midday 1 February.

### 515 Use of set mesh nets in Keppel Bay

A set mesh net may be used in offshore waters of Keppel Bay west of a line from Water Park Point to Cape Capricorn only if—

(a) the net is no longer than 200m; and

(b) the commercial fisher using the net remains on a boat floating on the water and within 200m of the net while the net is being used.

#### 516 Use of set mesh nets in offshore waters

- (1) This section applies for using a set mesh net in the fishery area mentioned in section 510, other than the waters mentioned in section 515.
- (2) A set mesh net may be used in the waters only if—
  - (a) the net is no longer than 1200m; and
  - (b) the commercial fisher using the net remains on a boat floating on the water and within 200m of the net while the net is being used.
- (3) Despite subsection (2), a set mesh net must not be used in the waters north of Cape Flattery from midday 1 November to midday 1 February.

### Division 5 Other conditions

### 517 Use of primary boats

A primary boat must not be longer than 16m.

#### 518 Use of tender boats

A tender boat must not be used more than 800m from its primary boat.

### 519 Permitted distance for an assistant fisher to be under direction

The permitted distance for an assistant fisher to be under direction of a commercial fisher is 800m.

### 520 Marking nets

- (1) A net must be marked—
  - (a) at one end, by a white float—
    - (i) at least 15cm in all its dimensions; and
    - (ii) with the commercial fisher's name written on it;
  - (b) by a pole, with an orange flag on it at least 2m above the water, attached to one end of the net; and
  - (c) by light coloured floats no more than 20m apart along its length; and
  - (d) by surface floats no more than 100m apart along its length each of which is at least 15cm in all its dimensions.
- (2) Despite subsection (1)(c) and (d), surface floats are not required along the length of a set mesh net that is used in offshore waters deeper than its drop if no part of the net is on the surface at any time.
- (3) Also if a net is used at night it must be marked by—
  - (a) if the combined length of the net and equipment used to set it is no more than 50m—
    - (i) a white light, visible at least 400m in all directions from the light, at one end of the net; and
    - (ii) a reflectorised float, at least 15cm in all its dimensions, at the other end of the net; or
  - (b) if the combined length of the net and equipment used to set it is more than 50m—a white light, visible at least 400m in any direction from the light, at both ends of the net.

### 521 VMS equipment requirements

A licence holder or person in control of a boat identified in the licence must ensure that VMS equipment is installed,

maintained and used on the boat in compliance with the VMS equipment requirements.

Note—

See chapter 14, part 7 (VMS equipment requirements).

# Part 4A Net fishery (east coast no. 4) ('N10')

### 522 What is the *net fishery (east coast no. 4)*

The *net fishery* (*east coast no. 4*) is activities by way of fishing in only 1 of the following at any one time—

- (a) the fishery area mentioned in section 524, under the authorisations and conditions stated in this part;
- (b) the fishery area mentioned in section 470, under the authorisations and conditions stated in part 2.

### 523 Fishery symbol

The fishery symbol for the fishery is 'N10'.

### 524 Fishery area

The fishery area under section 522(a) consists of foreshore waters, other than foreshore waters of a river or creek in the following areas—

- (a) foreshores of Moreton Bay on the mainland between F↑B signs at each of the following places—
  - Little Rocky Point and about 800m south of Point Talburpin
  - about 800m either side of Moogurrapum Creek, Redland Bay

- Point Halloran and about 700m south of Oyster Point
- about 800m south of the southern bank of Hilliards Creek and about 1km south of Wellington Point
- the eastern shore of Fisherman Island and about 800m north of Wynnum Creek (including the Boat Passage foreshore but not the Brisbane River foreshore)
- Juno Point and the northern bank of Serpentine Creek
- the western end of Sunnyside Road, Scarborough and about 100m south of the seaward end of Seaview Parade, Deception Bay
- the boat ramp at the department's Fisheries Research Laboratory at Deception Bay and the southern bank of the Caboolture River;
- (b) foreshores of Moreton Bay island, other than the western foreshore of Cassim Island and the southern foreshore of King Island, north of the following lines—
  - from Little Rocky Point
  - to the southern tip of Russell Island
  - to the nearest point on the western shore of North Stradbroke Island;
- (c) Tin Can Inlet, Pelican Bay and Tin Can Bay between the following lines—
  - a line from the northern bank of Snapper Creek to the southern bank of Carlo Creek
  - a line from the southern bank of Kauri Creek to Inskip Point;
- (d) Great Sandy Strait and Wide Bay Harbour between the following lines—

- a line from the northern bank of Kauri Creek to Hook Point
- a line from the northern bank of Pulgul Creek (also known as Arangarandin Creek) to the southern tip of Big Woody Island, and then to McKenzie's Jetty, Fraser Island.

### 525 What fish may be taken

Any fish, other than barramundi or regulated coral reef fin fish, may be taken under the licence.

Note—

See, however, section 208 (Authorisations subject to regulation, management plans and authorities).

### 525A Permitted ways of taking fish

- (1) Fish may only be taken by using a tunnel net.
- (2) A commercial fisher and at least 1 other fisher must be within 100m of the net while it is in use.

#### 525B Use of tunnel nets

- (1) A tunnel net must not be longer than 1700m, excluding its tunnel length.
- (2) A tunnel net must have—
  - (a) a tunnel length of no more than 200m; and
  - (b) a tunnel entrance width of between 1.5m and 4m; and
  - (c) a mesh size of—
    - (i) for the tunnel—no more than 50mm; and
    - (ii) for the part of the net within 400m adjacent to each side of the tunnel—at least 25mm; and
    - (iii) for the rest of the net—at least 44mm.

- (3) The tunnel of a tunnel net must—
  - (a) extend out to sea beyond low water for at least 30m in water at least 30cm deep; and
  - (b) be in place before the rest of the net is deployed.

### 525C Use of primary boats

A primary boat must not be longer than 14m.

#### 525D Use of tender boats

A tender boat must not be used more than 1700m from its primary boat.

### 525E Permitted distance for an assistant fisher to be under direction

The permitted distance for an assistant fisher to be under direction of a commercial fisher is 1700m.

### 525F Marking nets

A tunnel net set at night must be marked by a white light—

- (a) at both ends of the net and at the end of the tunnel farthest from the shore; and
- (b) visible at least 400m in all directions from the light.

### Part 5 Net fishery (no. 11) ('N11')

### 526 What is the net fishery (no. 11)

The net fishery (no. 11) is activities by way of fishing—

(a) in the fishery area mentioned in section 528; and

(b) under the authorisations and conditions stated in this part.

#### 527 Fishery symbol

The fishery symbol for the fishery is 'N11'.

Note—

The Gulf Plan also provides for the fishery symbol.

#### 528 Fishery area

The fishery area consists of tidal waters east of longitude 142°31'49" east, excluding waterways that flow to the sea west of longitude 142°31'49" east.

#### 529 What fish may be taken

Any fish, other than barramundi or regulated coral reef fin fish, may be taken under the licence.

Note—

See, however, section 208 (Authorisations subject to regulation, management plans and authorities).

#### 530 Permitted ways of taking fish

- (1) Fish may only be taken by using cast or mesh nets.
- (2) A person using a net must be within 100m of it.
- (3) Only 1 end of a net may be fixed while it is in use.
- (4) Despite subsection (3), both ends of a net may be fixed for no more than 2 hours if each end is in nearshore waters.

#### 531 Use of primary boats

A primary boat must not be longer than 20m.

#### 532 Use of cast nets

A cast net may be used in the fishery area only if the net—

- (a) is no longer than 3.7m; and
- (b) has a mesh size of no more than 28mm.

### 533 Use of mesh nets in particular offshore and nearshore waters

- (1) A mesh net may be used in the following offshore and nearshore waters only if the net is no longer than 400m and has a mesh size of at least 12mm but no more than 45mm—
  - (a) waters east of longitude 142°31'49" east and north of the northern bank of Baffle Creek;
  - (b) Moreton Bay (whole) waters;
  - (c) the waters of Hervey Bay, Great Sandy Strait, Wide Bay Harbour, Pelican Bay, Tin Can Bay and Tin Can Inlet between the following lines—
    - a line from the southern bank of Theodolite Creek to Arch Cliff, Fraser Island
    - a line from the eastern tip of Inskip Point to Hook Point, Fraser Island.
- (2) A back net may be used with a mesh net in nearshore waters south of the northern bank of Baffle Creek.

#### 533A Use of mesh nets in other offshore and nearshore waters

- (1) This section applies for using a mesh net in offshore and nearshore waters south of the northern bank of Baffle Creek, other than the waters mentioned in sections 533(1)(b) or (c).
- (2) The net may be used in the waters only if the net is—
  - (a) no longer than 600m; and
  - (b) has a mesh size of at least 12mm but no more than 45mm.

- (3) A mesh net may be used in an original ocean beach fishery area from 1 April to 31 August only if the net is—
  - (a) no longer than 200m; and
  - (b) has a mesh size of at least 12mm but no more than 25mm.
- (4) A back net may be used with a mesh net in nearshore waters.

#### 533B Use of mesh nets in rivers and creeks

A mesh net may be used in a river or creek only if the net is—

- (a) no longer than 200m; and
- (b) has a mesh size of at least 25mm but no more than 45mm.

#### 534 Use of tender boats

A tender boat must not be used more than 800m from its primary boat.

### 535 Permitted distance for an assistant fisher to be under direction

The permitted distance for an assistant fisher to be under direction of a commercial fisher is 800m.

#### 535A Marking nets

- (1) A mesh net must be marked by—
  - (a) light coloured floats no more than 20m apart along its length; and
  - (b) a white float—
    - (i) at least 15cm in all its dimensions, at one end of the net or if the net is used in nearshore waters, the end of the float farthest from the shore; and

- (ii) with the commercial fisher's name written on it.
- (2) Also, a mesh net used at night must be marked by—
  - (a) if the combined length of the net and equipment used to set it is no more than 50m—
    - (i) a white light, visible at least 400m in all directions from the light, at one end of the net or if the net is used in nearshore waters, the end of the net farthest from the shore; and
    - (ii) a reflectorised float, at least 15cm in all its dimensions, at one end of the net or if the net is used in nearshore waters, the end of the net farthest from the shore; or
  - (b) if the combined length of the net and equipment used to set it is more than 50m, a white light, visible at least 400m in any direction from the light, at both ends of the net.

# Chapter 10 Licences for spanish mackerel

# Part 1 Spanish mackerel commercial fishery ('SM')

#### Division 1 Preliminary

#### 546 Definitions for pt 1

In this part—

line fishery area, in relation to a line fishery symbol, means—

- (a) for the fishery symbol 'L1'—the area mentioned in section 395; and
- (b) for the fishery symbol 'L2' or 'L3'—the area mentioned in section 403; and
- (c) for the fishery symbol 'L6' or 'L7'—the area mentioned in section 419; and
- (d) for the fishery symbol 'L8'—the area mentioned in, section 427.

*line fishery symbol* means the fishery symbol 'L1', 'L2', 'L3', 'L6', 'L7' or 'L8'.

#### 547 What is the spanish mackerel commercial fishery

The *spanish mackerel commercial fishery* is activities by way of fishing—

- (a) relating to spanish mackerel in the fishery areas mentioned in section 549; and
- (b) under the authorisations and conditions stated in division 3.

#### Division 2 Fishery symbol and area

#### 548 Fishery symbol

The fishery symbol for the fishery is 'SM'.

#### 549 Fishery area

The fishery area consists of—

(a) if the fishery symbol is written on a licence on which the fishery symbol 'L1' is also written—the area mentioned in section 395; and

- (b) if the fishery symbol is written on a licence on which the fishery symbol 'L2' or 'L3' is also written—the area mentioned in section 403; and
- (c) if the fishery symbol is written on a licence on which the fishery symbol 'L6' or 'L7' is also written—the area mentioned in section 419; and
- (d) if the fishery symbol is written on a licence on which the fishery symbol 'L8' is also written—the area mentioned in section 427.

#### Division 3 Authorisations and conditions

#### **Subdivision 1** General provisions

#### 550 What fish may be taken

Only spanish mackerel may be taken under an SM fishery licence.

#### 551 Permitted ways of taking spanish mackerel

Spanish mackerel may be taken only in the way that fish may be taken under the line fishery symbol for the line fishery area in which the spanish mackerel is being taken.

#### 552 Use of primary boat

The conditions for using a primary boat under the licence are the conditions for using a primary boat under the line fishery symbol for the line fishery area in which the boat is being used.

#### 553 Use of tender boats

The conditions for using a tender boat under the licence are the conditions for using a tender boat under the line fishery symbol for the line fishery area in which the boat is being used.

### 554 Permitted distance for an assistant fisher to be under direction

- (1) This section applies if a commercial fisher and an assistant fisher are on separate commercial fishing boats.
- (2) The permitted distance for the assistant fisher to be under direction of the commercial fisher is the permitted distance under a licence on which is written the line fishery symbol for the line fishery area in which the assistant fisher is taking spanish mackerel.

#### Subdivision 2 SM (Flat Rock) fishery licence

#### 555 Restriction on transfer of SM (Flat Rock) fishery licences

- (1) This section applies to an SM fishery licence that is an SM (Flat Rock) fishery licence.
- (2) The licence can not be transferred unless—
  - (a) its holder makes an application (an *amendment application*) to the chief executive to change the licence by removing the surface trolling authorisation of the holder or a person acting under the licence; and
  - (b) the amendment application accompanies the holder's application to register the transfer of the licence; and
  - (c) the chief executive changes the licence to remove the surface trolling authorisation before registering the transfer.
- (3) In this section—

surface trolling authorisation means an authorisation to take fish by surface trolling in the Flat Rock (grey nurse shark protection area—western zone).

#### Part 2 Provisions about SM units

#### Division 1 General provisions

#### 556 Nature of an SM unit

Each SM unit is—

- (a) an authority, the entitlement for which is provided for under divisions 2 and 3; and
- (b) a quota for the spanish mackerel commercial fishery under part 1.

#### 556A Restriction on issue of SM units

The chief executive must not issue SM units.

#### Division 2 Entitlement

#### 557 Entitlement under SM unit

- (1) The holder of an SM unit, or a person acting under an SM unit, may take, in an SM year, only the following quantity of spanish mackerel for the SM unit—
  - (a) 1kg (whole weight);
  - (b) if section 557A applies—the weight in kilograms that is the adjusted weight equivalent worked out under that section for the SM year.

- (2) The authorisation for an SM year under subsection (1) is the holder's *entitlement* under the SM unit for the SM year.
- (3) However, the entitlement applies only while the holder holds an SM fishery licence that is in force.
- (4) The entitlement is also subject to any relevant prohibitions or restrictions under this regulation, a management plan, the SM unit or the licence.

Examples of relevant restrictions—

- restrictions under fisheries declarations under chapter 2, 3 or 4
- conditions applying generally to licences with fishery symbols under chapter 6, part 6

#### 557A Adjusted weight equivalent for SM units

- (1) This section applies if, on 1 occasion, the total amount of spanish mackerel taken under all SM units (the *total catch*) in an SM year is more than 554022kg.
- (2) If this section applies, the chief executive must work out the adjusted weight equivalent for an SM unit under this section for—
  - (a) the next SM year; and
  - (b) each subsequent SM year.
- (3) The adjusted weight equivalent for an SM unit for an SM year is—
  - (a) if the total catch in the preceding SM year was no more than 554022kg—the entitlement under the unit for the preceding SM year; or
  - (b) if the total catch in the preceding SM year was more than 554022kg and less than 565102.44kg—the entitlement under the unit for the preceding SM year reduced by 0.01kg; or
  - (c) if the total catch in the preceding SM year was 565102.44kg or more—the entitlement under the unit for the preceding SM year reduced by 0.02kg.

#### Example—

In the preceding SM year the total catch was 565200kg and the entitlement for an SM unit was the adjusted weight equivalent of 0.99kg. The entitlement for an SM unit for the current SM year is the adjusted weight equivalent of 0.97kg.

(4) Despite subsection (3), the adjusted weight equivalent for an SM unit for an SM year can not be less than 0.9576kg.

#### Example—

In the preceding SM year the total catch was 565200kg and the entitlement for an SM unit was the adjusted weight equivalent of 0.96kg. The entitlement for an SM unit for the current SM year is the minimum adjusted weight equivalent of 0.9576kg.

- (5) As soon as practicable after the adjusted weight equivalent is worked out for an SM year, the chief executive must give each holder of the SM units a written notice stating the following—
  - (a) the adjusted weight equivalent of the line units for the line year;
  - (b) the line year for which the adjusted weight equivalent applies.

#### Division 3 Use of SM unit entitlement

#### 558 When SM unit entitlement is *used* for an SM year

- (1) The entitlement of an SM unit held by a person is *used* for an SM year—
  - (a) when the holder, or a person acting under the SM unit, has taken, in the SM year under any SM fishery licence held by the SM unit holder, an amount of (whole weight) spanish mackerel for the SM unit equalling the holder's entitlement under the SM unit; or
  - (b) if section 559 applies.
- (2) The *unused entitlement* of a holder's SM unit for an SM year is the amount of (whole weight) spanish mackerel for the SM

unit that has not been taken, for the SM year, under any SM fishery licence held by the SM unit holder.

#### No carrying forward of unused entitlement

- (1) This section applies if, in an SM year, an SM unit holder takes an amount of spanish mackerel for the SM units that is less than the total entitlements under the holder's SM units.
- (2) The holder is taken, at the end of the SM year, to have used all the entitlements under the SM units held by the holder for the SM year.

#### Division 4 SM unit certificates

#### 560 Content of SM unit certificates

An SM unit certificate must state each of the following—

- (a) the certificate number;
- (b) the name of the person who holds the SM units mentioned in the certificate;
- (c) the number of SM units held by the person;
- (d) if the chief executive has imposed conditions on the SM units—the conditions:
- (e) if the chief executive has suspended any of the SM units—
  - (i) the number of SM units suspended; and
  - (ii) the period of the suspension.

#### 561 Evidentiary provision for SM unit certificate

An SM unit certificate is evidence of—

- (a) the number of SM units held when the certificate was—
  - (i) issued; or

- (ii) changed or replaced under section 585; and
- (b) the conditions, if any, imposed on the SM units.

### Division 5 Evidentiary aids for use of entitlement

#### 562 Unloaded fish notice is evidence of use of entitlement

- (1) This section applies if the holder of SM units, or a person acting for the holder, gives the chief executive an unloaded fish notice for spanish mackerel for the SM units.
- (2) The notice is evidence that the holder has taken, under the SM units, the whole weight equivalent of the amount of spanish mackerel stated in the notice.
- (3) For subsection (2), the whole weight equivalent of the amount of spanish mackerel stated in the notice is—
  - (a) for an amount stated for whole spanish mackerel—the amount stated; or
  - (b) for an amount stated for spanish mackerel that is not whole—the amount worked out in the way stated in schedule 11, part 1, section 11(2).

#### 563 Particular notice is evidence of unused entitlement

- (1) This section applies if the holder of SM units has obtained a written notice from the chief executive stating the amount of the unused entitlement under the SM units for a stated SM year on a stated date.
- (2) The notice is evidence of the amount of the unused entitlement under the SM units for the stated SM year on the stated date.

#### Part 3 Conditions for SM units

#### Division 1 Purpose

#### 564 Purpose of pt 3

This part prescribes conditions for—

- (a) SM units; and
- (b) if a commercial fisher is acting under SM units held by another person—the fisher's commercial fisher licence.

#### Division 2 Interpretation

#### 565 Definitions for pt 3

In this part—

authorised boat, for an SM unit holder, means—

- (a) the primary boat under any of the SM fishery licences held by the SM unit holder; or
- (b) any of the primary boat's tender boats.

landing period see section 569(e)(i).

#### landing place—

- (a) for a prior notice—see section 569(c); or
- (b) for a transhipment notice—see section 576(3)(d)(i); or
- (c) for an unnotifiable landing notice—see section 578(3)(c)(i).

*prescribed numerical code*, for a place, means the sequence of numbers that—

(a) may be used to identify the latitude and longitude coordinates for the place; and

(b) is nominated by the chief executive and published on the department's website.

#### prescribed person means each of the following—

- (a) the holder of SM units;
- (b) a commercial fisher or an assistant fisher acting under SM units held by another person.

**prescribed reason**, for not giving a prior notice or transhipment notice, see section 577(2)(a).

#### *prior notice* means—

- (a) a notice given under section 568(3); or
- (b) if a replacement prior notice is given under section 570(2), the replacement prior notice.

#### prior notice area means—

- (a) a defined port area; or
- (b) another area that is within 0.5n miles of a part of the State where landing of a boat is practicable.

*prior notice deadline*, for a prior notice, means the earlier of the following times—

- (a) the time the first of the authorised boats, for the SM unit holder by or for whom the notice is given, enters the prior notice area;
- (b) if the landing place mentioned in the notice is at, or north of, latitude 15°50.30' south and the landing period mentioned in the notice ends between 3p.m. and 10p.m. on a day—6 hours before the first of the authorised boats, for the SM unit holder by or for whom the notice is given, that will be landed at the place, will land at the place;
- (c) if the landing place mentioned in the notice is at or north of latitude 15°50.30' south and the landing period mentioned in the notice ends during the period starting

- at 10p.m. on a day (the *first day*) and ending at 3p.m. on the following day—4p.m. on the first day;
- (d) if the landing place mentioned in the notice is south of latitude 15°50.30' south—3 hours before the first of the authorised boats, for the SM unit holder by or for whom the notice is given, that will be landed at the place will land at the place.

prior notice particulars see section 569.

transhipment notice see section 576(2).

transport vessel see section 576(1)(b).

unloaded fish notice see section 581(2).

unloading area, for a landing place, means—

- (a) if the landing place is within a defined port area—the defined port area; or
- (b) if the landing place is not within a defined port area—an area within 0.5n miles of the landing place.

unloading particular see section 569(d).

unnotifiable landing notice see section 578(2).

#### 566 Notices to chief executive

- (1) This section applies to a notice given to the chief executive under section 568, 570, 571, 573, 576, 577(2)(b) or 581.
- (2) The notice must be given to the chief executive by using the AIVR system.

Note—

See chapter 14 (Reporting), part 6 (Automated interactive voice response system).

# Division 3 Requirements for taking or possessing spanish mackerel

### 567 Spanish mackerel to be taken or possessed only with unused SM unit entitlements

A prescribed person may take spanish mackerel from, or possess spanish mackerel on, an authorised boat for an SM unit holder in an SM year only if the holder holds SM units with unused entitlements for the SM year.

# Division 4 Requirements for giving prior notice of spanish mackerel

#### 568 Requirement to give prior notice

- (1) This section applies if—
  - (a) spanish mackerel are on an authorised boat for an SM unit holder; and
  - (b) an authorised boat for the holder enters a prior notice area; and
  - (c) if the prior notice area is not a defined port area—it is proposed to land 1 or more authorised boats for the holder within the area.
- (2) This section does not apply if—
  - (a) the authorised boats that are proposed to be landed are proposed to be landed at a place—
    - (i) north of latitude 15°16.57' south; or
    - (ii) on an island other than Bribie Island, Fraser Island,Magnetic Island, Moreton Island, NorthStradbroke Island or South Stradbroke Island; and
  - (b) it is not proposed to unload spanish mackerel at the place.

(3) The holder, or a person authorised by the holder, must give a prior notice to the chief executive before the prior notice deadline for the notice has ended.

#### 569 Particulars to be stated in prior notice

A prior notice must state each of the following (the *prior notice particulars*)—

- (a) the current fisher PIN for the SM units to which the notice relates;
- (b) the numerical part of the licence number of the SM fishery licence to which the spanish mackerel the subject of the notice relate;
- (c) the prescribed numerical code or the latitude and longitude coordinates for the place (the *landing place*) at which any or all of the authorised boats, for the SM unit holder by or for whom the notice is given, will be landed;
- (d) whether or not it is proposed to unload spanish mackerel from, or using, 1 or more of the authorised boats before the boats leave the unloading area for the landing place (the *unloading particular*);
- (e) the following information, if the person giving the prior notice is prompted by the AIVR system to enter it—
  - (i) the estimated number of hours (the *landing period*), rounded to the nearest whole hour, between when the notice is given and when the authorised boats will land at the landing place;
  - (ii) the total number of each of the following on all the authorised boats when the notice is given—
    - (A) spanish mackerel that are whole, gilled and gutted, or trunked;
    - (B) containers containing filleted spanish mackerel.

### 570 Requirement to give replacement prior notice if unloading particular changes

- (1) This section applies if—
  - (a) a prior notice has been given by or for an SM unit holder under section 568 and 569; and
  - (b) the notice stated that spanish mackerel were not to be unloaded from, or using, 1 or more authorised boats for the holder before the boats leave the unloading area for the landing place mentioned in the notice; and
  - (c) the holder, or another person acting for the holder, proposes to unload spanish mackerel before the boats leave the unloading area.
- (2) The holder, or a person authorised by the holder, must give another prior notice (a *replacement prior notice*) to the chief executive before the prior notice deadline for the other notice has ended.
- (3) The replacement prior notice must state—
  - (a) the prior notice particulars; and
  - (b) that spanish mackerel will be unloaded before the boats leave the unloading area.
- (4) A replacement prior notice given under subsection (2) replaces the prior notice given under section 568.

#### 571 Amendment or withdrawal of prior notice

- (1) This section applies if a prior notice has been given by or for an SM unit holder.
- (2) If a prior notice particular, other than an unloading particular, for the notice changes, the holder, or a person authorised by the holder, may give the chief executive a notice (an *amending notice*) stating the changes.
- (3) An amending notice must be given before the amending notice deadline for the notice has ended.

- (4) Also, the holder, or a person authorised by the holder, may, by notice to the chief executive, withdraw the prior notice at any time before spanish mackerel are taken from any authorised boat for the holder.
- (5) A prior notice may be amended or withdrawn only under this section.
- (6) In this section—

#### amending notice deadline, for an amending notice, means—

- (a) if the amending notice changes the landing period or landing place mentioned in the prior notice—the earlier of the following times—
  - (i) when the first of the authorised boats for the SM unit holder enters the area within 0.5n miles of the landing place mentioned in the prior notice;
  - (ii) if the landing place mentioned in the prior notice is at or north of latitude 15°50.30' south—3 hours before the landing period mentioned in the prior notice ends;

Editor's note—

Latitude 15°50.30' south runs approximately through Rattlesnake Point.

- (iii) if the landing place mentioned in the prior notice is south of latitude 15°50.30' south—1 hour before the landing period mentioned in the prior notice ends; or
- (b) if the amending notice relates to adding 5 fish or less to the number of fish on all of the authorised boats—when the first of the authorised boats for the SM unit holder enters the area within 0.5n miles of the landing place mentioned in the prior notice; or
- (c) for another amending notice—the earlier of the following times—

- (i) when the first of the authorised boats for the SM unit holder enters the area within 0.5n miles of the landing place mentioned in the prior notice;
- (ii) 1 hour before the landing period mentioned in the prior notice ends.

# Division 5 Requirements after prior notice of spanish mackerel

#### 572 General requirements after prior notice given

- (1) This section applies to the person in control of an authorised boat for the SM unit holder (a *relevant authorised boat*) that is proposed to be landed at the landing place mentioned in a prior notice.
- (2) The person in control of the relevant authorised boat must ensure that—
  - (a) the boat lands at the landing place mentioned in the prior notice no more than 1 hour before or after the landing period mentioned in the notice ends; and
  - (b) when the boat lands, the total number of each of the following on all the authorised boats for the holder is the same as the number stated in the prior notice or, having regard to the circumstances, is close to that number—
    - (i) spanish mackerel that are whole, gilled and gutted, or trunked:
    - (ii) containers containing filleted spanish mackerel.
- (3) Also, if the relevant authorised boat lands at the landing place mentioned in the prior notice before the landing period mentioned in the notice ends, the person in control of the boat must ensure the boat stays at the landing place until after the landing period has ended.
- (4) Subsection (2)(a) does not apply if the relevant authorised boat does not land at the place, or does not land within the

- period, mentioned in that subsection because of a reason beyond the control of the person in control of the boat.
- (5) In deciding whether a number is close under subsection (2)(b), regard must be had to the degree of difficulty in counting the number of spanish mackerel or containers stated in the prior notice.
- (6) Subsection (3) does not require the person in control of the relevant authorised boat to be on the boat after the boat has landed.

#### 573 Requirement to give retained fish notice

- (1) The SM unit holder, or a person authorised by the holder, must not allow an authorised boat for the holder to leave the unloading area for the landing place mentioned in a prior notice with spanish mackerel on the boat unless the holder or person has given the chief executive a notice (a *retained fish notice*) under this section.
- (2) The SM unit holder or authorised person must give the retained fish notice within 1 of the following periods before the authorised boat leaves or is proposed to leave the unloading area for the landing place—
  - (a) if the landing place is at or north of latitude 15°50.30' south—6 hours;
  - (b) if the landing place is south of latitude 15°50.30' south—3 hours.
- (3) The retained fish notice must state each of the following—
  - (a) the current fisher PIN for the SM units to which the notice relates;
  - (b) the numerical part of the licence number of the SM fishery licence to which the spanish mackerel the subject of the notice relate;
  - (c) if the person giving the retained fish notice is prompted by the AIVR system to enter the transaction number for

- the prior notice in relation to which the retained fish notice is given—the transaction number;
- (d) the total number of each of the following that will be on all the authorised boats, for the SM unit holder immediately after the boats leave the unloading area for the landing place mentioned in the prior notice—
  - (i) spanish mackerel that are whole, gilled and gutted, or trunked:
  - (ii) containers containing filleted spanish mackerel.

#### 574 Requirement to obtain approval to leave unloading area

- (1) This section applies if—
  - (a) the total amount of spanish mackerel on all the authorised boats for the SM unit holder is 50kg or more; or
  - (b) any of the spanish mackerel on an authorised boat for the unit holder are not frozen.
- (2) The SM unit holder or a person authorised by the holder must not allow an authorised boat for the holder to leave the unloading area for the landing place without a written approval from an inspector.

### 575 Additional requirements if prior notice stated spanish mackerel will be unloaded

- (1) This section applies if a prior notice given by, or for, an SM unit holder, stated that spanish mackerel were to be unloaded from, or using, 1 or more authorised boats for the holder, before the boats leave the unloading area for the landing place mentioned in the notice.
- (2) A prescribed person must not take spanish mackerel from an authorised boat for the holder after the prescribed time unless—

- (a) all the spanish mackerel on all the authorised boats for the holder have been unloaded; and
- (b) an unloaded fish notice has been given, as required under section 581 for the spanish mackerel that have been unloaded.
- (3) However, subsection (2)(a) does not apply if the prescribed person has complied with section 573.
- (4) If asked by an inspector after an authorised boat for the holder lands at the landing place, a prescribed person must tell the inspector—
  - (a) the place (the *unloading place*) where the spanish mackerel on the authorised boats for the holder are to be unloaded; and
  - (b) the estimated time (the *unloading time*) at which the spanish mackerel are to be unloaded.
- (5) If a prescribed person has informed an inspector of the unloading place and unloading time under subsection (4), the prescribed person must not unload, or allow to be unloaded, the spanish mackerel on the authorised boats other than at the unloading place and at the unloading time.
- (6) In this section—

*prescribed time*, in relation to a prior notice, means when the first of the authorised boats for the SM unit holder enters the area within 0.5n miles of the landing place mentioned in the notice.

#### 576 Requirement to give transhipment notice

- (1) This section applies if spanish mackerel are—
  - (a) taken from an authorised boat for an SM unit holder; and
  - (b) transferred, before they are unloaded, to either of the following vessels (each a *transport vessel*)—
    - (i) a boat identified in a carrier boat licence;

- (ii) a commercial ship registered under the *Transport Operations (Marine Safety) Act 1994*; and
- (c) proposed to be unloaded from, or using, the transport vessel to which they have been transferred.
- (2) The SM unit holder, or a person authorised by the holder, must give a notice (a *transhipment notice*) to the chief executive as soon as practicable after the spanish mackerel are transferred to the transport vessel.
- (3) The transhipment notice must state each of the following—
  - (a) the current fisher PIN for the SM units to which the notice relates;
  - (b) the numerical part of the licence number for the SM fishery licence to which the spanish mackerel the subject of the notice relate;
  - (c) the identification code for the transport vessel to which the notice relates;
  - (d) the prescribed numerical code or the latitude and longitude coordinates for—
    - (i) the place at which the transport vessel will be landed (the *landing place*); and
    - (ii) the place at which the spanish mackerel will be unloaded from the transport vessel;
  - (e) the date on which the spanish mackerel will be unloaded from the transport vessel;
  - (f) the total number of each of the following that were transferred from the authorised boats to the vessel—
    - (i) spanish mackerel that are whole, gilled and gutted, or trunked;
    - (ii) containers containing filleted spanish mackerel.
- (4) In this section—

commercial ship see the Transport Operations (Marine Safety) Act 1994, schedule.

*identification code*, for a vessel, means the sequence of numbers used to identify the vessel that is—

- (a) nominated by the chief executive; and
- (b) published on the department's website.

# Division 6 Requirements for unloading spanish mackerel

#### 577 General requirement for unloading spanish mackerel

- (1) A prescribed person must not unload, or allow to be unloaded, spanish mackerel taken from an authorised boat for an SM unit holder unless—
  - (a) a prior notice given by or for the holder stated the spanish mackerel were to be unloaded from, or using, 1 or more authorised boats for the holder before the boats leave the unloading area for the landing place mentioned in the notice; or
  - (b) a transhipment notice has been given by or for the holder for the spanish mackerel.
- (2) However, subsection (1) does not apply if—
  - (a) the prior notice or transhipment notice was not given by or for the SM unit holder for either of the following reasons (each a *prescribed reason*)—
    - (i) all the relevant equipment on the authorised boats for the SM unit holder—
      - (A) was destroyed or made unusable during the notifying period by an unforeseeable and uncontrollable event; and
      - (B) was not, and could not reasonably have been, replaced or made usable during the notifying period;

(ii) the authorised boats for the SM unit holder landed because of an unforeseeable and uncontrollable event and the notice could not be given because of the event; and

Examples of an unforeseeable and uncontrollable event—extreme weather conditions, fire or medical emergency

- (b) the holder or a person authorised by the holder has given the chief executive an unnotifiable landing notice; and
- (c) the prescribed person did not, before the authorised unloading time—
  - (i) move, or allow to be moved, the authorised boats or transport vessel to a place more than 200m from, or not visible to a person at, the landing place mentioned in the unnotifiable landing notice; or
  - (ii) move, or allow to be moved, the spanish mackerel from the boats or vessel.
- (3) In this section—

authorised unloading time, for unloading spanish mackerel for which a prior notice or transhipment notice has not been given, means—

- (a) if the person unloading the spanish mackerel has been given permission, by an inspector, to unload the spanish mackerel on or after a stated time—the stated time; or
- (b) otherwise—
  - (i) if the authorised boat or transport vessel containing the spanish mackerel is landed at or north of latitude 15°50.30' south and an unnotifiable landing notice for the landing was given before 9a.m. on the day the boat or vessel landed—3p.m. on the day the boat or vessel landed; or
  - (ii) if the authorised boat or transport vessel containing the spanish mackerel is landed at or north of latitude 15°50.30' south and an unnotifiable

- landing notice for the landing was given between 9a.m. and 4p.m. on the day the boat or vessel landed—6 hours after the boat or vessel landed; or
- (iii) if the authorised boat or transport vessel containing the spanish mackerel is landed at or north of latitude 15°50.30' south and an unnotifiable landing notice for the landing was given after 4p.m. on the day the boat or vessel landed—3p.m. on the day after the boat or vessel landed; or
- (iv) if the authorised boat or transport vessel containing the spanish mackerel is landed south of latitude 15°50.30' south—3 hours after the boat or vessel landed.

*notifying period*, in relation to a prior notice or transhipment notice, means the period—

- (a) starting when the first of the authorised boats for the SM unit holder who is required to give the prior notice or transhipment notice, leaves for a fishing trip; and
- (b) ending—
  - (i) for a prior notice—when the prior notice deadline for the notice has ended; or
  - (ii) for a transhipment notice—immediately before the transport vessel, containing the spanish mackerel transferred from the authorised boats for the holder, lands.

relevant equipment means equipment that can be used to—

- (a) use the AIVR system; or
- (b) contact a person who is on land or on a boat.

#### 578 Requirement to give unnotifiable landing notice

(1) This section applies if an SM unit holder or a person authorised by the holder—

- (a) proposes to unload, or allow to be unloaded, spanish mackerel taken from an authorised boat for the SM unit holder; and
- (b) has not given a prior notice or transhipment notice for a prescribed reason.
- (2) The SM unit holder or authorised person must give a notice (an *unnotifiable landing notice*) to the chief executive at the following time—
  - (a) if the spanish mackerel is on any of the authorised boats of the holder—immediately after the first of the boats lands:
  - (b) if the spanish mackerel has been transferred from any of the authorised boats of the holder to a transport vessel—immediately after the transport vessel lands.
- (3) The unnotifiable landing notice must state each of the following—
  - (a) the current fisher PIN for the SM units to which the notice relates;
  - (b) the numerical part of the licence number for the SM fishery licence to which the spanish mackerel the subject of the notice relate;
  - (c) the prescribed numerical code or the latitude and longitude coordinates for—
    - (i) the place at which the authorised boats or transport vessel to which the notice relates have been landed (the *landing place*); and
    - (ii) the place at which the spanish mackerel on the boats or vessel will be unloaded;
  - (d) the total number of each of the following that are on the boats or vessel when the notice is given—
    - (i) spanish mackerel that are whole, gilled and gutted, or trunked:
    - (ii) containers containing filleted spanish mackerel.

### 579 Additional requirements for unloading spanish mackerel if prior notice given

- (1) This section applies if a prior notice given by or for an SM unit holder stated that spanish mackerel were to be unloaded from, or using, 1 or more authorised boats for the holder before the boats leave the unloading area for the landing place mentioned in the notice.
- (2) A prescribed person must not unload, or allow to be unloaded, the spanish mackerel unless section 572 has been complied with.
- (3) Also, a prescribed person may unload the spanish mackerel, or allow the spanish mackerel to be unloaded, only if—
  - (a) the spanish mackerel is unloaded after the landing period mentioned in the prior notice has ended; and
  - (b) for spanish mackerel being unloaded from, or using, a tender boat—the tender boat is attached to, or is within, 200m of its primary boat; and
  - (c) the spanish mackerel is unloaded at 1 of the following places that is open for entry, under the Act, by an inspector—
    - (i) the landing place mentioned in the notice;
    - (ii) if the landing place is within a defined port area—another place within the defined port area;
    - (iii) if the landing place is not within a defined port area—another place within 0.5n miles of the landing place.
- (4) However, subsection (3)(a) does not apply if—
  - (a) an inspector supervises the person unloading the spanish mackerel; or
  - (b) both of the following apply—
    - the spanish mackerel are unloaded by moving the boat carrying the spanish mackerel to a place on land;

- (ii) until the landing period has ended—
  - (A) the spanish mackerel are kept on the boat; and
  - (B) the boat is kept at a place that is within 200m of, and visible to a person at, the landing place.

#### 580 Requirements for weighing unloaded spanish mackerel

- (1) This section applies if spanish mackerel taken by or for an SM unit holder have been unloaded from, or using, an authorised boat for the holder or a transport vessel.
- (2) The holder must weigh the spanish mackerel, or allow the spanish mackerel to be weighed—
  - (a) as soon as practicable after the spanish mackerel have been unloaded; and
  - (b) at a place that is open for entry, under the Act, by an inspector.
- (3) The weight of the spanish mackerel must be worked out using a scale that is verified or certified under the *Trade Measurement Act 1990*.

#### 581 Requirement to give unloaded fish notice

- (1) This section applies if spanish mackerel are—
  - (a) taken from an authorised boat for an SM unit holder; and
  - (b) unloaded from, or using, the authorised boat or a transport vessel.
- (2) The SM unit holder, or a person authorised by the holder, must give a notice (an *unloaded fish notice*) to the chief executive—
  - (a) as soon as practicable after the first time the spanish mackerel on the boat or vessel are unloaded from, or

- using, the boat or vessel; and
- (b) if the spanish mackerel are first unloaded by moving the boat or vessel carrying the spanish mackerel to a place on land—as soon as practicable after the spanish mackerel are first moved from the boat or vessel.
- (3) Also, the SM unit holder, or a commercial fisher acting for the holder, must retain possession of the spanish mackerel until the unloaded fish notice is given.
- (4) The unloaded fish notice must state each of the following—
  - (a) the current fisher PIN for the SM units to which the notice relates;
  - (b) the numerical part of the licence number for the SM fishery licence to which the spanish mackerel the subject of the notice relate;
  - (c) if the person giving the unloaded fish notice is prompted by the AIVR system to enter the transaction number for a prior notice, transhipment notice or unnotifiable landing notice given in relation to the spanish mackerel mentioned in the unloaded fish notice—the transaction number;
  - (d) the weight of each of the following that were unloaded by or for the holder—
    - (i) whole spanish mackerel;
    - (ii) gilled and gutted spanish mackerel;
    - (iii) trunked spanish mackerel;
    - (iv) filleted spanish mackerel.

#### Part 4 Transfer of SM units

## Division 1 When SM units may or may not be transferred

#### 582 Purpose of div 1

This division states, for section 65(1) of the Act, the circumstances in which SM units may or may not be transferred.

#### 583 Only whole SM units may be transferred

A part of an SM unit can not be transferred.

#### 584 Eligibility of transferee

An SM unit may be transferred only by the holder of the SM unit to a person, other than the transferor, who holds an SM fishery licence.

## Division 2 Other provisions about SM unit transfers

#### 585 SM unit certificate changes required

- (1) This section applies if, under section 65B of the Act, the chief registers an application to transfer SM units.
- (2) The chief executive must give effect to the transfer by changing, cancelling or replacing the transferor's and transferee's current SM unit certificates.

#### 586 Entitlement of transferee

- (1) The entitlement of the transferee under SM units transferred in an SM year is as follows—
  - (a) for that part of the SM year after registration of the transfer—the entitlement of the transferor under the units immediately before the registration;
  - (b) for a later SM year—the entitlement the transferor would have had under the units at the beginning of the SM year, as if the units had not been transferred.
- (2) For subsection (1)(a), if part of the entitlement of the transferor under a particular transferred SM unit has been used, the whole entitlement of the transferee under that unit is taken to have been used.

#### 587 Issue of fisher PIN for particular transferees

- (1) This section applies if—
  - (a) the chief executive registers the transfer of line units or SM units; and
  - (b) the transferee did not hold any of the units immediately before the transfer
- (2) The chief executive must, immediately after the transfer is registered, issue the transferee a 4-digit identity number (the *fisher PIN*) for the units.

Note—

See also schedule 11, part 2, definition fisher pin.

### Part 5 Change of PINs

#### 588 Change of unit PIN

- (1) The holder of SM units may, by written notice, ask the chief executive to change the unit PIN for the units.
- (2) On receiving the notice, the chief executive must—
  - (a) change the unit PIN for the units to another 4-digit identity number (the *new unit PIN*) decided by the chief executive; and
  - (b) give the holder a written notice stating the new unit PIN.
- (3) The change of unit PIN takes effect when the notice mentioned in subsection (2) is given to the holder.

#### 589 Change of fisher PIN

- (1) The holder of SM units may change the fisher PIN for the units by using the AIVR system.
- (2) The change of the fisher PIN for the units takes effect when the holder is given a transaction number by the AIVR system for the change.

# Part 6 Prescribed criteria for suspending and cancelling SM units

#### 590 Criteria for suspending SM units

- (1) This section prescribes criteria under section 68B(4)(b)(i) of the Act for a court suspending SM units under section 68B(2) of the Act.
- (2) The prescribed criteria apply if, in an SM year—

- (a) the SM unit holder takes an amount of spanish mackerel for the SM units that exceeds the holder's total entitlements under the SM units; or
- (b) any SM fishery licence held by the SM unit holder is suspended.
- (3) The prescribed criteria are—
  - (a) for subsection (2)(a)—suspension for the following SM year of the number of SM units with entitlements equal to the amount by which the entitlements were exceeded; or
  - (b) for subsection (2)(b)—suspension for the SM year of all the holder's SM units with unused entitlements.

#### 591 Criteria for cancelling SM units

- (1) This section prescribes criteria under section 68B(4)(b)(i) of the Act for a court cancelling SM units under section 68B(2) of the Act.
- (2) The prescribed criteria apply if, in an SM year, an SM unit holder is convicted of a serious fisheries offence involving taking or possessing an amount of spanish mackerel that exceeds the holder's unused SM unit entitlements for the SM year by at least 500kg (whole weight).
- (3) The prescribed criteria is cancellation of the number of the holder's SM units with an entitlement equivalent to the amount of spanish mackerel unlawfully taken or possessed by the holder.

### **Chapter 11 Other commercial fisheries**

#### Part 1 Commercial crab fishery ('C1')

#### 592 What is the commercial crab fishery

The *commercial crab fishery* is activities by way of fishing—

- (a) relating to crabs to which section 595 applies in the fishery area mentioned in section 594; and
- (b) under the authorisations and conditions stated in this part.

#### 593 Fishery symbol

The fishery symbol for the fishery is 'C1'.

#### 594 Fishery area

The fishery area consists of all tidal waters in the following areas—

- east of longitude 142°31'49" east
- north of latitude 10°48' south and between longitude 141°20' east and longitude 142°31'49" east
- in the Gulf of Carpentaria between the 25n mile line and the shore, south of latitude 10°48' south.

#### 595 What fish may be taken

Only crabs, other than spanner crabs, may be taken under the licence.

Note—

For spanner crabs, see parts 1A and 1B.

#### 596 Permitted ways of taking crabs

- (1) Crabs may only be taken by using a crab pot or dilly (each of which is an item of *crab apparatus*).
- (2) No more than a total of 50 items of crab apparatus, including any combination of items of crab apparatus, may be used at a time.
- (3) Also, no more than 10 items of crab apparatus may be fixed to a single line or attached to each other in sequence.

#### 596A Use of particular crab apparatus

Two or more items of crab apparatus that are fixed to a single line, or attached to each other in sequence, must not be used in the following waters—

- (a) the waters of Moreton Bay (whole) south of latitude 27°18.430' south;
- (b) the waters of Great Sandy Strait south of a line between Point Vernon on the mainland and Moon Point on Fraser Island.

#### 596B Possession of crab apparatus

A commercial fisher must not possess on a boat in the fishery area more than a total of 50 items of crab apparatus, including any combination of items of crab apparatus.

#### 597 Use of primary boats

A primary boat must not be longer than 14m.

#### 598 Use of tender boats

A tender boat must not be used more than 800m from its primary boat.

### 599 Permitted distance for an assistant fisher to be under direction

The permitted distance for an assistant fisher to be under direction of a commercial fisher is 800m.

#### 600 Marking of fishing apparatus

- (1) An item of crab apparatus used to take crabs must—
  - (a) have attached to it a tag on which is written the name of the owner of the apparatus; or
  - (b) be marked with the boat mark for the owner's primary boat.
- (2) Also, the crab apparatus must be attached by a rope to either—
  - (a) a compliant float that is at least 15cm in all its dimensions; or
  - (b) a fixed object above the high water mark, including, for example, a jetty or tree.
- (3) If crab apparatus is attached to a fixed object under subsection (2)(b), a tag, on which is written the boat mark for the primary boat of the owner of the apparatus, must be attached to the part of the rope above the high water mark.
- (4) If 2 items of crab apparatus are fixed to a line, one end of the line must have attached to it 2 compliant floats that are at least 15cm in all their dimensions.
- (5) If 3 or more items of crab apparatus are fixed to a line—
  - (a) one end of the line must have attached to it a compliant float that is at least 25cm in all its dimensions; and
  - (b) the other end of the line must have attached to it a flag that is at least 2m above the water; and
  - (c) a tag must be attached to the line near the float or flag stating the number of items of crab apparatus that are attached to the line.

#### (6) In this section—

compliant float, for using crab apparatus, means a float that—

- (a) is light coloured and clearly visible on the surface of the water; and
- (b) is marked with the boat mark for the primary boat of the owner of the apparatus.

## Part 1A Commercial spanner crab fishery (managed area A) ('C2')

#### Division 1 Definition

### 600A What is the commercial spanner crab fishery (managed area A)

The *commercial spanner crab fishery (managed area A)* is activities by way of fishing—

- (a) relating to spanner crabs in the fishery area mentioned in section 600C; and
- (b) under the relevant authorisations and conditions stated in this part.

#### Division 2 Fishery symbol and area

#### 600B Fishery symbol

The fishery symbol for the fishery is 'C2'.

Note-

For licences on which both the fishery symbols 'C2' and 'C3' are written, see section 271 (Conditions of licences on which more than 1 fishery symbol is written).

#### 600C Fishery area

The fishery area consists of tidal waters south of latitude 23° south and east of longitude 151°45′ east.

### Division 3 Taking spanner crab under the licence

#### 600D What fish may be taken

Only spanner crabs may be taken under the licence.

### 600E Taking spanner crabs in more than 1 spanner crab fishery

- (1) This section applies if a person is authorised to take spanner crabs under a licence on which the fishery symbols 'C2' and 'C3' are written.
- (2) If the person has taken a spanner crab (the *first crab*) under part 1B, the person must not take a crab under this part until the first crab has been brought ashore on the mainland.

#### 600F Permitted apparatus—dillies

- (1) A spanner crab may be taken only by using a dilly.
- (2) A commercial fisher must not possess more than a total of 50 dillies on a boat in the fishery area.
- (3) A person may use a dilly under the licence only if the dilly complies with division 4.
- (4) A person acting under the licence must not—
  - (a) use more than 45 dillies at a time; or
  - (b) set more than 15 dillies on a single line.

#### Division 4 General requirements for dillies

Note-

Under section 600ZC(4), the conditions for use of dillies under this division also apply to a licence in the commercial spanner crab fishery (managed area B) under part 1B.

#### 600G Frame area

A dilly must have—

- (a) an area within its frame of no more than 1m<sup>2</sup>; and
- (b) a net drop below its frame of no more than 10cm.

#### 600H Net

- (1) A dilly's net must have only 1 layer of mesh and each mesh in the layer must be square or rectangular.
- (2) The mesh size of the net must be at least 25mm.

#### 600l Marking of dillies

- (1) A dilly used to take spanner crabs must—
  - (a) have a compliant float attached to it; and
  - (b) either—
    - (i) have attached to it a tag on which is written the name of the owner of the dilly; or
    - (ii) be marked with the boat mark for the owner's primary boat.
- (2) Also, if 2 or more dillies are fixed to a line—
  - (a) one end of the line must be attached to a compliant float; and
  - (b) the float must be attached to a flag that is at least 2m above the water.

#### (3) In this section—

compliant float, for using a dilly, means a float that is—

- (a) light coloured and clearly visible on the surface of the water; and
- (b) at least 15cm in all its dimensions; and
- (c) marked with the boat mark for the primary boat of the owner of the dilly.

#### Division 5 Annual quota

#### 600J Annual quota for fishery

The quota for spanner crabs for the fishery for an ITQ year is 1923t.

#### Division 6 Other conditions

#### 600K Use of primary boats

A primary boat must not be longer than 20m.

#### 600L Use of tender boats

A tender boat must not be longer than 7m nor used more than 800m from its primary boat.

### 600M Permitted distance for an assistant fisher to be under direction

The permitted distance for an assistant fisher to be under direction is 800m.

#### Division 7 Provisions about ITQ units

#### **Subdivision 1** General provisions

#### 600N Nature of an ITQ unit

Each ITQ unit is—

- (a) an authority, the entitlement for which is provided for under subdivisions 2 and 3; and
- (b) a quota for the fishery.

#### 600NA Restriction on issue of ITQ units

The chief executive must not issue ITQ units.

#### Subdivision 2 Entitlement

#### 6000 Entitlement under ITQ unit

- (1) The holder of an ITQ unit or a person acting under the ITQ unit may take in an ITQ year the weight of spanner crabs worked out by dividing the annual quota for the year by the total number of ITQ units that have been issued.
- (2) The authorisation for each ITQ year is the holder's *entitlement* under the ITQ unit for the year.
- (3) However, the entitlement applies only while the holder holds a licence on which the fishery symbol 'C2' is written.
- (4) The entitlement is also subject to any relevant prohibitions or restrictions under this regulation, a management plan, the ITQ unit or the licence.

Examples of relevant restrictions—

• restrictions under fisheries declarations under chapter 2, 3 or 4

 conditions applying generally to licences with fishery symbols under chapter 6, part 6

#### 600P When ITQ unit entitlement is used for an ITQ year

- (1) The entitlement under an ITQ unit is *used* for an ITQ year—
  - (a) when the unit holder or a person acting for the holder under the unit has taken in the year under any C2 fishery licence held by the holder an amount of spanner crab equalling the holder's entitlement under the ITQ unit; or
  - (b) if section 600Q applies.
- (2) The *unused entitlement* of a holder's ITQ unit for an ITQ year is the amount of (whole weight) spanner crab for the ITQ unit that has not been taken for the ITQ year under any C2 fishery licence held by the ITQ unit holder.
- (3) In this section—

(whole weight) spanner crab means the weight of an entire intact spanner crab.

#### 600Q No carrying forward of unused entitlement

- (1) This section applies if in an ITQ year an ITQ unit holder or a person acting for the holder takes an amount of spanner crab for the holder's ITQ units that is less than the total entitlements under the ITQ units.
- (2) The holder is taken at the end of the ITQ year to have used all the entitlements under the ITQ units held by the holder for the ITQ year.

#### 600R Particular notice is evidence of unused entitlement

(1) This section applies if an ITQ unit holder has obtained a written notice from the chief executive stating the amount of unused entitlement under the holder's ITQ units for a stated ITQ year on a stated date.

(2) The notice is evidence of the amount of unused entitlement under the ITQ units for the stated ITQ year on the stated date.

#### Subdivision 3 ITQ unit certificates

#### 600S Content of ITQ unit certificates

An ITQ unit certificate must state each of the following—

- (a) the certificate number;
- (b) the name of the person who holds the ITQ units mentioned in the certificate;
- (c) that the certificate is issued for the taking of spanner crabs in the fishery area under the licence;
- (d) the number of ITQ units held by the person;
- (e) if the chief executive has imposed conditions on the ITQ units—the conditions;
- (f) if the chief executive has suspended any of the ITQ units—
  - (i) the number of ITQ units suspended; and
  - (ii) the period of the suspension.

#### 600T Evidentiary provision for ITQ unit certificate

An ITQ unit certificate is evidence of—

- (a) the number of ITQ units held when the certificate was—
  - (i) issued: or
  - (ii) changed or replaced under section 600V; and
- (b) the conditions, if any, imposed on the ITQ units.

#### Subdivision 4 Transfer of ITQ units

#### 600U Only whole ITQ units may be transferred

A part of an ITQ unit can not be transferred.

#### 600V ITQ unit certificate changes required

- (1) This section applies if under section 65B of the Act the chief registers an application to transfer ITQ units.
- (2) The chief executive must give effect to the transfer by changing, cancelling or replacing the transferor's and transferee's current ITQ unit certificates.

#### 600W Entitlement of transferee

- (1) The entitlement of the transferred under ITQ units transferred in an ITQ year is as follows—
  - (a) for that part of the ITQ year after registration of the transfer—the entitlement of the transferor under the units immediately before the registration;
  - (b) for a later ITQ year—the entitlement the transferor would have had under the units at the beginning of the ITQ year, as if the units had not been transferred.
- (2) For subsection (1)(a), if part of the entitlement of the transferor under a particular transferred ITQ unit has been used, the whole entitlement of the transferee under that unit is taken to have been used.

## Part 1B Commercial spanner crab fishery (managed area B) ('C3')

#### Division 1 Definition

### 600X What is the commercial spanner crab fishery (managed area B)

The *commercial spanner crab fishery (managed area B)* is activities by way of fishing—

- (a) relating to spanner crabs in the fishery area mentioned in section 600Z; and
- (b) under the relevant authorisations and conditions stated in this part.

#### Division 2 Fishery symbol and area

#### 600Y Fishery symbol

The fishery symbol for the fishery is 'C3'.

Note-

For licences on which both the fishery symbols 'C2' and 'C3' are written, see section 271 (Conditions of licences on which more than 1 fishery symbol is written).

#### 600Z Fishery area

The fishery area consists of the following tidal waters—

- waters north of latitude 10°48' south and between longitude 141°20' east and longitude 142°31'49" east
- waters in the Gulf of Carpentaria between the 25n mile line and the shore of the mainland, south of latitude 10°48' south.

### Division 3 Taking spanner crab under the licence

#### 600ZA What fish may be taken

Only spanner crabs may be taken under the licence.

### 600ZB Taking spanner crabs in more than 1 spanner crab fishery

- (1) This section applies if a person is authorised to take spanner crabs under a licence on which the fishery symbols 'C2' and 'C3' are written.
- (2) If the person has taken a spanner crab (the *first crab*) under part 1A, the person must not take a crab under this part until the first crab has been brought ashore on the mainland.

#### 600ZC Permitted apparatus—dillies

- (1) A spanner crab may be taken only by using a dilly.
- (2) A commercial fisher must not possess more than a total of 35 dillies on a boat in the fishery area.
- (3) A person acting under the licence must not—
  - (a) use more than 30 dillies at a time; or
  - (b) set more than 10 dillies on a single line.
- (4) The conditions for dillies under the commercial spanner crab fishery (managed area A), under part 1A, division 4 apply to a dilly used under the licence.

#### Division 4 Daily quota

#### 600ZD Daily quota under licence

- (1) The quota of spanner crabs that may be taken or possessed each day under the licence is 16 containers of spanner crabs.
- (2) For subsection (1)—
  - (a) a container must be counted as 2 containers if—
    - (i) it has a whole spanner crab protruding above its top; or
    - (ii) it can not have another container stacked on top of it so that the other container's bottom touches the top of the container on all sides; and
  - (b) if the spanner crabs are not held in a container—the number of containers is worked out by dividing the number of crabs taken or possessed by 30.
- (3) In this section—

*container*, of spanner crabs, means a container with a capacity of no more than 66L.

Note-

An empty container that has internal dimensions of 571mm x 381mm x 305mm has a capacity of approximately 66L. Containers used to hold spanner crabs are commonly called 'baskets'.

#### Division 5 Other conditions

#### 600ZE Where spanner crabs may be brought ashore

A spanner crab taken under the licence may be brought ashore only on the mainland west of longitude 151°45' east.

#### 600ZF Use of primary boats

A primary boat must not be longer than 20m.

#### 600ZG Use of tender boats

A tender boat must not be longer than 7m nor used more than 800m from its primary boat.

### 600ZH Permitted distance for an assistant fisher to be under direction

The permitted distance for an assistant fisher to be under direction is 800m.

## Part 2 Commercial crayfish and rocklobster fishery ('R')

#### What is the commercial crayfish and rocklobster fishery

The *commercial crayfish and rocklobster fishery* is activities by way of fishing—

- (a) relating to the fish mentioned in section 604 in the fishery area mentioned in section 603; and
- (b) under the authorisations and conditions stated in this part.

#### 602 Fishery symbol

The fishery symbol for the fishery is 'R'.

#### 603 Fishery area

The fishery area consists of the following tidal waters—

• waters east of longitude 142°31'49" east, and north of latitude 14° south

• the Gulf of Carpentaria and adjoining waterways, between the 25n mile line and the shore, south of latitude 10°48' south.

#### 604 What fish may be taken

Only red champagne lobster and tropical rocklobster may be taken under the licence.

#### 605 Permitted ways of taking crayfish and rocklobster

- (1) Fish may only be taken by—
  - (a) hand; or
  - (b) using hand-held non-mechanical implements; or
  - (c) using spears or spear guns.
- (2) Underwater breathing apparatus may also be used when taking fish.
- (3) Only primary boats or tender boats may be used to take fish.
- (4) No more than 1 person may take fish from a primary boat or tender boat at the same time.

#### 605A Annual quota

- (1) The annual quota of fish that may be taken under the licence is the quota stated on the licence.
- (2) The total annual quota for all licences must not be more than 195000 units.
- (3) In this section—

unit means 1kg of (whole weight) fish.

#### 606 Use of primary boats

A primary boat must not be longer than 20m.

#### 607 Use of tender boats

A tender boat must not be used further than 5n miles from the following—

- (a) generally—its primary boat;
- (b) if its primary boat is located at a reef—the reef.

### 608 Permitted distance for an assistant fisher to be under direction

The permitted distance for an assistant fisher to be under direction of a commercial fisher is—

- (a) 5n miles; or
- (b) if the commercial fisher is fishing on a reef, 5n miles from the reef.

## Part 2A Commercial shark and ray fishery ('S')

#### 608A What is the commercial shark and ray fishery

The *commercial shark and ray fishery* is activities by way of fishing—

- (a) relating to the fish to which section 608C applies; and
- (b) in the fishery area and under the authorisations and conditions mentioned in section 608D.

#### 608B Fishery symbol

The fishery symbol for the fishery is 'S'.

#### 608C What fish may be taken

Only the following fish may be taken under the licence—

(a) shark, other than white shark, sandtiger shark or speartooth shark;

Note—

The grey nurse shark (*Carcharias taurus*) is prescribed as endangered wildlife under the *Nature Conservation Act 1992*. See section 88 (Restrictions on taking protected animal and keeping or use of unlawfully taken protected animal) of that Act.

(b) rays.

#### 608D Relevant authorisations and conditions for taking fish

- (1) The fish to which section 608C applies may be taken only in the fishery area and under the relevant authorisations and conditions stated in a fishery provision for a commercial fishery (an *applied fishery*) under—
  - (a) chapter 8, part 1, 2, 4 or 5; or
  - (b) chapter 9.
- (2) However, the fish may be taken under the licence—
  - (a) in only 1 applied fishery at any one time; and
  - (b) only if the licence has written on it a fishery symbol for the applied fishery in which the fish are taken.

## Part 3 Commercial trawl fishery (fin fish) ('T4')

#### 609 What is the commercial trawl fishery (fin fish)

The *commercial trawl fishery (fin fish)* is activities by way of fishing—

- (a) relating to the fish mentioned in section 612 in the fishery area mentioned in section 611; and
- (b) under the authorisations and conditions stated in this part.

#### 610 Fishery symbol

The fishery symbol for the fishery is 'T4'.

#### 611 Fishery area

The fishery area consists of all tidal waters within the following boundary—

- from the 20 fathom depth contour east of Caloundra Head, east to the 50 fathom depth contour
- along the 50 fathom depth contour to east of Sandy Cape, Fraser Island
- west to the 20 fathom depth contour
- along the 20 fathom depth contour to east of Caloundra Head.

#### 612 What fish may be taken

Only red spot or stout whiting may be taken under the licence.

#### 613 Permitted ways of taking whiting

- (1) Red spot or stout whiting may only be taken by using otter trawl nets that comply with this section.
- (2) An otter trawl net must not be longer than 88m and must have a mesh size of at least 38mm but no more than 60mm.
- (3) For subsection (2), the length of an otter trawl net is worked out from the combined length of the following ropes when taut—
  - (a) the head and bottom ropes;

- (b) the rope fixing the net's opening size;
- (c) the ropes to which the net's mesh is attached;
- (d) the part of another rope, other than a lazy line or log rope, to which a wing net is attached.
- (4) Each of the sweeps of an otter trawl net must not be longer than 128m each.
- (5) For subsection (3), an otter trawl net's sweeps includes a chain, rope, shackle, wire or other fitting used to attach otter boards or sleds to the net.
- (6) However, if fittings mentioned in subsection (5) are joined to make a single fitting, the single fitting is 1 sweep.
- (7) An otter trawl net must not be used from a boat longer than 20m.

#### 614 Fishery period

Red spot or stout whiting may only be taken in the period stated on the licence.

## Chapter 12 Protection of fish habitats and fisheries resources

#### Part 1 Declared fish habitat areas

#### Division 1 Declaration of fish habitat areas

#### 615 Areas declared to be fish habitat areas

(1) Subject to sections 616 to 619, each area shown on a plan (a *fish habitat area plan*) mentioned in schedule 3, column 1 is

declared to be a fish habitat area.

(2) A copy of a fish habitat area plan may be inspected, free of charge, during office hours on business days at the department's head office or on the department's website.

Editor's note—

On the notification day, the department's head office was at 80 Ann Street, Brisbane and copies of the plans were available for inspection on the department's website.

#### 616 Areas included in declared fish habitat area

- (1) If, for an entry for a declared fish habitat area in schedule 3, column 1, an area is stated opposite the entry in schedule 3, column 2, as included in the declared fish habitat area, the declared fish habitat area includes the stated area.
- (2) Subsection (1) is subject to sections 617(1)(a) and 618.
- (3) Each declared fish habitat area shown on a fish habitat area plan mentioned in schedule 3, column 1 includes the unallocated State land or national park land that is within the outer boundary shown on the plan for the area.
- (4) Subsection (3) is subject to sections 617(1)(a) to (c) and 618.

#### 617 Areas excluded from declared fish habitat area

- (1) A declared fish habitat area excludes the following areas—
  - (a) the area of a channel marked by aids to navigation;
  - (b) if, for the entry for the declared fish habitat area in schedule 3, column 1, an area is stated opposite the entry in schedule 3, column 2, as excluded from the declared fish habitat area—the stated area;
  - (c) if the fish habitat area plan for the declared fish habitat area states or shows an area is excluded from the declared fish habitat area—the stated or shown area;
  - (d) if the declared fish habitat area is shown on a fish habitat area plan mentioned in schedule 3, column 1—land that

is not unallocated State land or national park land within the outer boundary shown on the plan.

(2) Subsection (1)(d) is subject to section 616(1).

### 618 Particular cables and air space excluded from declared fish habitat area

- (1) A declared fish habitat area excludes a cable that—
  - (a) is in a fixed position in air space within the boundary shown on the fish habitat area plan for the area; and
  - (b) is not in contact with land, water or a part of a plant in the area.

Examples of a cable—

an overhead electric line or telecommunication cable

- (2) Subsection (3) applies if—
  - (a) a person proposes, under a law of the State or Commonwealth, to install a cable in air space within the boundary shown on the fish habitat area plan for a declared fish habitat area; and
  - (b) under the proposal, the cable, when installed, will not be in contact with land, water or a part of a plant in the area.
- (3) The declared fish habitat area excludes the air space that is to be occupied by the cable under the proposal.
- (4) In this section—

proposal includes an application.

#### 619 Interpretation of fish habitat area plans

(1) Anything stated in schedule 3, column 2, or shown or written on a fish habitat area plan, about the boundary of a declared fish habitat area has effect for deciding the location of the boundary.

- (2) A line in relation to a boundary of a declared fish habitat area on a fish habitat area plan—
  - (a) shows what forms the boundary; and
  - (b) is only indicative of the current position of the boundary.
- (3) If a boundary shown on a fish habitat area plan has a gap in it, the boundary continues in a straight line across the gap to the nearest point of the boundary on the other side of the gap.

### Division 2 Prohibited activities in or affecting declared fish habitat areas

#### 620 Person not to take bait using digging implement

- (1) A person must not in a declared fish habitat area take fish for bait by using a digging implement.
  - Maximum penalty—20 penalty units.
- (2) Subsection (1) does not apply to a person using a hand pump only for taking yabbies.

#### 621 Person not to remove weeds etc.

- (1) A person must not do any of the following things in a declared fish habitat area—
  - (a) remove weeds;
  - (b) use a pesticide;
  - (c) carry out biological control of a pest.

Maximum penalty—20 penalty units.

- (2) Also, a person must not do a thing mentioned in subsection (1) outside a declared fish habitat area if doing the thing is likely to affect a fish habitat in the declared fish habitat area.
  - Maximum penalty—20 penalty units.

- (3) However, subsection (1) or (2) does not apply to a person doing a thing mentioned in subsection (1) if the person does the thing in compliance with the fish habitat area code of practice.
- (4) In this section—

*biological control*, of a pest, means controlling the presence or spread of the pest by introducing a natural enemy of the pest, including, for example, a natural predator of the pest or a bacteria or virus that may be harmful to the pest.

fish habitat area code of practice means the code of practice under section 119 of the Act called 'Fish Habitat Area code of practice—The lawful use of physical, pesticide and biological controls in a declared Fish Habitat Area', published by the department.

Editor's note—

On the notification day the code was available for inspection by the public during office hours on business days at the department's head office at 80 Ann Street, Brisbane and also available for inspection on the department's website.

*pest* means a pest or disease declared under a law of the State, the Commonwealth or another State.

#### Part 2 Diseased fisheries resources

#### 622 Declared diseases

- (1) Each of the following is a declared disease under section 97(1) of the Act—
  - (a) a bacteria, fungus, parasite, pest or virus mentioned in schedule 4;
  - (b) a residue of BHC that has a concentration greater than 0.01 mg/kg for the residue in fisheries resources.

(2) In this section—

**BHC** means a chemical that is the sum of isomers of 1, 2, 3, 4, 5, 6-hexachlorocyclohexane, other than lindane.

#### Part 3 Noxious fisheries resources

### 623 Fisheries resources prescribed as noxious fisheries resources

- (1) Each of the following is a noxious fisheries resource for the Act, schedule, definition *noxious fisheries resources*
  - (a) a fish identified in schedule 6, part 1;
  - (b) a hybrid of a fish identified in schedule 6, part 1 and a fish of another species.
- (2) Despite subsection (1), a nile perch is not a noxious fisheries resource if it is dead.

## Part 4 Nonindigenous fisheries resources

### Prescribed nonindigenous fisheries resources prohibitions and to which duties apply—Act, ss 90 and 92

- (1) This section prescribes—
  - (a) for section 90(2) of the Act, the nonindigenous fisheries resources to which section 90(1)(a) and (b) of the Act does not apply; and
  - (b) for section 92(2) of the Act, the nonindigenous fisheries resources to which section 92(1) of the Act does not apply.

(2) The prescribed nonindigenous fisheries resources are the fish identified in schedule 6, part 2.

## Chapter 13 Fisheries offences and related matters

#### Part 1 Serious fisheries offences

### Fisheries offences prescribed as serious fisheries offences—Act, schedule

(1) This section prescribes serious fisheries offences for the Act, schedule, definition *serious fisheries offence*.

Note—

Other fisheries offences are also prescribed as serious fisheries offences under the management plans.

- (2) The offences under each of the following provisions of the Act are prescribed as serious fisheries offences—
  - section 77(1) and (2)
  - section 78(1) and (2)
  - section 79
  - section 79A
  - section 81(1)
  - section 82
  - section 89
  - section 90(1)
  - section 118(4)
  - section 176(1)

- section 182(1).
- (3) Also, an offence under section 219(2) of the Act is prescribed as a serious fisheries offence if, for that provision, an offence committed by a person acting under an authority is prescribed as a serious fisheries offence under subsection (2) or a management plan.

Editor's note—

The headings to the sections of the Act mentioned are as follows—

- 77 (Contravention of particular fisheries declarations)
- 78 (Prohibited acts about regulated fish)
- 79 (Quota offences)
- 79A (Contravening a condition of an authority)
- 81 (Use of explosives etc. prohibited)
- 82 (Offence to do prescribed act)
- 89 (Noxious fisheries resources not to be possessed, released etc.)
- 90 (Nonindigenous fisheries resources not to be possessed, released etc.)
- 118 (Information requirements)
- 176 (False, misleading or incomplete documents)
- 182 (Obstruction etc. of inspector)
- 219 (Holder of authority responsible for ensuring Act complied with).

## Part 2 Prescribed acts that must be done only by authority holders

#### 626 Purpose of pt 2

This part prescribes, for section 82 of the Act, acts that must be done only by the holder of an authority.

#### 627 Using boats

- (1) A person may use a primary boat or tender boat to take fish for trade or commerce only if the person—
  - (a) holds, or is acting under, a commercial fishing boat licence for the boat; and
  - (b) is—
    - (i) a commercial fisher; or
    - (ii) an assistant fisher acting under the direction of a commercial fisher who is also using the boat.
- (2) A person may use another type of boat to take fish for trade or commerce only if the person holds, or is acting under, an authority under which the boat may be used for taking fish for trade or commerce.

#### 628 Conducting charter fishing trips in off shore waters

- (1) A person may conduct a charter fishing trip in offshore waters only if the person holds a charter fishing licence.
- (2) Despite subsection (1), a person acting under a charter fishing licence, other than the licence holder, does not unlawfully conduct a charter fishing trip in offshore waters only because the person is not the holder of the licence.

#### 629 Taking fish for trade or commerce

- (1) A person may take fish for trade or commerce only if the person—
  - (a) is a commercial fisher; or
  - (b) is an assistant fisher acting under the direction of a commercial fisher; or
  - (c) holds another authority that authorises the taking of fish for trade or commerce.
- (2) Despite subsection (1), a person, other than a person mentioned in subsection (1), who is acting under an authority

authorising fish to be taken for trade or commerce, does not unlawfully take the fish only because the person is not a person mentioned in subsection (1).

#### 630 Carrying fish taken for trade or commerce

- (1) A person may use a boat, or allow a boat to be used, to carry fish taken for trade or commerce, only if the person holds a carrier boat licence or another authority allowing the use of the boat for carrying fish taken for trade or commerce.
- Despite subsection (1), a person is not required to hold a carrier boat licence or other authority mentioned in subsection (1), for using a boat, or allowing a boat to be used for carrying—
  - (a) dead fish on a registered commercial ship in Queensland waters north of latitude 17°52' south (the *relevant tropical waters*); or
  - (b) dead fish, other than regulated coral reef fin fish, on a commercial fishing boat in the relevant tropical waters; or
  - (c) tropical rocklobster on a commercial fishing boat identified in a licence with the fishery symbol 'R' written on it.
- (3) In this section—

registered commercial ship means a boat registered as a commercial ship under the *Transport Operations (Marine Safety) Act 1994*.

### 632 Selling Queensland fisheries resources before second point of sale

- (1) A person (a *seller*) may sell fisheries resources taken from Queensland waters only if the seller—
  - (a) holds an authority that authorises the sale; and

- (b) gives the person buying the fisheries resources the number of the authority.
- (2) However, subsection (1) does not apply if—
  - (a) the sale is authorised under chapter 7 or a management plan; or
  - (b) the seller cultivated the fisheries resources in a way that was authorised under the Planning Act; or
  - (c) the seller sells the fisheries resources after the resources have been sold by another person under subsection (1); or
  - (d) the seller sells the fisheries resources after the resources have been bought from another person who cultivated the fisheries resources in a way that was authorised under the Planning Act.

#### 634 Releasing aquaculture fisheries resources

- (1) A person may release aquaculture fisheries resources into Queensland waters only if the person holds a general fisheries permit authorising the person to release the resources into the waters.
- (2) However, subsection (1) does not apply if—
  - (a) the person releases the fisheries resources under a management plan; or
  - (b) the person releases the fisheries resources for carrying out fisheries development relating to aquaculture and the development is carried out in a way that is authorised under the Planning Act; or
  - (c) the person releases the fisheries resources into private non-tidal waters and the fisheries resources belong to a population of a species that is indigenous to the area where they are released; or
  - (d) the fisheries resources are mentioned in schedule 10C, part 2, column 2 and the person releases them into

private non-tidal waters in the river basin mentioned opposite the resources in schedule 10C, part 2, column 1.

(3) In this section—

*private non-tidal waters* means non-tidal waters, other than waters of a waterway, on privately owned land.

### 635 Placement of fisheries resources cultivated other than for sale

- (1) This section applies to fisheries resources—
  - (a) cultivated other than for sale; and
  - (b) taken from an area, whether in or out of the State.
- (2) A person may place the fisheries resources in an area in the State only if the person holds an authority authorising the placement of the resources in the area.

### 636 Carrying out particular development in declared fish habitat area

- (1) This section applies for carrying out, in a declared fish habitat area, development mentioned in both of the following—
  - (a) the Planning Regulation, schedule 3, part 2, table 1, item 3(d) or table 4, item 3(d) or (e);
  - (b) schedule 1, table 3 of the minor impact works code.
- (2) A person may carry out the development in the declared fish habitat area only if the person holds a resource allocation authority authorising the person to interfere with the declared fish habitat area.

#### 637 Collecting dead marine wood from unallocated State land

A person may carry out development mentioned in the Planning Regulation, schedule 3, part 2, table 4, item 4(a), on unallocated State land only if the person holds a resource

allocation authority authorising the person to collect dead marine wood for trade or commerce from the land.

#### 638 Nonindigenous fisheries resources

- (1) A person may do any of the following acts involving nonindigenous fisheries resources (each of which is a *prescribed act*) only if the person holds an authority authorising the act—
  - (a) bring the fisheries resources or cause them to be brought into the State;
  - (b) buy, possess or rear the fisheries resources;
  - (c) release the fisheries resources, or cause them to be released, into Queensland waters;
  - (d) sell the fisheries resources.
- (2) However, subsection (1) does not apply if the act involving the fisheries resources is authorised under a management plan or the Planning Act.
- (3) Also, subsection (1)(a) to (c) does not apply if—
  - (a) the fisheries resources are fish mentioned in schedule 6, part 2; and
  - (b) the fish are—
    - (i) released into waters other than waters on unallocated State land; and
    - (ii) kept in a way preventing their escape into other waters.

#### 639 Noxious fisheries resources

A person may carry out any of the following activities involving noxious fisheries resources only if the person holds an authority authorising the activity—

- (a) bringing the resources, or causing the resources to be brought, into the State;
- (b) possessing, rearing, selling or buying the resources;
- (c) releasing the resources, or causing the resources to be placed or released, into Queensland waters.

### 640 Entering, or taking particular oysters from, particular areas

- (1) A person may enter a marked licensed area or take a blacklip oyster or milky oyster from a marked licensed area only if the person—
  - (a) holds a licence on which the area is stated; or
  - (b) is nominated by the holder of a licence mentioned in paragraph (a).
- (2) In this section—

#### marked licensed area means an area—

- (a) stated on a licence with the fishery symbol 'O' written on it; and
- (b) that the licence holder, or the holder's nominee, has identified, by using markers and signs, as the area to which the licence relates.

### 640A Taking freshwater fish from prescribed stocked impoundment using fishing or set line

An adult may take a freshwater fish from a prescribed stocked impoundment using a fishing line or set line only if the person holds a stocked impoundment permit.

#### Part 3 Miscellaneous offences

#### 641 Obstructing persons fishing under an authority

(1) A person must not obstruct a commercial fisher, an assistant fisher or someone else acting under an authority, who is using a net to take fish, unless the person has a reasonable excuse.

Maximum penalty—20 penalty units.

(2) A person must not disturb fish to prevent a commercial fisher, assistant fisher or someone else acting under an authority from taking them.

Maximum penalty—20 penalty units.

#### Particulars to be legible, visible and in English

(1) This section applies if a person is required under a management plan or this regulation, other than chapter 14, parts 1 to 5, to write or mark particulars in or on a document or other thing.

#### Examples—

- markings on floats attached to fishing apparatus
- markings on boats
- (2) The person must write or mark the particulars in or on the document or thing, legibly, visibly and in English.
  - Maximum penalty—20 penalty units.
- (3) Subsection (2) does not prevent a person writing or marking the particulars in another language in addition to English.

#### Part 4 Other matters

#### 642A Prescribed fishing apparatus—Act, s 14

- (1) For section 14(3) of the Act, definition *prescribed fishing* apparatus, paragraph (b), a fish trap is a prescribed fishing apparatus.
- (2) In this section—

**fish trap** means a structure made predominantly from stone or organic material that creates a holding area designed to capture a small quantity of fish.

#### 642B Prescribed waters—Act, s 14

For section 14(3) of the Act, definition *prescribed waters*, paragraph (b), the following regulated waters are prescribed—

- Coombabah Lake and Coombabah Creek
- Swan Bay
- Wolf Rock (grey nurse shark protection area)
- Tinana Creek Barrage
- Mary River Barrage
- Burnett River Barrage
- Kolan River Barrage
- Keppel Bay (fishing)
- Fitzroy River Barrage
- Hook Island (fishing)
- Yanks Jetty at Orpheus Island
- Centenary Lakes, Cairns
- Barron River (fishing)
- Bizant River, Princess Charlotte Bay.

### Chapter 14 Reporting

#### Part 1 Preliminary

#### 643 Simplified outline of ch 14

In outline, this chapter provides for requirements about obtaining, keeping and giving information and documents as follows—

- (a) parts 2 to 5 provide for particular information requirements for section 118 of the Act and additional requirements for keeping and giving particular documents and information;
- (b) part 6 provides for keeping and using the AIVR system;
- (c) part 7 provides for particular requirements for installing, maintaining and using VMS equipment;
- (d) part 8 provides for making guidelines for giving information or notices.

# Part 2 Requirements for persons acting under particular authorities

#### Division 1 Definitions

#### 644 Definitions for pt 2

In this part—

#### authorised boat means—

- (a) for a holder of a commercial fishing boat licence—the primary boat identified in the licence; or
- (b) for a holder of another relevant authority—
  - (i) a boat identified in the authority; or
  - (ii) if a type of boat is identified in the authority—a boat of the type.

#### relevant authority means—

- (a) a commercial fishing boat licence or another authority that allows the holder of the authority to take or possess fish for trade or commerce; or
- (b) a charter fishing licence.

# Division 2 Person other than relevant authority holder using authorised boat under relevant authority

#### 645 Application of div 2

This division applies if—

- (a) the chief executive has, by written notice, required the holder of a relevant authority to keep and give to the chief executive, in the approved form, information about the daily use of an authorised boat for the holder; and
- (b) the authority holder is not the person in control of the boat on a day or a number of days (the *relevant period*) for which the boat is being used; and
- (c) another person is in control of the boat during the relevant period.

#### 646 Information requirement for authority holder

The holder of the relevant authority must, before the relevant period starts, give the approved form to the person who is to be in control of the authorised boat by—

- (a) giving the form personally to the person; or
- (b) ensuring the form is left on the boat for the person and telling the person where the form has been left.

### 647 Information requirements for person in control of authorised boat

The person in control of the authorised boat during the relevant period must—

- (a) keep the approved form for the relevant period; and
- (b) at the end of the relevant period, give the approved form to the authority holder by—
  - (i) giving the form personally to the holder; or
  - (ii) ensuring the form is left on the boat for the authority holder and telling the authority holder where the form has been left.

### 648 Additional requirements for person in control of authorised boat

- (1) The person in control of the authorised boat must also ensure the approved form is kept on the boat and is available for immediate inspection during the relevant period.
- (2) However, subsection (1) does not apply if—
  - (a) the authorised boat is used in a commercial fishery to which a quota does not apply; and
  - (b) the relevant period 24 hours or less.

# Division 3 Person other than relevant authority holder fishing under authority

#### 649 Application of div 3

This division applies if—

- (a) the chief executive has, by written notice, required the holder of a relevant authority to keep and give the chief executive, in the approved form, information about the daily fishing activities under the authority; and
- (b) the authority holder is not fishing under the authority on a day or a number of days (the *relevant period*); and
- (c) another person (the *relevant person*) is fishing under the authority during the relevant period.

#### 650 Information requirement for relevant authority holder

The holder of the relevant authority must give the approved form to the relevant person before the relevant period starts.

#### 651 Information requirements for relevant person

The relevant person must—

- (a) keep the approved form for the relevant period; and
- (b) give the form to the authority holder as soon as practicable after the end of the relevant period.

#### 652 Additional requirements for relevant person

The relevant person must also ensure the approved form is—

- (a) kept at the place where the person is fishing under the relevant authority; and
- (b) available for immediate inspection during the relevant period.

#### Part 3 Wholesale selling

#### Division 1 Preliminary

#### 653 Application of pt 3

This part applies if—

- (a) fisheries resources are sold by a person (the *seller*) to another person (the *buyer*); and
- (b) the buyer—
  - (i) is a person engaged in the business of selling fisheries resources by wholesale or retail; and
  - (ii) intends to resell any of the fisheries resources for trade or commerce.

#### 654 Meaning of relevant quantity particulars

- (1) The relevant quantity particulars are—
  - (a) for abalone—the weight of the abalone; or
  - (b) for regulated coral reef fin fish that are dead, the weight of the fish in any of the following forms—
    - (i) whole;
    - (ii) gilled and gutted;
    - (iii) filleted;
    - (iv) another form; or
  - (c) for regulated coral reef fin fish that are alive, the number of the fish; or
  - (d) for spanish mackerel, the weight of the spanish mackerel in any of the following forms—
    - (i) whole;
    - (ii) gilled and gutted;

- (iii) filleted;
- (iv) trunked;
- (v) another form; or
- (e) for other fish—the estimated quantity, by weight or number, of the fish.
- (2) For subsection (1)(b) or (c), the weight or number of regulated coral reef fin fish, other than coral trout or redthroat emperor, must be recorded—
  - (a) as a total weight or number for all species of the fish; or
  - (b) as a weight or number for—
    - (i) each individual species of the fish; or
    - (ii) the fish in each group of species of fish mentioned in a part under schedule 5; or
    - (iii) a combination of individual species and groups of species of the fish under subparagraphs (i) and (ii).

#### Division 2 General requirements

### 655 Information requirements for wholesale sale of fisheries resources

- (1) The seller must give to the buyer, and the buyer must obtain from the seller, a docket for the sale in the approved form (a *sale docket*) containing each of the following particulars—
  - (a) the name of the buyer;
  - (b) the buyer's accreditation number under the seafood food safety scheme or, if the buyer is not accredited under the scheme, the address of the buyer;
  - (c) the name of the seller;
  - (d) if the seller is acting under an authority—the number of the authority;

- (e) if the seller cultivated the fisheries resources, or is acting for a person who cultivated the fisheries resources, under a development approval—the number of the approval;
- (f) if paragraphs (d) and (e) do not apply—the address of the seller;
- (g) if the seller is an entity that is incorporated under the *Associations Incorporation Act 1981* and engages in stocking fish—the number of the entity's certificate of incorporation;
- (h) the date of the sale to which the docket relates;
- (i) the relevant quantity particulars for each species of fish sold;
- (j) the estimated total quantity, by weight or number, of all fish sold;
- (k) the form in which the fish are sold.

Examples for paragraph (k)—live, whole, or in fillets

- (2) The seller and buyer comply with subsection (1) if the buyer prepares the sale docket and the seller signs it.
- (3) In this section—

*seafood food safety scheme* means the seafood scheme under the *Food Production (Safety) Act 2000*.

# 656 Additional requirements for wholesale seller of fisheries resources

- (1) The seller must keep a copy of the sale docket for the sale of the fish for 5 years after the day the seller stops possessing the fish.
- (2) If the seller consigns fish to the buyer, the seller must ensure the consignment is accompanied by a copy of the sale docket for the sale of the fish.

## 657 Additional requirements for wholesale buyer of fisheries resources

- (1) The buyer must keep the sale docket for the sale of the fish available for immediate inspection while the buyer possesses the fisheries resources, or part of the fisheries resources, to which the docket relates.
- (2) The buyer must keep a copy of the sale docket for the sale of the fish for 5 years after the day the buyer stops possessing the fish.

#### Part 4 Abalone

#### 658 Information requirements for processing abalone

- (1) This section applies to a person carrying on the business of processing abalone.
- (2) The person must keep a record in the approved form containing the following particulars for the abalone the person processes—
  - (a) the person's full name and usual address;
  - (b) if the person is not the owner of the abalone—the full name and usual address of the owner;
  - (c) the species of abalone processed;
  - (d) the date of processing;
  - (e) the weight of each species of abalone before processing;
  - (f) the weight of each species of abalone after processing;
  - (g) the way the abalone are processed.
- (3) The person must keep the record for 5 years after the day the abalone are processed.
- (4) In this section—

*processing*, abalone, includes doing any of the following to the abalone—

- (a) shelling;
- (b) filleting;
- (c) cooking;
- (d) preserving;
- (e) packing.

#### Part 5 Spanish mackerel

#### Division 1 Importation

#### 659 Definition for div 1

In this division—

the State includes Queensland waters.

### 660 Information requirements—spanish mackerel bought outside the State

- (1) This section applies if a person buys spanish mackerel outside the State and brings the spanish mackerel into the State for trade or commerce.
- (2) The person must keep, in the approved form, a record of the particulars for the spanish mackerel required for a sale docket under section 655.
- (3) The person must keep the record mentioned in subsection (2) from the day the person brings the spanish mackerel into the State until 5 years after the day the person stops possessing the spanish mackerel.

# Information requirements—spanish mackerel taken outside 'SM' fishery area

- (1) This section applies if a person—
  - (a) takes, for trade or commerce, spanish mackerel from Queensland waters other than waters within the fishery area mentioned in section 549; and
  - (b) unloads the spanish mackerel in the State.
- (2) The person must keep, in the approved form, a record of the following information—
  - (a) the date the person took the spanish mackerel; and
  - (b) the number of spanish mackerel taken by the person.
- (3) The person must keep the record mentioned in subsection (2) from immediately before the person unloads the spanish mackerel in the State until 5 years after the day the person stops possessing the spanish mackerel.
- (4) For subsection (1), a person conducting a charter fishing trip does not take spanish mackerel for trade or commerce only because the person takes the fish during the charter fishing trip.

#### Division 2 Commercial carriage

#### 662 Application of div 2

- (1) This division applies if—
  - (a) a person (a *commercial carrier*) is in control of a boat or vehicle; and
  - (b) is using the boat or vehicle to carry spanish mackerel for another person (the *consignor*) for trade or commerce.
- (2) However, this division does not apply if a sale docket accompanies the consignment of spanish mackerel, under section 657(2).

# 663 Information requirements for commercial carriage of spanish mackerel

The commercial carrier must keep a record of the following information in the approved form—

- (a) the name of the consignor;
- (b) the address of the place where the spanish mackerel were collected by the carrier;
- (c) the address of the place where the spanish mackerel are to be delivered by the carrier.

# 664 Additional requirements for commercial carriage of spanish mackerel

The commercial carrier must also ensure that, while the spanish mackerel are on the boat or in the vehicle, the record mentioned in section 663 is—

- (a) kept on the boat or in the vehicle; and
- (b) available for immediate inspection.

#### Division 3 Commercial storage

#### 665 Application of div 3

This division applies if a person (the *warehouse keeper*) stores spanish mackerel at a place for another person (the *consignor*) for trade or commerce.

#### 666 Information requirement for storage of spanish mackerel

The warehouse keeper must keep a written record stating the name of the consignor.

#### 667 Additional requirement for storage of spanish mackerel

Also, the warehouse keeper must ensure that, while the spanish mackerel are stored at the place, the record is—

- (a) kept at the place; and
- (b) available for immediate inspection.

# Part 6 Automated interactive voice response system

#### Division 1 Preliminary

#### 668 Purpose of pt 6

This part—

- (a) provides for the chief executive to establish and operate an automated interactive voice response system; and
- (b) states the requirements and procedures applying to the operation and use of the system.

#### Division 2 The AIVR system

#### 669 Chief executive must establish and operate AIVR system

The chief executive must establish and operate an automated interactive voice response system (the *AIVR system*) for the following transactions—

 (a) a person giving information required to be given, under the Act, to the chief executive by using the AIVR system;

- (b) a person obtaining information required or authorised to be obtained, under the Act, from the chief executive by using the AIVR system;
- (c) a person changing a fisher PIN.

#### 670 Requirements for AIVR system

- (1) The AIVR system must provide for—
  - (a) keeping a record of each transaction carried out by a person using the system; and
  - (b) giving a person using the system to carry out a transaction a number (a *transaction number*) to identify the transaction.
- (2) For subsection (1)(a), a record of a transaction carried out by a person must include—
  - (a) any information entered into the system by the person; and
  - (b) any information given by the system to the person.

### 671 Record kept by AIVR system is evidence of particular information

A record of a transaction kept by the AIVR system is evidence of the information that was entered into, or given by, the system for the transaction.

## 672 Transaction number given by AIVR system is evidence of transaction

A transaction number given by the AIVR system for a transaction is evidence of the transaction.

#### Division 3 Using the AIVR system

#### 673 Requirement to keep record of transaction number

A person using the AIVR system to carry out a transaction must keep a record of the transaction number for the transaction for 6 months after the transaction.

#### 674 Procedure if AIVR system not working properly

- (1) This section applies if—
  - (a) a person (the *user*) is required or permitted under the Act to change a fisher PIN, or give or obtain other information, by using the AIVR system; and
  - (b) the system is not working properly or at all.
- (2) The chief executive must ensure the system transfers the user's telephone call to either of the following (each a *nominated person*)—
  - (a) an officer or employee of the department;
  - (b) a telecommunications service provider for the chief executive appointed by gazette notice.
- (3) If the user is transferred to a nominated person—
  - (a) the nominated person must give the user a transaction number for the transaction; and
  - (b) the chief executive must, within 14 days after the transaction, give the user a written notice stating the following—
    - (i) any information given by the user to the nominated person;
    - (ii) any information given by the nominated person to the user.
- (4) A transaction number given under subsection (3)(a) is taken to have been given by the AIVR system.

- (5) A written notice given under subsection (3)(b) including information mentioned in subsection (3)(b)(i) or (ii) is evidence of that information.
- (6) If the user is transferred to a nominated person and gives information to, or obtains information from, the nominated person, the user is taken to have complied with the requirement under the Act to give or obtain the information by using the AIVR system.

#### Part 7 VMS equipment requirements

#### Division 1 Preliminary

#### 675 Purpose and application of pt 7

- (1) This part provides for the requirements for installation, maintenance and use of VMS equipment (the *VMS* equipment requirements).
- (2) This part applies if VMS equipment is required under this regulation or a management plan to be installed, maintained or used on a boat (the *relevant boat*) identified in a licence in compliance with the VMS equipment requirements.

#### 676 Definitions for pt 7

In this part—

*licence holder*, in relation to a relevant boat, means the person who holds a licence in which the boat is identified.

*prescribed way*, for giving a notice to the chief executive, means giving the notice in any of the following ways—

(a) telephoning a telecommunications service provider for the chief executive appointed by gazette notice; or

- (b) using an internet system established by the chief executive for the purpose; or
- (c) using VMS equipment in a way that ensures—
  - (i) the notice is given to, and received by, the chief executive instantaneously; and
  - (ii) the chief executive can readily access the information in the notice.

# Division 2 Requirements about installation, maintenance and use

#### 677 Installation of VMS equipment

A licence holder must ensure, for installing VMS equipment on the relevant boat, that—

- (a) the VMS equipment has been approved by the chief executive; and
- (b) the person installing the VMS equipment is approved by the chief executive; and
- (c) the VMS equipment is installed on the relevant boat in accordance with the document called 'VMS Installation and Maintenance Standards', published by the department.

Note—

The document called 'VMS Installation and Maintenance Standards' may be inspected at the department's head office and is available for inspection on the department's website.

#### 678 Nominating an alternative way of communication

(1) The licence holder must, no later than after the VMS equipment is installed on the relevant boat, give a written notice (a *boat communication notice*) to the chief executive.

- (2) The boat communication notice must state an alternative way (an *alternative way of communication*) in which the chief executive or an inspector may communicate with the person in control of the boat whenever that person is on the boat.
- (3) The alternative way of communication—
  - (a) must not involve the use of VMS equipment; and
  - (b) must allow a communication to be received on the boat instantaneously after it is sent by the chief executive or inspector.

Examples of alternative ways of communication—

a facsimile, mobile phone, radiophone or satellite phone

- (4) More than 1 alternative way of communication may be stated in a boat communication notice.
- (5) The licence holder may change an alternative way of communication stated in a boat communication notice by giving the chief executive a written notice stating another way (a *changed way*) of communication.
- (6) However, if the licence holder gives a notice under subsection (5), the changed way of communication must not be used until the chief executive has advised the holder that the chief executive has received the notice.

#### 679 Using and maintaining VMS equipment

- (1) This section applies to each of the following—
  - (a) the licence holder;
  - (b) a person in control of the relevant boat.
- (2) The licence holder or the person in control must ensure the VMS equipment installed on the boat is used in a way that allows the boat to be detected by VMS at all times and wherever the boat is located.

- (3) For subsection (2), a boat is *detected by VMS* at a place if a signal has come from the VMS equipment on the boat at the place.
- (4) The licence holder or the person in control must also ensure the VMS equipment installed on the boat is maintained in a condition that allows it to perform the functions of VMS equipment.

#### 680 Modifying or replacing VMS equipment

- (1) The chief executive may, by written notice, require the licence holder to modify or replace the VMS equipment installed on the relevant boat.
- (2) The notice must—
  - (a) identify the licence holder, the licence and the boat; and
  - (b) state the required modification or replacement; and
  - (c) state a reasonable period of at least 3 months for the licence holder to comply with the notice; and
  - (d) be accompanied by, or include, an information notice about the decision to make the requirement.
- (3) The licence holder must, within the stated period, make the required modification or replacement.

# Division 3 Requirements if VMS equipment malfunctions

#### 681 Application of div 3

This division applies if the VMS equipment installed on the relevant boat malfunctions.

#### 682 Requirement to give notice of malfunction

- (1) The person in control of the relevant boat must, immediately after the person becomes aware of the malfunction, give the chief executive a notice about the malfunction, unless the person has a reasonable excuse.
- (2) The notice must be given to the chief executive in a prescribed way.
- (3) A person is taken to be aware of the malfunction if the person receives a notice from the chief executive or an inspector that the equipment is malfunctioning.
- (4) A notice under subsection (3) may be given—
  - (a) orally in person; or
  - (b) by an alternative way of communication stated in the boat communication notice given by the licence holder for the relevant boat.

#### 683 Manual reporting requirement

- (1) The person in control of the boat must give a notice about the boat's position and operation to the chief executive by telephone, facsimile, email or another form of instantaneous electronic communication at intervals that, in all the circumstances, reasonably substitutes for the use of VMS equipment.
- (2) The requirement under subsection (1) continues to apply until the requirements for the boat under section 679 are complied with.

#### 683A Further obligations for VMS malfunction

- (1) This section does not apply to a boat that is being used under a licence for the east coast trawl fishery.
- (2) The person in control of the relevant boat must cause the boat to travel to a defined port area within—

- (a) 5 days; or
- (b) if the chief executive allows a longer period—the longer period.
- (3) The chief executive may tell the person the longer period—
  - (a) orally in person; or
  - (b) by an alternative way of communication stated in the boat communication notice given by the licence holder for the relevant boat.
- (4) If the VMS equipment stops malfunctioning, the requirement under subsection (2)—
  - (a) stops applying; but
  - (b) resumes if the chief executive or an inspector gives the person in control of the relevant boat a notice that the requirements must be complied with.
- (5) The notice may be given—
  - (a) orally in person; or
  - (b) by an alternative way of communication stated in the boat communication notice given by the licence holder for the relevant boat.
- (6) When the relevant boat reaches the defined port area, the person in control of the boat must ensure the boat does not return to sea unless a person approved by the chief executive under section 677(b) gives the chief executive or an inspector notice that the VMS equipment installed on the boat is in a condition that allows it to perform the functions of VMS equipment.

# Division 4 Limited exemption from maintenance and use requirements

#### 684 Application of div 4

This division applies if a relevant boat will not be used for fishing in a period for any of the following reasons (each a *prescribed reason*)—

- (a) the VMS equipment on the boat will be disconnected from its power source because of maintenance;
- (b) the VMS equipment on the boat will be disconnected from its power source and the boat will not be moving;
- (c) the boat will be in dry dock or on a slip during the period;
- (d) the boat will be in waters outside Queensland waters;
- (e) if the boat is identified in a licence allowing its use under the East Coast Trawl Plan—there will be no trawl nets on the boat:
- (f) if the boat is not identified in a licence allowing its use under the East Coast Trawl Plan—the boat will be incapable of being used for fishing, other than because of a matter mentioned in paragraphs (a), (c) and (d).

#### 685 VMS Exemption notice

- (1) The licence holder or the person in control of the boat may give the chief executive a notice (a *VMS exemption notice*) stating—
  - (a) the period (the *VMS exemption period*) for which the boat will not be used for fishing; and
  - (b) the prescribed reason for which the boat will not be used during the period; and
  - (c) if the notice is given for the reason mentioned in section 684(a)—the maintenance required.

- (2) The VMS exemption notice must be given—
  - (a) in a prescribed way; and
  - (b) before the VMS exemption period under the notice starts.
- (3) If a VMS exemption notice is given for the reason mentioned in section 684(a), the VMS exemption period under the notice must not be more than 6 hours, regardless of the period stated in the notice.
- (3A) If a VMS exemption notice is given for the reason mentioned in section 684(b), the notice must state the location of the boat during the exemption period and the VMS exemption period under the licence must not be more than 4 weeks, regardless of the period stated in the notice.
  - (4) If a VMS exemption notice is given under this section, section 679 does not apply during the VMS exemption period but only if the relevant boat is not used for fishing for the prescribed reason stated in the notice at any time during the period.

#### 686 Withdrawal notice

- (1) If a licence holder or person in control of a relevant boat has given a VMS exemption notice, the licence holder or the person may, during the VMS exemption period, give a notice (a *withdrawal notice*) to the chief executive to withdraw the exemption notice.
- (2) A withdrawal notice must be given in a prescribed way.
- (3) If a withdrawal notice is given under this section, the licence holder or person in control of the relevant boat—
  - (a) may use the boat for fishing; and
  - (b) must comply with section 679.

# Part 8 Guidelines for giving information or notices

#### 687 Chief executive may make guidelines

The chief executive may make guidelines about giving information or a notice to the chief executive that is authorised or required under this regulation or a management plan.

#### 688 Effect of guidelines

- (1) If the chief executive makes guidelines about giving information or a notice authorised or required under this regulation or a management plan, a person may give the information or notice as authorised or required under the regulation or management plan by complying with the guidelines.
- (2) However, subsection (1) does not limit the person giving the information or notice by complying with another provision of this regulation or the management plan.

#### 689 Notification

- (1) As soon as practicable after making guidelines under section 687, the chief executive must notify the guidelines in the gazette.
- (2) The Minister must, within 14 sitting days after the gazettal, table the guidelines in the Legislative Assembly as if they were subordinate legislation.
- (3) The *Statutory Instruments Act 1992*, part 6, must be complied with in relation to the guidelines as if the guidelines were subordinate legislation.

#### 690 Inspection

The chief executive must ensure a copy of guidelines made and notified under this part is available for inspection, free of charge, by members of the public at the department's head office during office hours on business days.

Editor's note—

On the notification day, the department's head office was at 80 Ann Street, Brisbane.

#### 691 Admissibility of guidelines in proceedings

- (1) Guidelines made and notified under this part are admissible in a proceeding relating to contravention of a requirement under the Act to give information to, or obtain information from, the chief executive.
- (2) However, the guidelines are not admissible in evidence against a person unless the guidelines were gazetted and tabled in the Legislative Assembly before the act or omission that is alleged to form the contravention.

# Chapter 15 Other matters relating to fisheries management

Part 1 Enforcement

Division 1 Inspectors

#### 692 Persons who may be appointed inspectors

For section 140(1)(d) of the Act, the following persons may be appointed inspectors under the Act—

- (a) an employee of a local government;
- (b) a person with relevant knowledge of fisheries resources or fish habitat in a particular area;

Example for paragraph (b)—

- a member of an entity engaged in stocking fish
- (c) a person appointed to enforce fisheries legislation, other than the Act.

# Division 2 Matters prescribed for seizure of fisheries resources

### 693 Declared fisheries resources for seizure in a heap—Act, s 154

Fish of a species of regulated fish are declared to be fisheries resources to which section 154 of the Act applies.

# Threshold percentage for declared fisheries resources—Act, s 154

The threshold percentage prescribed for declared fisheries resources under section 154 of the Act is—

- (a) generally—5%; or
- (b) if schedule 2 prescribes a threshold percentage for a particular species of fish—that threshold percentage.

#### 695 Forfeiture offences—Act, s 154

The offences under sections 77 and 78 of the Act are declared to be forfeiture offences to which section 154 of the Act applies.

#### Division 3 Evidentiary matters

## 696 Prescribed matters and equipment for certificates—Act, s 184

- (1) For section 184(4)(g) of the Act, the following matters are prescribed—
  - (a) stated information, or a stated summary of information, from a document given to the chief executive under chapter 14, parts 2 to 5;
  - (b) stated information, or a stated summary of information from a document given to the former Authority.
- (2) For section 184(5) of the Act, the following equipment is prescribed as equipment for retrieving data sent from the VMS equipment for a stated boat—
  - (a) equipment that locates a signal coming from the VMS equipment for the stated boat;
  - (b) equipment that records and stores data received from the VMS equipment in a computer (a *retrieval computer*), including the retrieval computer;
  - (c) equipment that enables the data from the VMS equipment stored in the retrieval computer to be retrieved from the computer for subsequent reference;
  - (d) other equipment that is used in connection with equipment mentioned in paragraphs (a) to (c) or otherwise as part of a system for monitoring the position and operation of the stated boat.

# Part 2 Chief executive's functions and powers

# Division 1 Agreements or arrangements about fisheries resources

# 697 Prescribed entity for entering into agreements or arrangements—Act, s 20A

The Great Barrier Reef Marine Park Authority established under the *Great Barrier Reef Marine Park Act 1975* (Cwlth), section 6, is prescribed for section 20A(1)(g) of the Act.

# Division 2 Delegation of functions of chief executive

#### 698 Delegation of functions or powers to a prescribed entity

- (1) This section applies if a function or power is delegated under section 21(1)(a) of the Act to a prescribed entity mentioned in this division.
- (2) The delegate must have the qualifications, experience or standing appropriate to perform the function or exercise the power.
- (3) If the delegation permits subdelegation of the function or power and the delegate subdelegates the function or power, the subdelegate must have the qualifications, experience or standing appropriate to exercise the function or power.

# 699 Prescribed entity for delegating power under s 20A(1)(h) of the Act—Act, s 21

(1) For section 21(1)(a) of the Act, the chief executive may delegate the chief executive's power under section 20A(1)(h)

of the Act to the QRAA established under the Rural and Regional Adjustment Act 1994.

Note-

Section 20A(1)(h) of the Act provides for a power to formulate and operate arrangements (including funding) for adjusting the use of fisheries resources, including, for example, by adjusting the number of authorities for a fishery.

(2) QRAA may subdelegate the power to an employee, member or officer of QRAA.

## 700 Prescribed entities for delegating power to issue stocked impoundment permits—Act, s 21

- (1) Subsection (2) prescribes, for section 21(1)(a) of the Act, entities to whom the chief executive may delegate the chief executive's power, under section 204(c), to issue a permit to take freshwater fish from a stocked impoundment by using a fishing line or a set line.
- (2) Each of the following are prescribed entities—
  - (a) a government entity under the *Public Service Act* 2008;
  - (b) a body corporate that carries on a business or provides a service relating to fishing, whether or not for trade or commerce;
  - (c) an association incorporated under the *Associations Incorporation Act 1981*, if at least some of the members of the association are involved in fishing;
  - (d) a person who owns or manages—
    - (i) a bait or tackle shop, kiosk, service station or other retail business; or
    - (ii) a tourist information centre; or
    - (iii) a business that involves conducting charter fishing trips;

- (e) a person who is an accommodation provider under the *Traveller Accommodation Providers (Liability) Act* 2001.
- (3) A prescribed entity to whom the power mentioned in subsection (1) is delegated may subdelegate the power to an employee, member or officer of the entity.

#### Part 3 Codes for IDAS

#### 701 Purpose of pt 3

This part declares, under section 22(2) of the Act, the codes for IDAS for fisheries development that is self-assessable development.

#### 702 Codes for building work in declared fish habitat area

Each of the following documents, prepared and held by the chief executive, is a code for IDAS for self-assessable development mentioned in the Planning Regulation, schedule 3, part 2, table 1, item 3—

- (a) the document called 'Code for self-assessable development—Maintenance works on existing lawful structures (other than powerlines and on-farm drains) in a declared fish habitat area or involving the removal, destruction or damage of marine plants';
- (b) the document called 'Code for self-assessable development—Maintenance works on powerlines and associated powerline infrastructure in a declared fish habitat area or involving the removal, destruction or damage of marine plants';
- (c) the document called 'Code for self-assessable development—Works for educational, research or monitoring purposes in a declared fish habitat area or

involving the removal, destruction or damage of marine plants';

(d) the minor impact works code.

# 703 Code for material change of use of premises for aquaculture

The document called 'Code for self-assessable development—Low impact aquaculture', prepared and held by the chief executive, is a code for IDAS for self-assessable development mentioned in the Planning Regulation, schedule 3, part 2, table 2, item 1.

# 704 Codes for operational work for constructing or raising a waterway barrier works

Each of the following documents, prepared and held by the chief executive, is a code for IDAS for self-assessable development mentioned in the Planning Regulation, schedule 3, part 2, table 4, item 2—

- (a) the document called 'Code for self-assessable development—Minor waterway barrier works';
- (b) the document called 'Code for self-assessable development—Temporary waterway barrier works';
- (c) the document called 'Code for self-assessable development—Regularly constructed temporary waterway barrier works'.

## 705 Codes for operational work completely or partly within a declared fish habitat area

Each of the following documents, prepared and held by the chief executive, is a code for IDAS for self-assessable development mentioned in the Planning Regulation, schedule 3, part 2, table 4, item 3—

- (a) the document called 'Code for self-assessable development—Works for educational, research or monitoring purposes in a declared fish habitat area or involving the removal, destruction or damage of marine plants';
- (b) the document called 'Code for self-assessable development—Maintenance works on existing lawful structures (other than powerlines and on-farm drains) in a declared fish habitat area or involving the removal, destruction or damage of marine plants';
- (c) the document called 'Code for self-assessable development—Maintenance works on powerlines and associated powerline infrastructure in a declared fish habitat area or involving the removal, destruction or damage of marine plants';
- (d) the minor impact works code.

# 706 Codes for operational work that is the removal, destruction or damage of marine plants

Each of the following documents, prepared and held by the chief executive, is a code for IDAS for self-assessable development mentioned in the Planning Regulation, schedule 3, part 2, table 4, item 4—

- (a) the document called 'Code for self-assessable development—Removal of dead marine wood from unallocated State land for trade or commerce';
- (b) the document called 'Code for self-assessable development—Works for educational, research or monitoring purposes in a declared fish habitat area or involving the removal, destruction or damage of marine plants';
- (c) the document called 'Code for self-assessable development—On-farm drain maintenance works involving the removal, destruction or damage of marine plants';

- (d) the document called 'Code for self-assessable development—Maintenance works on existing lawful structures (other than powerlines and on-farm drains) in a declared fish habitat area or involving the removal, destruction or damage of marine plants';
- (e) the document called 'Code for self-assessable development—Maintenance works on powerlines and associated powerline infrastructure in a declared fish habitat area or involving the removal, destruction or damage of marine plants';
- (f) the document called 'Code for self-assessable development—Temporary waterway barrier works';
- (g) the document called 'Code for self-assessable development—Regularly constructed temporary waterway barrier works';
- (h) the minor impact works code.

#### 707 Codes available for inspection

- (1) A document mentioned in this part is—
  - (a) available for inspection by the public during office hours on business days at the department's head office; and
  - (b) published on the department's website.
- (2) Also, a person may obtain a copy of the document, free of charge, from the department's head office.

Editor's note—

On the notification day, the department's head office was at 80 Ann Street, Brisbane.

#### Part 4 Fees and allowances

#### Division 1 Development fees

#### 708 Fees relating to development under Planning Act

Subject to sections 709 and 710, schedule 8 states the following fees—

- (a) the fees payable for a resource allocation authority;
- (b) the fees payable for a fish movement exemption notice;
- (c) the fees payable to the chief executive in relation to the chief executive's functions, under the Planning Act, as an assessment manager or a concurrence agency.

#### 709 What is the relevant assessment fee

- (1) For schedule 8, the *relevant assessment fee* for an assessment of an application is, for an application requiring—
  - (a) a level 1 assessment—\$472.90; or
  - (b) a level 2 assessment—\$1456.60; or
  - (c) a level 3 assessment—\$2791.85; or
  - (d) a level 4 assessment—\$5704.10; or
  - (e) a level 5 assessment—\$14200.30.
- (2) For subsection (1), an application requires a level 1, 2, 3, 4 or 5 assessment if the chief executive considers the application will reasonably require the relevant level of assessment having regard to each of the following—
  - (a) the number of hours, and number of persons, that will be involved in assessing the application;
  - (b) the complexity of assessing the development or activity the subject of the application against the Act;

- (c) the number of site inspections that will be required for assessing the application;
- (d) whether an environmental impact statement has been, or is required under an Act to be, prepared for the development or activity the subject of the application.
- (3) In this section—

application includes a request.

# 710 Applicable fee if application relates to more than 1 development

If a development application is for more than 1 development mentioned in schedule 8, the fee for the assessment of the application is the higher of the applicable fees stated in the schedule for the developments.

Example—

A development application is for both of the following—

- (a) a material change of use of premises for aquaculture (*development I*) for which the relevant assessment fee is the fee for a level 5 assessment;
- (b) operational work that is the removal, destruction or damage of marine plants (*development 2*) for which the relevant assessment fee is the fee for a level 3 assessment.

On the notification day, the fee payable for assessment of a development application for development 1 would be \$13786.70 and for development 2 would be \$2710.55. The fee payable for assessment of the development application is therefore \$13786.70.

#### Division 2 Other fees

#### 711 Other fees payable under the Act

- (1) The fees payable under the Act, other than the fees payable under division 1 are stated in schedule 9.
- (2) Each of the fees stated in schedule 9, tables 1 to 3—

- (a) is the annual fee for an authority, fishery symbol or quota authority stated in the table for the financial year stated in the column heading under which the fee is stated; and
- (b) is payable in arrears at the end of each half of the relevant financial year.
- (3) If schedule 9, tables 1 to 3 state a fee for an authority, the fee is payable by the holder of the authority.
- (4) If schedule 9, table 1 or 2 states a fee for a fishery symbol—
  - (a) the fee is for each fishery symbol of that type written on a licence; and
  - (b) the amount of the fee is—
    - (i) if the schedule states a unit or an area for the fishery symbol—the amount stated for each of the units or areas; or
    - (ii) otherwise—the amount stated for the symbol; and
  - (c) the fee is payable by the holder of the licence; and
  - (d) the fee is payable in addition to any registration fee for the licence stated in the table.
- (5) If schedule 9, table 1 or 2 states a fee for a quota authority, the fee is for each unit of the quota authority held by the holder of the authority.
- (6) If a fee stated in schedule 9, table 1 to 3 is not paid as required under subsection (4), the amount of the fee becomes a debt payable to the State.
- (7) If, under schedule 9, a fee for a matter is stated to be at reasonable cost, but no more than actual cost—
  - (a) the chief executive must decide the amount the chief executive considers is the likely reasonable cost for the matter; and
  - (b) if the actual cost of deciding the matter or doing the thing to which the fee relates is less than the fee paid,

the chief executive must refund to the person who pays the fee the difference between the fee paid and the actual cost.

#### (8) In this section—

*holder*, of a licence or other authority, does not include a person who holds the licence or other authority because of a temporary transfer.

#### 712 Chief executive may waive or refund a fee

- (1) This section applies for waiving or refunding fees stated in schedule 8, part 1 or schedule 9.
- (2) The chief executive may—
  - (a) waive the payment of a fee for a person; or
  - (b) refund the whole, or a part of, a fee paid by a person.

#### Examples—

- 1 The chief executive may refund part of a fee for assessing an application for an authority if the application is withdrawn before the chief executive decides the application.
- 2 The chief executive may refund part of a fee for an authority if the authority is surrendered before its expiry.

# Chapter 16 Repeal and transitional provisions

#### Part 1 Repeal provision

#### 714 Repeal

The Fisheries Regulation 1995, SL No. 325 is repealed.

#### Part 2 Transitional provisions

# Division 1 Transitional provisions for original regulation

#### Subdivision 1 Definitions

#### 715 Definitions for div 1

In this division—

commencement means 1 April 2008.

*former schedule 5B* means the repealed regulation, schedule 5B, as in force immediately before the schedule expired.

Editor's note—

Schedule 5B of the repealed regulation expired 11 September 2006. For the text of the schedule immediately before its expiry, see reprint 8B of the repealed regulation.

repealed regulation means the repealed Fisheries Regulation 1995.

#### Subdivision 2 General transitional provisions

#### 716 References to repealed regulation

In a document, a reference to a particular provision (the *old provision*) of the repealed regulation is, if the context permits, taken to be a reference to any provision of this regulation that corresponds, or substantially corresponds, to the old provision.

#### 717 References to former scientific names for species of fish

(1) This section applies if—

- (a) the scientific name for a species of fish stated in schedule 5 (the *current scientific name*) is different from the scientific name for the species of fish under schedule 16A of the repealed regulation (the *former scientific name*); or
- (b) the scientific name for a species of fish stated in schedule 6 (also the *current scientific name*) is different from the scientific name for the species of fish under schedule 16 of the repealed regulation (also the *former scientific name*).
- (2) A reference in a document to the former scientific name for the species of fish may, if the context permits, be taken to be a reference to the current scientific name for the species of fish.
- (3) In this section—

  species includes another taxonomic grouping.

#### **Subdivision 3** Authorities

#### 718 Authorities continue

- (1) This section applies to an authority prescribed under the repealed regulation and in force immediately before the commencement.
- (2) The authority is taken to be an authority of the same type under this regulation.

#### 719 Nominees under particular authorities continue

- (1) This section applies if a person—
  - (a) was nominated under a provision of schedule 15 of the repealed regulation as a nominee for acting under an authority in a commercial fishery mentioned in that schedule; and

- (b) the person was a nominee for acting under the authority in the fishery immediately before the commencement.
- (2) On the commencement, the person is taken to have been nominated for acting under the authority in the commercial fishery under the relevant fishery provision relating to the authority.

#### 720 Licences for boats longer than permitted length

- (1) Despite section 254, the chief executive may issue a licence with a fishery symbol on it allowing the use in a commercial fishery of a boat that is longer than the length permitted under a fishery provision about the fishery if—
  - (a) the boat is a replacement for a boat identified in another licence; and
  - (b) the other licence—
    - (i) was in force immediately before 1 December 1995; and
    - (ii) has the fishery symbol on it.

Editor's note—

section 254 (Restriction on writing fishery symbols on licences allowing the use of boats of particular lengths in commercial fisheries)

(2) This section stops applying on 1 July 2010.

# Subdivision 4 Particular fees

# 721 Fees payable for fishery symbols and authorities for 2007–2008 financial year

- (1) This section applies to the fees stated in the repealed regulation, schedule 10, table 1, under the column headed '2007–2008 financial year'.
- (2) Despite the repeal of the repealed regulation, the following provisions of that regulation continue to apply for the

payment of the fees as if the repealed regulation had not been repealed—

- (a) section 112;
- (b) schedule 10, table 1, column headed '2007–2008 financial year'.

### Subdivision 5 SM units

### 722 Saving of operation of pt 13, div 3 of repealed regulation

The repealed regulation, part 13, division 3—

- (a) is a law to which the *Acts Interpretation Act 1954*, section 20A applies; and
- (b) continues to apply to the things mentioned in it as if it had not been repealed.

Editor's note—

part 13 (Transitional and savings provisions), division 3 (Savings provisions for former schedule 5B) of the repealed regulation

#### 723 SM units continue

- (1) This section applies if—
  - (a) before the commencement, an SM unit was issued under former schedule 5B, part 3 or the part as applied under part 13, division 3, of the repealed regulation; and
  - (b) the SM unit was in force immediately before the commencement.
- (2) This section also applies if, on or after the commencement, an SM unit is issued under former schedule 5B, part 3, as applied under part 13, division 3, of the repealed regulation.
- (3) The SM unit is continued as an SM unit under this regulation.

- (1) This section applies if—
  - (a) before the commencement, an SM unit certificate was—
    - (i) issued under former schedule 5B, section 49(8), or the provision as applied under section 124(2) of the repealed regulation; or
    - (ii) issued under section 25I of the repealed regulation; or
    - (iii) issued under a provision mentioned in subparagraph (i) or (ii) and replaced under section 71 of the Act or changed or replaced under section 25O of the repealed regulation; and
  - (b) the certificate was in force immediately before the commencement.
- (2) This section also applies if, on or after the commencement, an SM unit certificate is issued under former schedule 5B, section 49(8) as applied under section 124(2) of the repealed regulation.
- (3) The SM unit certificate is an SM unit certificate under this regulation.

#### 725 Fisher PINs for SM units continue

- (1) This section applies if—
  - (a) before the commencement, a fisher PIN was—
    - (i) issued for SM units under section 25QA(2) of the repealed regulation or former schedule 5B, section 49A(2) or that provision as applied under part 13, division 3 of the repealed regulation; or
    - (ii) changed under section 25V of the repealed regulation; and

- (b) the fisher PIN as issued or changed was the fisher PIN for the SM units immediately before the commencement.
- (2) This section also applies if, on or after the commencement, a fisher PIN is issued for SM units under former schedule 5B, section 49(8)(a)(ii) as applied under part 13, division 3 of the repealed regulation.
- (3) The fisher PIN is the fisher PIN for the SM units under this regulation.

#### 726 Unit PINs for SM units continue

- (1) This section applies if—
  - (a) before the commencement, a unit PIN was—
    - (i) issued for SM units under former schedule 5B, section 49(8)(a)(ii) or that provision as applied under part 13, division 3 of the repealed regulation; or
    - (ii) changed under section 25U of the repealed regulation; and
  - (b) the unit PIN as issued or changed was the unit PIN for the SM units immediately before the commencement.
- (2) This section also applies if, on or after the commencement, a unit PIN is issued for SM units under former schedule 5B, section 49(8)(a)(ii) as applied under part 13, division 3 of the repealed regulation.
- (3) The unit PIN is the unit PIN for the SM units under this regulation.

### 727 Declaration of SM unit entitlement for 2009–2010 SM year

(1) To remove any doubt, it is declared that the entitlement under an SM unit was 1kg (whole weight) spanish mackerel for the SM year from 1 July 2009 to 30 June 2010 (the **2009–2010 SM year**).

- (2) Also, to remove any doubt, it is declared that, despite former section 727—
  - (a) the entitlement of an SM unit for the 2009–2010 SM year is taken never to have been required to be worked out otherwise than under subsection (1); and
  - (b) the chief executive is taken never to have been required to give an SM unit holder a written notice about the entitlement of an SM unit for the 2009–2010 SM year worked out otherwise than under subsection (1).
- (3) In this section—

former section 727 means section 727 as it was in force before 1 July 2010.

Editor's note—

former section 727 (Reduction in entitlement of SM units)

# Division 2 Transitional provisions for the Fisheries Amendment Regulation (No. 5) 2008

# Subdivision 1 Movement of fishery symbols from affected licences

#### 728 Definitions for sdiv 1

In this subdivision—

affected licence means a licence on which is written—

- (a) the fishery symbol 'N1'; and
- (b) a relevant fishery symbol.

licence means a commercial fishing boat licence.

*relevant fishery symbol* means the fishery symbol 'K1', 'K2', 'K3', 'K4', 'K5', 'K6', 'K7', 'K8' or 'N2'.

**remaining fishery symbol** means a fishery symbol that is neither the fishery symbol 'N1' nor a relevant fishery symbol.

# 729 Temporary restriction on moving 'N1' fishery symbol from affected licence

- (1) The fishery symbol 'N1' can not be moved from an affected licence to a licence on which is written a remaining fishery symbol.
- (2) However, subsection (1) does not prevent the movement of the fishery symbol 'N1' to a licence on which a remaining fishery symbol is written if a relevant fishery symbol is also written on the licence.
- (3) This section stops applying on 2 July 2009.

# 730 Temporary restriction on moving relevant fishery symbol from affected licence

- (1) A relevant fishery symbol can not be moved from an affected licence to a licence on which is written—
  - (a) a relevant fishery symbol; or
  - (b) a remaining fishery symbol.
- (2) However, subsection (1)(b) does not prevent the movement of a relevant fishery symbol to a licence on which a remaining symbol is written if the fishery symbol 'N1' is also written on the licence.
- (3) This section stops applying on 2 July 2009.

# 731 Combined movement of 'N1' with relevant fishery symbol not prevented

- (1) Sections 729 and 730 do not prevent the movement of the 'N1' fishery symbol with a relevant fishery symbol from an affected licence to a licence on which—
  - (a) a remaining fishery symbol is written; and

- (b) a relevant fishery symbol is not written.
- (2) This section applies despite sections 729 and 730.

### 732 Undecided relevant movement application

- (1) This section applies if—
  - (a) a relevant movement application was made before the commencement of this section; and
  - (b) the application has not been decided.
- (2) Sections 729 and 730 do not apply for deciding the application.
- (3) In this section—

*relevant movement application* means a fishery symbol movement application to which, other than for this section, section 729 or 730 would apply.

# 733 Removal of 'N1' fishery symbol from affected licence

- (1) The fishery symbol 'N1' is taken to have been removed from each affected licence.
- (2) This section stops applying on 2 July 2009.

# Subdivision 2 Fees for fishery symbols 'N5' and 'N7'

# Fees continue to be payable for 'N5' and 'N7' fishery symbols for 2008–2009 financial year

- (1) This section applies to a licence on which the fishery symbol 'N5' or 'N7' was written immediately before the commencement of this section.
- (2) The relevant former fee provisions of the pre-amended regulation continue to apply for paying the fee for the fishery

symbol on the licence for the 2008-2009 financial year as if the pre-amended regulation had not been amended.

#### (3) In this section—

*pre-amended regulation* means this regulation as it was in force immediately before the commencement of this section.

relevant former fee provisions means schedule 9, table 1, under the heading 'Commercial line fisheries', entries for items 11 or 13, under the column headed '2008–2009 financial year'.

# Division 3 Transitional provisions for Primary Industries and Fisheries Legislation Amendment Regulation (No. 1) 2009

### 735 Applications for buyer licence

- (1) Despite section 205(a), the chief executive may not issue a buyer licence after the commencement of this section.
- (2) Subsections (3) and (4) apply to an application for the issue of a buyer licence if—
  - (a) the application was made before the commencement of this section; and
  - (b) the application has not been decided on the commencement.
- (3) The application is taken to have lapsed.
- (4) The chief executive must refund the fee accompanying the application.

# 736 Buyer licence fees for accreditation holders under seafood food safety scheme

(1) This section applies to the holder of a buyer licence if the holder is granted an accreditation under the seafood food safety scheme before 1 January 2010.

- (2) If the accreditation is granted between the commencement of this section and 30 September 2009, the fee under schedule 9, table 3, is not payable for the buyer licence by the holder for the period from the commencement to 31 December 2009.
- (3) If the accreditation is granted between 1 October 2009 and 31 December 2009, the fee under schedule 9, table 3, is not payable for the buyer licence by the holder for the period from 1 October 2009 to 31 December 2009.
- (4) From the day the accreditation is granted, the buyer licence is taken to be no longer in force.
- (5) In this section—

accreditation means an accreditation granted under the *Food Production (Safety) Act 2000*, part 5.

**seafood food safety scheme** means the seafood food safety scheme under the *Food Production (Safety) Act 2000.* 

# Division 4 Transitional provisions for Fisheries and Other Legislation Amendment and Repeal Regulation (No. 1) 2010

# **Subdivision 1** Preliminary

#### 737 Definitions for div 4

In this division—

*commencement* means the commencement of this section.

**repealed** freshwater plan means the repealed Fisheries (Freshwater) Management Plan 1999.

repealed spanner crab plan means the repealed Fisheries (Spanner Crab) Management Plan 1999.

# Subdivision 2 Stocked impoundment permits

### 738 Stocked impoundment permits continue

- (1) This section applies if—
  - (a) before the commencement, a stocked impoundment permit was issued under section 44 of the repealed freshwater plan; and
  - (b) the permit was in force immediately before the commencement.
- (2) The permit is continued as a stocked impoundment permit under this regulation until the end of the term stated in it, unless it is sooner cancelled or suspended.
- (3) A reference in this regulation to a stocked impoundment permit is taken to include a reference to a stocked impoundment permit continued under this section.

# 739 Undecided applications for stocked impoundment permits

- (1) This section applies if, before the commencement—
  - (a) a person applied for the issue of a stocked impoundment permit under the repealed freshwater plan; and
  - (b) the application was not decided.
- (2) The application is taken to be an application for the issue of a stocked impoundment permit under this regulation.

# 740 References to repealed provision in particular documents

A reference to section 44 of the repealed freshwater plan in a stocked impoundment permit or stocked impoundment permit book is taken, if the context permits, to be a reference to section 204(c) of this regulation.

# Subdivision 3 Licences for eel fishery

#### 741 Licences continue

- (1) This section applies to a commercial harvest fishery licence on which is written the fishery symbol 'E' that was in force immediately before the commencement.
- (2) The licence is taken to be a licence of the same type under this regulation.

### 742 Approved nominees under eel licences continue

- (1) This section applies if immediately before the commencement the person was an approved nominee of the holder of an eel licence for a period under section 47A of the repealed freshwater plan.
- (2) On the commencement, the approval is continued under section 310F until the end of the period for which it was granted, unless it is sooner cancelled.

### 743 Undecided applications for approval of nominee

- (1) This section applies if, before the commencement—
  - (a) an eel licence holder applied under section 47A of the repealed freshwater plan for someone else to be the holder's approved nominee under the repealed freshwater plan; and
  - (b) the application was not decided.
- (2) The application is taken to be an application for the approval of the nominee under section 310F.

# 744 Refused applications for approval of nominee

(1) This section applies if, before the commencement—

- (a) an eel licence holder applied under section 47A of the repealed freshwater plan for someone else to be the holder's approved nominee under the plan; and
- (b) the chief executive decided to refuse the application under section 47A(4) of the plan; and
- (c) either—
  - (i) the period in which the licence holder may appeal against the decision has not expired; or
  - (ii) the licence holder started an appeal and the appeal has not been decided.
- (2) The decision to refuse the application is taken to be a decision under section 310F(4).

# Subdivision 4 Licences for commercial spanner crab fisheries

#### 745 Licences continue

- (1) This section applies to a commercial fishing boat licence—
  - (a) that was in force immediately before the commencement; and
  - (b) on which the fishery symbol 'C2' or 'C3' is written.
- (2) The licence is taken to be a licence of the same type under this regulation.

# Subdivision 5 ITQ units

#### 746 ITQ units continue

(1) This section applies if—

- (a) before the commencement, an ITQ unit was issued under part 10, division 1 of the repealed spanner crab plan; and
- (b) the unit was in force immediately before the commencement.
- (2) The ITQ unit is continued as an ITQ unit under this regulation.

#### 747 ITQ unit certificates continue

- (1) This section applies if—
  - (a) before the commencement, an ITQ unit certificate was—
    - (i) issued under section 30 of the repealed spanner crab plan; or
    - (ii) issued under section 30 of the plan and either—
      - (A) changed or replaced under section 31 of the plan; or
      - (B) replaced under section 71 of the Act; and
  - (b) the certificate was in force immediately before the commencement.
- (2) The ITQ unit certificate is an ITQ unit certificate under this regulation.

# Schedule 1 Regulated waters

section 27

# Part 1 Waters named by reference to particular fish

1	2	3
Name of regulated waters	Description of regulated waters	Regulating provisions for the waters in chapter 2
Australian bass waters	waters within the limits of the State, other than the following waters or waters upstream of the following waters—  Baroon Pocket Dam  Bjelke-Petersen Dam  Boondooma Dam  Borumba Dam  Cania Dam  Claude Wharton Weir  Cressbrook Dam  Fred Haigh Dam (Lake Monduran)  Gordonbrook Dam  Hinze Dam  Isis Balancing Storage (Lake Gregory)	section 42

1	2	3
Name of regulated waters	Description of regulated waters	Regulating provisions for the waters in chapter 2
Australian bass waters (continued)	<ul> <li>Jones Weir</li> <li>Lake Clarendon</li> <li>Lake Dyer</li> <li>Lake MacDonald</li> <li>Lenthalls Dam</li> <li>Maroon Dam</li> <li>Moogerah Dam</li> <li>North Pine Dam (Lake Samsonvale)</li> <li>Somerset Dam</li> <li>Wivenhoe Dam</li> <li>Wuruma Dam.</li> </ul>	section 42
Bêche-de-mer waters	waters south of latitude 20° south (near Bowen) or waters west of longitude 143° east	section 60
Coral reef fin fish waters	<ul> <li>tidal waters within the following boundary—</li> <li>from the northern tip of Cape York along latitude 10°41' south</li> <li>to longitude 145° east</li> <li>to latitude 13° south, longitude 145° east</li> <li>to latitude 15° south, longitude 146° east</li> <li>to latitude 17°30' south, longitude 147° east</li> <li>to latitude 21° south, longitude 152°55' east</li> <li>to latitude 24°30' south, longitude 154° east</li> <li>to latitude 24°50' south, longitude 154° east</li> <li>along latitude 24°50' south to the mainland shore</li> <li>along the shore to the northern tip of Cape York at latitude 10°41' south</li> </ul>	part 5, division 4
Northern rocklobster waters	Queensland waters north of latitude 14° south and the Gulf of Carpentaria waters within the 25n mile line south of latitude 14° south	part 5, division 9A and section 75

1	2	3
Name of regulated waters	Description of regulated waters	Regulating provisions for the waters in chapter 2
Saucer scallop waters	waters south of a line from latitude 17°45.84' south, longitude 155°02.38' east to latitude 20°19.58' south, longitude 148°26.92' east	section 58
Southern rocklobster waters	Queensland waters south of latitude 14° south, other than waters that are part of the Gulf of Carpentaria waters	section 76
Spanish mackerel waters	waters east of longitude 142°09' east	section 93
Spanner crab waters	<ul> <li>the following waters—</li> <li>tidal waters south of latitude 23° south, and east of longitude 151°45' east</li> <li>tidal waters north of the waters mentioned in paragraph (a) and east of longitude 142°31'49" east</li> <li>tidal waters north of latitude 10°48' south and between longitude 141°20' east and longitude 142°31'49" east</li> <li>tidal waters in the Gulf of Carpentaria between the 25n mile line and the shore of the mainland at high water mark, south of latitude 10°48' south</li> </ul>	section 57

# Part 2 Waters named by reference to location

1	2	3
Name of regulated waters	Description of regulated waters	Regulating provisions for the waters in chapter 2
waterways, lakes and lagoons within the limits of the State	waterways, lakes and lagoons within the limits of the State	part 6, division 4
lakes and lagoons south of the northern bank of the Endeavour River and east of longitude 142°31'49" east	FRW-014	part 9, division 3
waters other than the Gulf of Carpentaria waters	Queensland waters other than the Gulf of Carpentaria waters	part 5, divisions 3 and 3A
waterways south of Double Island Point	waterways south of Double Island Point and waterways joining them	part 9, division 3
jetties in, or south of, Noosa River	waters under, or within 100m of, any public jetty in, or south of, Noosa River	part 7, division 3, subdivision 3
Dumaresq River at Bonshaw Weir	Dumaresq River from 100m upstream to 100m downstream of Bonshaw Weir	part 5, division 5
Barwon River	waters of Barwon River	part 5, division 6
Pike Creek at Glenlyon Dam	Pike Creek from 200m upstream to 400m downstream of the Glenlyon Dam wall	part 5, division 5

1	2	3
Name of regulated waters	Description of regulated waters	Regulating provisions for the waters in chapter 2
Barwon River at Mungindi Weir	Barwon River from 100m upstream to 100m downstream of Mungindi Weir	part 5, division 5
Severn River at Queen Mine Waterhole	the part of the Severn River commonly known as Queen Mine Waterhole, about 6km west of Ballandean	part 5, division 5
Quart Pot Creek at Storm King Dam	Quart Pot Creek from 200m upstream to 400m downstream of the Storm King Dam wall	part 5, division 5
Balonne River at Beardmore Dam and Jack Taylor Weir	Balonne River from—  (a) 100m upstream to 200m downstream of the Beardmore Dam wall; and  (b) 100m upstream to 115m downstream of Jack Taylor Weir	part 5, division 5
Dumaresq River	waters of the Dumaresq River	part 5, division 6
The Broadwater (southern part) and Nerang River	<ul> <li>(a) Nerang River and waterways joining it; and</li> <li>(b) the part of The Broadwater upstream of a line between a point on the shore of The Broadwater in line with the northern edge of Stevens Street, Southport and an F↑B sign on the shore of The Spit near the floating helipad near Seaworld</li> </ul>	part 9, division 2

1	2	3
Name of regulated waters	Description of regulated waters	Regulating provisions for the waters in chapter 2
Gold Coast Seaway	the Gold Coast Seaway within the following boundary—  • from an F↑B sign west of the Seaway Tower on the northern shore of The Spit to an F↑B sign on South Stradbroke Island west of the island's southern tip  • along the island's southern shore to the seaward end of the Seaway's northern breakwater wall  • to the seaward end of the Seaway's southern breakwater wall at Nerang Head on The Spit  • along The Spit's northern shore to the F↑B sign west of the Seaway Tower on The Spit's northern shore	part 9, division 2
The Broadwater (central part)	<ul> <li>The Broadwater within the following boundary—</li> <li>from an F↑B sign on the opposite side of The Broadwater's western navigation channel from a point on the shore in line with the northern edge of Stevens Street, Southport, along the eastern edge of the channel to the flashing green beacon nearest to the northern tip of Carters Bank</li> <li>to the southern tip of Crab Island</li> <li>to an F↑B sign on South Stradbroke Island westerly of the island's southern tip</li> <li>to an F↑B sign westerly of the Seaway Tower on The Spit's northern shore</li> <li>along The Spit's shore by the shortest route to an F↑B sign near the floating helipad near Seaworld</li> <li>to the F↑B sign on the opposite side of The Broadwater's western navigation channel from a point on the shore in line with the northern edge of Stevens Street, Southport</li> </ul>	part 9, division 3

1	2	3
Name of regulated waters	Description of regulated waters	Regulating provisions for the waters in chapter 2
The Broadwater (western part)	<ul> <li>The Broadwater within the following boundary—</li> <li>from a point on the shore in line with the northern edge of Stevens Street, Southport, along the shore to an F↑B sign near the southern bank of the southern branch of the Coomera River</li> <li>towards the north-western tip of the northernmost island of the Sovereign Islands for 140m</li> <li>along a line parallel to, and 140m from, Sovereign Island's western shore, to a line from an F↑B sign at the corner of the Esplanade and Nankeen Avenue, Paradise Point to the northern tip of Ephraim Island</li> <li>to the southern tip of Ephraim Island</li> <li>to the northern tip of Crab Island</li> <li>to the southern tip of Crab Island</li> <li>to the flashing green beacon marking the eastern edge of the western navigation channel, nearest to Carters Bank</li> <li>along the channel's eastern edge to an F↑B sign in line with the northern edge of Stevens Street, Southport</li> <li>to the point on the shore in line with the northern edge of Stevens Street, Southport</li> </ul>	part 9, division 2
Macintyre River	waters of Macintyre River	part 5, division 6
Macintyre River at Goondiwindi Weir	Macintyre River from 150m upstream to 150m downstream of Goondiwindi Weir	part 5, division 5

1	2	3
Name of regulated waters	Description of regulated waters	Regulating provisions for the waters in chapter 2
Macintyre Brook at Coolmunda Dam, Whetstone and Bendor weirs	Macintyre Brook from—  (a) 100m upstream to 100m downstream of the Coolmunda Dam spillway wall; and  (b) 100m upstream to 50m downstream of Whetstone Weir; and  (c) 100m upstream to 50m downstream of Bendor Weir	part 5, division 5
Sandy Creek at Leslie Dam	Sandy Creek from 200m upstream to 400m downstream of the Leslie Dam wall	part 5, division 5
Burnett Creek at Maroon Dam	Burnett Creek from 200m upstream to 400m downstream of the Maroon Dam wall	part 5, division 5
Currumbin Creek	FRW-017	part 9, division 2
Currumbin Beach	FRW-016	part 9, division 2
Tallebudgera Creek (netting)	FRW-018	part 9, division 2
Tallebudgera Creek to Burleigh (netting)	foreshore waters and waters within 400m out to sea from the shore at low water, between the southern bank of Tallebudgera Creek and a point on the shore in line with the northern edge of First Avenue, Burleigh Heads	part 9, division 3
Tallebudgera Creek (spearing)	Tallebudgera Creek upstream of a line between SF\B signs at the eastern tip of Burleigh Head and the seaward end of the rock groyne near its southern bank	part 7, division 3, subdivision 3
Reynolds Creek at Moogerah Dam	Reynolds Creek from 200m upstream to 300m downstream of the Moogerah Dam wall	part 5, division 5
Nerang River at Hinze Dam	Nerang River from the Hinze Dam wall to 400m downstream of the wall	part 5, division 5

1	2	3
Name of regulated waters	Description of regulated waters	Regulating provisions for the waters in chapter 2
Coombabah Creek, Oyster Lake and Saltwater Creek	Saltwater Creek and Coombabah Creek (including Oyster Lake), downstream from Coombabah Lake	part 9, division 2
Coombabah Lake and Coombabah Creek	FRW-024	part 4, division 2
Coomera River	waters of the southern branch of the Coomera River downstream of F\Delta B signs on opposite sides of the southern branch at its junction with the river's northern branch	part 9, division 2

1	2	3
Name of regulated waters	Description of regulated waters	Regulating provisions for the waters in chapter 2
Moreton Bay (whole)	<ul> <li>from an F↑B sign at the south-eastern tip of Toorbul Point to an F↑B sign at the southern end of South Esplanade, Bongaree, Bribie Island</li> <li>along Bribie Island's western and southern shores to Skirmish Point</li> <li>to Comboyuro Point, Moreton Island</li> <li>along Moreton Island's western shore to Reeders Point</li> <li>to Amity Point, North Stradbroke Island</li> <li>along North Stradbroke Island's western and southern shores to its south-eastern tip</li> <li>to the north-eastern tip of South Stradbroke Island</li> <li>along South Stradbroke Island's northern, western and southern shores to the seaward tip of the northern breakwater wall of the Gold Coast Seaway</li> <li>to the seaward tip of the southern breakwater wall of the Gold Coast Seaway at Nerang Head on The Spit</li> <li>along the shore of The Spit to the Gold Coast Highway bridge over the Nerang River near Waterways Drive, Main Beach</li> <li>along the eastern side of the Gold Coast Highway bridge to the mainland shore</li> <li>along the shore to the F↑B sign at the south-eastern tip of Toorbul Point</li> </ul>	part 6, division 4

1	2	3
Name of regulated waters	Description of regulated waters	Regulating provisions for the waters in chapter 2
Southern Moreton Bay (including The Broadwater)	<ul> <li>Moreton Bay south of latitude 27°42' south, other than waters between the following lines—</li> <li>a line from an SF↑B sign at The Bedroom, South Stradbroke Island, to an SF↑B sign on the north-eastern shore of Woogoompah Island</li> <li>a line from an SF↑B sign at Currigee, South Stradbroke Island, to an SF↑B sign on the shore at Hollywell</li> </ul>	part 7, division 3, subdivision 3
Swan Bay	FRW-027	part 4, division 2
Albert River at Luscombe Weir	Albert River from Luscombe Weir to 120m downstream of the weir	part 5, division 5
South of North Stradbroke Island	waters south of the southern tip of North Stradbroke Island	part 10, division 3
Moreton Bay (area 1)	waters of Moreton Bay north of the southern tip of North Stradbroke Island and south of a line from Victoria Point to Pott's Point, Macleay Island to Blakesleys Camp, North Stradbroke Island	part 10, division 3
Logan River at South Maclean and Cedar Grove weirs	waters of the Logan River from—  (a) 100m upstream to 100m downstream of South Maclean Weir; and  (b) 100m upstream to 100m downstream of Cedar Grove Weir	part 5, division 5
North Stradbroke Island (northern beaches)	waters within 200m from the shore at low water between North Gorge (at the southern end of Frenchman's Beach) and Adder Rock	part 9, division 3
Dunwich	FRW-030	part 9, division 3
Manly Boat Harbour	Manly Boat Harbour and its foreshores, up to a line between the seaward ends of the harbour's breakwaters	part 9, division 2

1	2	3
Name of regulated waters	Description of regulated waters	Regulating provisions for the waters in chapter 2
Wynnum and Manly	foreshore waters between the northern breakwater of Manly Boat Harbour and the southern bank of Wynnum Creek	part 9, division 2
Wynnum (gastropod area)	1 foreshores of Moreton Bay and the Boat Passage, between the south-eastern tip of Fisherman Island and the northern breakwater of the Manly boat harbour	part 5, division 7
	does not include foreshores west of the road bridge over the Boat Passage or the waters of a waterway flowing into Moreton Bay upstream of a line between its banks	
Wynnum (worm area)	<ul> <li>the following foreshore waters of Wynnum—</li> <li>waters adjacent to the Esplanade between its intersection with the southern side of Cedar Street and its intersection with the northern side of Charlotte Street</li> <li>waters within 100m of high water mark between the northern bank of Lota Creek and the rock groyne extending seawards near the northern end of Wynnum North Esplanade</li> </ul>	section 64
Brisbane River at Old Mt Crosby Weir	Brisbane River from the Old Mt Crosby Weir to 50m downstream of the weir	part 5, division 5
Brisbane River at Mt Crosby Weir	Brisbane River from 200m upstream to 400m downstream of Mt Crosby Weir	part 5, division 5
Brisbane River at Wivenhoe Dam	Brisbane River from the Wivenhoe Dam wall to 600m downstream of the wall	part 5, division 5

1	2	3
Name of regulated waters	Description of regulated waters	Regulating provisions for the waters in chapter 2
Brisbane River (netting)	1 Brisbane River, upstream of the following line—	part 9, division 2
	• from the northern tip of the northernmost wharf on Fisherman Islands	
	<ul> <li>to the starboard beacon at the junction of the Koopa Channel and Brisbane River Channel</li> </ul>	
	<ul> <li>to the rear (seaward) lead of the Lytton Rocks Reach about 900m downstream from Luggage Point</li> </ul>	
	• to Luggage Point	
	waterways joining the waters described in paragraph (a) (other than the part of the Boat Passage east of the bridge between Whyte Island and Fisherman Islands)	
Brisbane Airport floodway channel to the	waterways flowing into Moreton Bay between the southern bank of the Brisbane Airport floodway channel and the southern tip of the Houghton Highway	part 9, division 2
Pine River	waterways joining the waterways described in item 1	
	Moreton Bay foreshore waters between the southern bank of the Brisbane Airport floodway channel and the southern tip of the Houghton Highway	
	4 Jacksons Creek (which joins the floodway channel near the channel's banks)	
Flat Rock (grey nurse shark protection area)	FRW-302	part 4, division 3
Cherub's Cave (grey nurse shark protection area)	FRW-304	part 4, division 3

1	2	3
Name of regulated waters	Description of regulated waters	Regulating provisions for the waters in chapter 2
Henderson Rock (grey nurse shark protection area)	FRW-303	part 4, division 3
Nudgee Beach	1 Bramble Bay foreshore at Nudgee Beach between the eastern bank of the main channel of Nudgee Creek and the western bank of the main channel of the Kedron Brook floodway	part 5, division 7
	2 does not include the foreshores of Nudgee Creek upstream of a straight line between its banks or Kedron Brook floodway upstream of a straight line between its banks	
Sandgate Pier	FRW-038	part 9, division 2
Bramble Bay	<ul> <li>waters within the following boundary—</li> <li>from the seaward end of the Sandgate Pier to the mainland shore at high water mark</li> <li>along the foreshore at high water mark to the Houghton Highway Bridge (opened in December 1979) and 100m along the eastern side of the Bridge</li> <li>in a straight line to the seaward end of the</li> </ul>	part 5, division 7
South Pine River and North Pine River	Sandgate Pier  South Pine River upstream of F↑B signs on opposite sides of the river, about 1.5km upstream from its junction with the North Pine River, at a place known as Stones Corner  North Pine River upstream of F↑B signs on opposite sides of the river about 2.5km upstream from the northbound bridge across the river near the start of the Bruce Highway	part 9, division 2
Moreton Bay (including The Broadwater)	FRW-029	part 9, division
Balonne River at Surat Weir	Balonne River from 100m upstream to 75m downstream of Surat Weir	part 5, division 5

1	2	3
Name of regulated waters	Description of regulated waters	Regulating provisions for the waters in chapter 2
Deception Bay	1 Deception Bay foreshore between the public boat ramp at Emerald Avenue, Deception Bay and the seaward end of Reef Point Esplanade, Castlereagh Point, Scarborough	part 5, division 7
	does not include the waters of a waterway flowing into the bay upstream of a line between its banks	
Moreton Island (artificial reef area)	<ul> <li>waters within the following boundary—</li> <li>from an SF↑B sign on the western shore of Moreton Island about 200m north of the Bulwer Wrecks to the lit buoy NE1 about 700m off Bulwer</li> <li>to the NE1 buoy west of Bulwer</li> <li>to the M7 beacon west of Cowan Cowan point</li> <li>to the E1 beacon west of Tangalooma Jetty</li> <li>to the SF↑B sign on the western shore of Moreton Island at Tangalooma Point</li> <li>along the shore to the SF↑B sign about 200m north of the Bulwer Wrecks</li> </ul>	part 7, division 3, subdivision 3
Moreton Island to Double Island Point	<ul> <li>waters within the following boundary—</li> <li>from Double Island Point to North Point, Moreton Island</li> <li>to Skirmish Point, Bribie Island</li> <li>along the island's eastern shore to the F↑B sign at its northern tip</li> <li>to the F↑B sign at the southern tip of the sand spit between Kings Beach and Bulcock Beach, Caloundra</li> <li>along the shore to Double Island Point</li> </ul>	part 10, division 3

1	2	3
Name of regulated waters	Description of regulated waters	Regulating provisions for the waters in chapter 2
Pumicestone Strait (spearing)  Editor's note—  Pumicestone Strait is also known as Pumicestone Passage	<ul> <li>waters between the following lines—         <ul> <li>a line from an SF↑B sign at the southern bank of Elimbah Creek to an SF↑B sign at Gallagher Point, Bribie Island</li> <li>a line from an SF↑B sign at the northern bank of Ningi Creek to an SF↑B sign at the northern bank of Dux Creek, Bribie Island</li> </ul> </li> <li>waters north of a line from an SF↑B sign near the southern bank of Bells Creek to an SF↑B sign at the northern tip of the northernmost island of a group of islands in the strait (easterly of Bells Creek), then easterly to an SF↑B sign on Bribie Island's western shore</li> </ul>	part 7, division 3, subdivision 3
Pumicestone Strait (commercial fishing)  Editor's note—  Pumicestone Strait is also known as Pumicestone Passage	waters and adjoining waterways between the following lines—  (a) a line—  • from the F↑B sign at the southern end of South Esplanade, Bongaree, Bribie Island  • to the F↑B sign at the south-eastern tip of Toorbul Point  (b) a line—  • from latitude 26°48.38' south, longitude 153°08.36' east (the groyne at the southern end of Kings Beach)  • to where latitude 26°49.5' south intersects the eastern shore of Bribie Island	section 83

1	2	3
Name of regulated waters	Description of regulated waters	Regulating provisions for the waters in chapter 2
Condamine River at Chinchilla, Loudon, Lemon Tree, Yarramalong, Cecil Plains and Reilly's weirs	<ul> <li>Condamine River as follows—</li> <li>from 200m upstream to 200m downstream of Chinchilla Weir</li> <li>from 400m upstream to 200m downstream of Loudon Weir</li> <li>from 200m upstream to 400m downstream of Lemon Tree Weir</li> <li>from Yarramalong Weir to 200m downstream of the weir</li> <li>from 150m upstream to 150m downstream of Cecil Plains Weir</li> <li>from 27°02.24' south, 149°57.12' east (approximately 14km upstream from the weir) to 150m downstream of Reilly's Weir</li> </ul>	part 5, division 5
Caloundra (Kings Beach to Shelly Beach)	foreshore waters and waters within 400m out to sea from the shore at low water, between the following lines—  • a line running from latitude 26°48.38' south, longitude 153°08.36' east (the groyne at the southern end of Kings Beach) towards where latitude 26°49.5' south intersects the eastern shore of Bribie Island  • a line running east-north-east out to sea from an F↑B sign at the southern end of Shelly Beach, Caloundra	part 9, division 3
Currimundi Lake and Currimundi Creek near Caloundra	FRW-045	part 9, division 2
Mooloolah River (spearing)	waters of Mooloolah River from a line between SF\B signs near its banks, to the bridge joining Nicklin Way and Brisbane Road	part 7, division 3, subdivision 3
Mooloolah River (netting)	FRW-047	part 9, division 2

1	2	3
Name of regulated waters	Description of regulated waters	Regulating provisions for the waters in chapter 2
Dogwood Creek at Gil Weir (formerly Miles Weir)	Dogwood Creek from 90m upstream to 100m downstream of Gil Weir (formerly Miles Weir)	part 5, division 5
Maroochy River and ocean foreshores (netting)	<ol> <li>waters of Maroochy River, and waterways joining the river, within the following boundary—         <ul> <li>from the intersection of latitude 26°38.38' south with the mainland shore</li> <li>to the intersection of latitude 26°38.87' south with the mainland shore upstream to latitude 26°38.53' south (near the 'cod hole')</li> </ul> </li> <li>waters within the following boundary—         <ul> <li>from the intersection of longitude 153°06.23' east with the mainland shore</li> <li>to latitude 26°38.57' south, longitude 153°06.34' east</li> <li>to latitude 26°39.34' south, longitude 153°06.47' east</li> <li>to the intersection of longitude 153°06.23' east with the mainland shore</li> </ul> </li> </ol>	part 9, division 2
Maroochy River (spearing)	waters of Maroochy River and waterways joining it, downstream of a line from an SF\B sign on the southern side of the river near the Cod Hole to an SF\B sign on the northern side of the river near the Cod Hole	part 7, division 3, subdivision 3
Obi Obi Creek	Obi Obi Creek between the Baroon Pocket Dam wall and the shortest line across the creek at the southern bank of Skenes Creek	section 66

1	2	3
Name of regulated waters	Description of regulated waters	Regulating provisions for the waters in chapter 2
South Maroochy River and the North Maroochy River	FRW-048	part 9, division 2
Weyba Creek	Weyba Creek and waterways joining it, downstream of Lake Weyba	part 9, division 2
Stuart River at Gordonbrook Dam	Stuart River from 750m upstream to 200m downstream of the Gordonbrook Dam wall	part 5, division 5
Six Mile Creek at Lake MacDonald	Six Mile Creek from the dam wall at Lake MacDonald to 100m downstream of the wall	part 5, division 5
Noosa River and Noosa's main beach	<ol> <li>waters of Noosa River downstream of a line between an F↑B sign on the river's southern side near Thomas Street, Noosaville and an F↑B sign on the opposite side of the river</li> <li>foreshore waters of Noosa's main beach between First Point and the southern bank of Noosa River</li> </ol>	part 9, division 2
Noosa River (ocean foreshore)	foreshore waters for 400m (measured along the shore) north of the northern bank of Noosa River and waters within 400m out to sea from that part of the shore at low water	part 9, division 3
Noosa River (spearing)	Lake Weyba, Noosa River and waterways joining the lake and river, downstream of a line from an SF\B sign on Parkyn's Jetty near the entrance to Doonella Lake to an SF\B sign on the shore at the western tip of Goat Island	part 7, division 3, subdivision 3

1	2	3
Name of regulated waters	Description of regulated waters	Regulating provisions for the waters in chapter 2
Lake Como, Kin Kin Creek, upper Noosa River and Lake Cootharaba	<ul> <li>Lake Como, Kin Kin Creek, Noosa River and the part of Lake Cootharaba north of a line joining the following points—         <ul> <li>from an F↑B sign on Lake Cootharaba's north-western shore to an F↑B sign on the southern tip of the peninsula on the eastern side of Shark Bay (which is part of the lake)</li> <li>to an F↑B sign at the southern tip of Kinaba Island</li> <li>to an F↑B sign on Lake Cootharaba's eastern shore</li> </ul> </li> </ul>	part 9, division 2
Boyne River (Auburn River Basin) at Boondoomba Dam	Boyne River in the Auburn River Basin from 200m upstream to 400m downstream of the Boondoomba Dam wall	part 5, division 5
Wolf Rock (grey nurse shark protection area)	FRW-305	part 4, division 2
Rainbow Beach	<ul> <li>waters within the following boundary—</li> <li>from an F↑B sign at latitude 25°55.45' south, longitude 153°06.60' east (about 3km south of Eight Mile Rocks at Rainbow Beach), along the shore to an F↑B sign at latitude 25°53.64' south, longitude 153°05.28' east (about 1km north of Eight Mile Rocks at Rainbow Beach)</li> <li>to latitude 25°53.41' south, longitude 153°05.62' east (approximately 400m offshore at low water)</li> <li>to latitude 25°55.17' south, longitude 153°06.96' east (approximately 400m offshore at low water)</li> <li>to an F↑B sign at latitude 25°55.45' south, longitude 153°06.60' east</li> </ul>	part 9, division 2

1	2	3
Name of regulated waters	Description of regulated waters	Regulating provisions for the waters in chapter 2
Snapper Creek near Tin Can Bay	Snapper Creek and waterways joining it, upstream of a line between F\Delta B signs near its banks	part 9, division 2
Wide Bay Bar	<ul> <li>waters within the following boundary—</li> <li>from Inskip Point (latitude 25°48.62' south, longitude 153°03.89' east) west for about 1.3km to latitude 25°48.55' south, longitude 153°03.29' east</li> <li>to latitude 25°44.77' south, longitude 153°03.05'</li> </ul>	part 9, division 2
	<ul> <li>to Hook Point (where longitude 153°04' east intersects the southern shore of Fraser Island)</li> <li>to Inskip Point (latitude 25°48.62' south, longitude 153°03.89' east)</li> </ul>	
Tinana Creek Barrage	Tinana Creek from 400m upstream of the barrage to 400m downstream of the barrage	part 4, division 2
Dawson River at Glebe Weir	Dawson River from 100m upstream to 150m downstream of Glebe Weir	part 5, division 5
Mary River Barrage	Mary River from 400m upstream of the barrage to 400m downstream of the barrage	part 4, division 2
Dawson River at Gyranda Weir	Dawson River from Gyranda Weir to 200m downstream of the weir	part 5, division 5
Fraser Island (tailor)	1 eastern foreshore waters and waters within 200m from the shore at low water, between Hook Point (where longitude 153°04' east intersects the southern shore of Fraser Island) and Sandy Cape  2 western foreshore waters and waters within 200m from the shore at low water, between Sandy Cape and Sandy Point	section 94
Fraser Island (Tooloora Creek to Ngkala Rocks)	Fraser Island's eastern foreshore waters and waters within 200m from the shore at low water, between Tooloora Creek and the Northern end of North Ngkala Rocks	part 9, division

1	2	3
Name of regulated waters	Description of regulated waters	Regulating provisions for the waters in chapter 2
Fraser Island (Indian Head–Waddy Point)	eastern foreshore waters of Fraser Island and waters within 400m out to sea from the eastern shore at low water, between 400m north of Waddy Point and 400m south of Indian Head	sections 73 and 84
Fraser Island (rivers and creeks)	rivers and creeks on Fraser Island that flow into Great Sandy Strait	part 10, division 3
Fraser Island (Hook Point to northern tip)	Fraser Island's eastern foreshore waters and waters within 200m out to sea from the shore at low water, between Hook Point (where longitude 153°04' east intersects the southern shore of Fraser Island) and the northern tip of Fraser Island	part 9, division 3
Great Sandy Strait	Great Sandy Strait, Tin Can Inlet and waterways joining the strait and inlet, between the following lines—  • a line from the eastern tip of Point Vernon to Sandy Point, Fraser Island  • a line between Inskip Point and Hook Point (where longitude 153°04' east intersects the southern shore of Fraser Island)	part 9, division 3

1	2	3
Name of regulated waters	Description of regulated waters	Regulating provisions for the waters in chapter 2
Point Vernon to Cape Manifold	waterways flowing into the ocean between Point Vernon and Cape Manifold, other than the following waters—	part 9, division 3
	(a) Fitzroy River and Casuarina Creek between—	
	(i) a line from Cattle Point on the mainland to Cardigan Point, Balaclava Island; and	
	(ii) a line from the intersection between longitude 150°40.20' east and the northern bank of the river to the intersection between longitude 150°40.40' east and the southern bank of the river;	
	(b) waterways joining the waters described in paragraph (a), other than Connor Creek, Kamiesh Passage, Inkerman Creek and Raglan Creek	
	waterways joining the waterways to which item 1 applies	
North Sandy Strait (artificial reef area)	<ul> <li>waters within the following boundary—</li> <li>from South Point on Woody Island to the flashing green beacon S11 on Middle Bank (the southernmost beacon on the bank) to the flashing green beacon S9 on the bank</li> <li>to the flashing green beacon S7 on the bank</li> <li>to the flashing green beacon S5 on the bank</li> <li>to the flashing red beacon S8 on the southern tip of Moon Point Bank</li> <li>to Datum Point on Woody Island</li> <li>along the Woody Island's eastern shore to South Point</li> </ul>	part 7, division 3, subdivision 3
Nogo River at Wuruma Dam	Nogo River from 200m upstream to 400m downstream of the Wuruma Dam wall	part 5, division 5

1	2	3
Name of regulated waters	Description of regulated waters	Regulating provisions for the waters in chapter 2
Hervey Bay (artificial reef area off Woodgate)	<ul> <li>waters within the following boundary—</li> <li>from an SF↑B sign near the public boat ramp on the Esplanade at Woodgate seaward to a navigation buoy marked SF↑B sign No. 1</li> <li>south to a navigation buoy marked SF↑B sign No. 2</li> <li>to an SF↑B sign near Sixth Avenue, Woodgate</li> <li>along the mainland shore to an SF↑B sign near the public boat ramp on the Esplanade, Woodgate</li> </ul>	part 7, division 3, subdivision 3
Theodolite Creek	Theodolite Creek and waterways joining it upstream of a line between F\Delta B signs near its banks	part 9, division 2
Hervey Bay—Tin Can Bay (greater dugong protection area)	<ul> <li>waters within the following boundary—</li> <li>from latitude 25°01'01" south where it intersects the mainland shore to latitude 25°01'01" south, longitude 153° east</li> <li>to latitude 25°12'29" south where it intersects the shore of Fraser Island</li> <li>westerly and southerly along the shore of Fraser Island to longitude 153°04' east where it intersects the shore</li> <li>to longitude 153°04' east where it intersects the mainland shore at Inskip Point</li> <li>westerly and southerly along the shore to the north bank of Myers Creek</li> <li>to the south bank of Teebar Creek</li> <li>along the mainland shore to latitude 25°01'01" south where it intersects the mainland shore</li> </ul>	part 11, division 2
	item 1, other than the waters of Mary River upstream of longitude 152°47'30" east (the western tip of Brothers Islands)	

1	2	3
Name of regulated waters	Description of regulated waters	Regulating provisions for the waters in chapter 2
Hervey Bay (recreational netting)	FRW-069	part 7, division 3, subdivision 1
Hervey Bay (commercial netting)	<ol> <li>FRW-069</li> <li>foreshore waters of Hervey Bay between Sixth Avenue, Woodgate and Second Avenue, Woodgate</li> </ol>	part 9, division 2
Hervey Bay (scallop ranching area)	FRW-276	part 10, division 3
Hervey Bay and Great Sandy Strait (shell dredging)	<ul> <li>waters between the following lines—</li> <li>a line from the southern bank of Theodolite Creek to Arch Cliff, Fraser Island</li> <li>a line from Inskip Point (latitude 25°48.62" south, longitude 153°03.89" east) to Hook Point (where longitude 153°04" east intersects the southern shore of Fraser Island)</li> </ul>	part 6, division 4
Coonarr Creek	Coonarr Creek and waterways joining it, upstream of a line between F\Delta B signs near its banks	part 9, division 2
Dawson River at Theodore Weir	Dawson River from 100m upstream of Theodore Weir to the downstream side of Leichhardt Highway (from Taroom to Theodore) bridge on the river	part 5, division 5
Platypus Bay	FRW-161	sections 72 and 85
Bargara Beach	waters within 100m out to sea from the shore between SF\B signs at Bargara Beach (north of Bundaberg)	part 7, division 3, subdivision 3
Burnett River Barrage	waters of the Burnett River from 400m upstream to 400m downstream of the Burnett Barrage	part 4, division 2

1	2	3
Name of regulated waters	Description of regulated waters	Regulating provisions for the waters in chapter 2
Burnett River at Paradise Dam, Claude Wharton, Ned Churchward and Kirar weirs	<ul> <li>the following waters of Burnett River—</li> <li>from 500m upstream to 500m downstream of Paradise Dam wall; and</li> <li>from 200m upstream to 150m downstream of Claude Wharton Weir; and</li> <li>from 50m upstream to 200m downstream of Ned Churchward Weir; and</li> <li>from 100m upstream to 100m downstream of Kirar Weir</li> </ul>	part 5, division 5
Burnett River (netting)	<ul> <li>waters of Burnett River—</li> <li>(a) upstream of a line between F↑B signs on opposite sides of the river near its junction with Bundaberg Creek; and</li> <li>(b) downstream of a line between F↑B signs on opposite sides of the river near the western tip of Harriett Island</li> </ul>	part 6, division 3
Skyringville Creek	the creek known as Skyringville Creek and waterways joining it, downstream of a line between F↑B signs on opposite sides of the creek about 800m from its banks	section 79
Kolan River Barrage	Kolan River from 400m upstream of the barrage to 400m downstream of the barrage	part 4, division 2
Three Moon Creek at Cania Dam	Three Moon Creek from 200m upstream to 400m downstream of Cania Dam wall	part 5, division 5
Dawson River at Moura Weir	Dawson River from 100m upstream to 100m downstream of Moura Weir	part 5, division 5

1	2	3
Name of regulated waters	Description of regulated waters	Regulating provisions for the waters in chapter 2
Bundaberg- Gladstone- Rockhampton (regional waterways)	<ul> <li>beepwater Creek</li> <li>Jenny Lind Creek</li> <li>Boyne River</li> <li>Auckland Creek</li> <li>Middle Creek (The Narrows)</li> <li>Boat Creek (The Narrows)</li> <li>Montecristo Creek</li> <li>Munduran Creek</li> <li>Badger Creek</li> <li>Mosquito Creek</li> <li>Barker Creek</li> <li>Maria Creek</li> <li>Seahill (Pacific) Creek</li> <li>Causeway Creek</li> <li>West Water Creek</li> <li>Island Head Creek</li> <li>East Creek</li> <li>Head Creek</li> <li>Mistake Creek</li> <li>Shoalwater Creek</li> <li>Styx River</li> </ul>	part 10, division 4
Dawson River at Orange Creek Weir	Dawson River from Orange Creek Weir to 150m downstream of the weir	part 5, division 5
Dawson River at Neville Hewitt Weir	Dawson River from 400m upstream of Neville Hewitt Weir to the downstream side of the bridge across the river on the road from Baralaba to Woorabinda	part 5, division 5

1	2	3
Name of regulated waters	Description of regulated waters	Regulating provisions for the waters in chapter 2
Round Hill Creek	Round Hill Creek and waterways joining it, upstream of a line between F↑B signs at the creek's northern bank and the northern tip of the 1770 camping grounds, Captain Cook Drive at the Town of Seventeen Seventy	part 9, division 2
Eurimbula Creek	FRW-162	section 62 part 9, division 2
Rodds Harbour (commercial netting)	FRW-079	part 9, division 2
Rodds Harbour (recreational netting)	FRW-314	part 7, division 3, subdivision 1
Middle Head to Norton Point	waters within 1km out to sea from the mainland shore between F↑B signs east of Middle Head and west of Norton Point	part 10, division 4

1	2	3
Name of regulated waters	Description of regulated waters	Regulating provisions for the waters in chapter 2
Port of Gladstone– Rodds Bay (dugong protection area)	<ul> <li>waters within the following boundary—         <ul> <li>from the eastern tip of Friend Point of The Narrows to the western tip of Laird Point Curtis Island</li> <li>along the western and southern shores of Curtis Island to the eastern tip of Southend on Curtis Island</li> <li>to the northern tip of North Point on Facing Island</li> <li>along the western, southern and south-eastern shore of Facing Island to the eastern tip of East Point</li> <li>to the northern tip of Flora Point, Rodds Peninsula</li> </ul> </li> </ul>	part 12
	<ul> <li>along the mainland shore to the eastern tip of Friend Point of The Narrows</li> <li>waterways adjoining the waters mentioned in item 1</li> </ul>	
Wild Cattle Creek	<ul> <li>Wild Cattle Creek (also known as Red Cliff Creek) between the following lines—</li> <li>a line from an F↑B sign at the creek's northern bank to an F↑B sign at the northern tip of Wild Cattle Island</li> <li>a line from an F↑B sign about 1600m (measured along the bank) upstream from an F↑B sign at the northern tip of Wild Cattle Island to an F↑B sign on the opposite bank of Wild Cattle Creek</li> </ul>	part 9, division 3
Tannum Sands	foreshore waters between F↑B signs near the southern bank of Boyne River and the northern bank of Wild Cattle Creek (also known as Red Cliff Creek)	part 9, division 3

1	2	3
Name of regulated waters	Description of regulated waters	Regulating provisions for the waters in chapter 2
Boyne River and part of South Trees Inlet	<ol> <li>Boyne River and waterways joining it, upstream from a line between F↑B signs near its banks</li> <li>South Trees Inlet between the northern edge of the bridge over the inlet on Boyne Island Road and the inlet's junction with Boyne River</li> </ol>	part 9, division 3
South Trees Inlet	waters within 1km out to sea from the mainland shore between F↑B signs east and west of South Trees Inlet	part 10, division 4
Boyne River (Boyne River Basin) at Awoonga Dam	Boyne River in the Boyne River Basin from 200m upstream to 400m downstream of the Awoonga Dam wall	part 5, division 5
Calliope River (near mouth)	waters within 1km out to sea from the mainland shore between F↑B signs east and west of the Calliope River	part 10, division 4
Calliope River (upstream from Farmers Island)	waters of Calliope River and waterways joining it, upstream of a line passing through F\B signs on opposite sides of the river near the south-western tip of Farmers Island	part 9, division 2
Waters off Curtis Island	waters near Curtis Island within 1km of the shore and between F↑B signs at the following places—  north and south of Graham Creek  east and west of the creek known as First Lagoon Creek  east and west of the creek known as Second Lagoon Creek	part 10, division 4
Port of Gladstone and The Narrows	waters between a line from an F\Delta B sign near the southern bank of Boyne River to Gatcombe Head, Facing Island and a line from Sea Hill Point, Curtis Island, to Cardigan Point, Balaclava Island  Note—  the eastern boundary of the waters between Facing	part 9, division 3
	Island and Curtis Island is a line from North Point, Facing Island to South End, Curtis Island	

1	2	3
Name of regulated waters	Description of regulated waters	Regulating provisions for the waters in chapter 2
Fitzroy River Barrage	Fitzroy River from 400m upstream of the Fitzroy River Barrage to 400m downstream of the barrage	part 4, division 2
Fitzroy River at Eden Bann Weir	Fitzroy River from 200m upstream to 400m downstream of Eden Bann Weir	part 5, division 5
Fitzroy River mouth	waters near the banks of Fitzroy River within the following boundary—  • from Cardigan Point, Balaclava Island  • to Cattle Point  • to Sea Hill Point, Curtis Island  • to Cardigan Point, Balaclava Island	part 9, division 3
Fitzroy River (town reach netting)	Fitzroy River and waterways joining it between Fitzroy River Barrage and the shortest line across the river at the southern bank of Gavial Creek	part 9, division 2
Cattle Point to Cardigan Point	FRW-200	part 10, division 4
Keppel Bay (fishing)	FRW-087	part 4, division 2
Cawarral Creek	Cawarral Creek and waterways joining it, upstream of the line between F\u00b1B signs near its banks	part 9, division 2
Thomson River at Fairmount Weir	Thomson River from 50m upstream to 200m downstream of Fairmount Weir	part 5, division 5
Great Keppel Island	Great Keppel Island's western foreshore waters and waters within 400m out to sea from the island's shore at low water, between Little Peninsula on the island's north-western foreshore and Monkey Point at the island's south-western tip	part 7, division 3, subdivision 3
Causeway Lake, Shoal Bay	Causeway Lake and waterways joining it, upstream of Shoal Bay Causeway on Yeppoon–Emu Park Road	part 9, division 2

1	2	3
Name of regulated waters	Description of regulated waters	Regulating provisions for the waters in chapter 2
Fitzroy River at Wattlebank Control Weir	Fitzroy River from 200m upstream to 200m downstream of Wattlebank Control Weir	part 5, division 5
North Keppel Island	North Keppel Island's western and southern foreshore waters and waters within 400m out to sea from the island's shore at low water, between SF <sup>†</sup> B signs at the island's northern and south-eastern tips	part 7, division 3, subdivision 3
Water Park Creek	Water Park Creek (which flows into Corio Bay) and waterways joining it, upstream of the shortest line across the creek at the place known as Kelly's Landing (about 2.6km from the creek's banks)	part 6, division 3
Port Clinton (greater dugong protection area)	<ul> <li>waters within the following boundary and adjoining waterways—</li> <li>from Reef Point to the eastern tip of Townshend Island</li> <li>to latitude 22°19'41" south, longitude 150°39'32" east</li> <li>to latitude 22°21'36" south, longitude 150°41'10" east</li> <li>to latitude 22°22'26" south, longitude 150°41'28" east</li> <li>to latitude 22°24'58" south, longitude 150°43'12" east</li> <li>to latitude 22°27' south, longitude 150°45'22" east</li> <li>to latitude 22°31'59" south, longitude 150°47'17" east</li> <li>to the eastern tip of Cape Clinton</li> <li>along the mainland shore to Reef Point</li> </ul>	section 109
Nogoa River at Fairbairn Dam	Nogoa River from 200m upstream to 400m downstream of the Fairbairn Dam wall	part 5, division 5

1	2	3
Name of regulated waters	Description of regulated waters	Regulating provisions for the waters in chapter 2
Shoalwater Bay (dugong protection area)	<ul> <li>waters within the following boundary and adjoining waterways—</li> <li>from MacDonald Point to Cape Townshend, Townshend Island</li> <li>along the western and southern shores of Townshend Island to the island's eastern tip</li> <li>to Reef Point</li> <li>along the mainland shore to MacDonald Point</li> </ul>	section 110
St. Lawrence Creek to Endeavour River	waterways between the northern bank of St Lawrence Creek and the northern bank of the Endeavour River	part 9, division 3
Island Bluff to Charon Point	FRW-202	part 10, division 4
Little Cape Creek to Shag Creek	waters within a boundary from the northern bank of Little Cape Creek, along the shore to the northern bank of Shag Creek, then in a straight line to the northern bank of Little Cape Creek	part 10, division 4
Clairview Bluff— Carmilla Creek (dugong protection area)	<ul> <li>waters within the following boundary—</li> <li>from latitude 21°54'25" south where it intersects the mainland shore near Carmilla Creek</li> <li>to latitude 21°57'54" south, longitude 149°35'45" east</li> <li>to latitude 22°01'45" south, longitude 149°35'45" east</li> <li>to latitude 22°10'34" south, longitude 149°36'43" east</li> <li>to the eastern tip of Clairview Bluff</li> <li>along the mainland shore to latitude 21°54'25" south where it intersects the mainland shore near Carmilla Creek</li> <li>waterways adjoining the waters mentioned in item 1</li> </ul>	part 12

1	2	3
Name of regulated waters	Description of regulated waters	Regulating provisions for the waters in chapter 2
South Bluff to Coconut Point	waters within a boundary from South Bluff, along the shore to Coconut Point, then in a straight line to South Bluff	part 10, division 4
Rocky Dam Creek	FRW-097	part 9, division 2
Ince Bay (dugong protection area)	<ul> <li>waters within the following boundary and adjoining waterways—</li> <li>from the north-eastern tip of Allom Point</li> <li>to latitude 21°29'13" south, longitude 149°24' east</li> <li>to latitude 21°30'40" south, longitude 149°28'55" east</li> <li>to the northern tip of Cape Palmerston</li> <li>along the mainland shore to the north-eastern tip of Allom Point</li> </ul>	part 11, division 7
Llewellyn Bay (dugong protection area)	<ul> <li>waters within the following boundary—</li> <li>from the northern tip of Freshwater Point</li> <li>to latitude 21°27'07" south, longitude 149°27'42" east</li> <li>to latitude 21°30'40" south, longitude 149°28'55" east</li> <li>to latitude 21°29'13" south, longitude 149°24' east</li> <li>to the north-eastern tip of Allom Point</li> <li>along the mainland shore to the northern tip of Freshwater Point</li> <li>waterways adjoining the waters mentioned in item 1</li> </ul>	part 12

1	2	3
Name of regulated waters	Description of regulated waters	Regulating provisions for the waters in chapter 2
Mackay (regional waterways)	the following waterways—  Carmilla Creek  Louisa Creek  Pioneer River  Seaforth Creek  Victor Creek  Blackrock Creek  Hervey Creek  Dempster Creek  O'Connell River  Repulse Creek  Dingo Creek  Inlet Creek	part 10, division 4
Louisa Creek	Louisa Creek (which flows into Dalrymple Bay) and adjoining waterways, upstream of a line between F†B signs near its banks	part 9, division 2
Pioneer River at the Marian, Mirani and Dumbleton weirs	Pioneer River from—  (a) 200m upstream to 200m downstream of Marian Weir; and  (b) 200m upstream to 200m downstream of Mirani Weir; and  (c) 400m upstream to 250m downstream of Dumbleton Weir	part 5, division 5
Pioneer River (upstream)	Pioneer River and waterways joining it, upstream of Pioneer Bridge at Mackay	part 9, division 2
Pioneer River (downstream)	Pioneer River and waterways joining it, between F <sup>†</sup> B signs near its banks and the western edge of Pioneer Bridge at Mackay	part 10, division 3
Constant Creek (near mouth)	waters within 1km out to sea from the mainland shore between F↑B signs on the shore near the banks of Constant Creek	part 10, division 4

1	2	3
Name of regulated waters	Description of regulated waters	Regulating provisions for the waters in chapter 2
Constant Creek (upstream)	Constant Creek and waterways joining it, upstream of a line between F\Delta B signs near its banks	part 9, division 2
Reliance Creek, west of Eimio	Reliance Creek and waterways joining it, upstream of a line between F\Delta B signs near its banks	part 9, division 2
Seaforth Creek	FRW-106	part 9, division 2
Victor Creek	FRW-108	part 9, division 2
Stewart Peninsula– Newry Islands–Ball Bay (dugong protection area)	<ul> <li>waters within the following boundary and adjoining waterways—</li> <li>from latitude 20°45' south where it intersects the mainland shore</li> <li>to latitude 20°45' south, longitude 148°50'42" east</li> <li>to latitude 20°52'01" south, longitude 148°59'45" east</li> <li>south along longitude 148°59'45" east where it intersects the mainland shore</li> <li>along the mainland shore to latitude 20°45' south where it intersects the mainland shore</li> </ul>	part 11, division 7

1	2	3
Name of regulated waters	Description of regulated waters	Regulating provisions for the waters in chapter 2
Ball Bay–Sand Bay (dugong protection area)	<ul> <li>waters within the following boundary—</li> <li>from longitude 148°59'45" east where it intersects the mainland shore at Ball Bay to latitude 20°52'01" south, longitude 148°59'45" east</li> <li>to latitude 20°56'49" south, longitude 149°06'47" east</li> <li>to longitude 149°05'42" east where it intersects the shore of Sand Bay</li> <li>along the mainland shore to longitude 148°59'45" east where it intersects the mainland shore at Ball Bay</li> <li>waterways adjoining the waters mentioned in item 1</li> </ul>	part 12
Brampton Island–Pelican Island– Carlisle Island	<ul> <li>waters within the following boundary—</li> <li>from an SF↑B sign at Sword Fish Point, Brampton Island to an SF↑B sign on the north-western tip of Carlisle Island</li> <li>along the western and southern shores of Carlisle Island to an SF↑B sign at its south-eastern tip</li> <li>to an SF↑B sign at the headland at the northern end of Turtle Bay, Brampton Island</li> <li>along Brampton Island's shore to the SF↑B sign at Sword Fish Point</li> </ul>	part 7, division 3, subdivision 3
O'Connell River	O'Connell River and waterways joining it, upstream of a line between F↑B signs near its banks	part 10, division 3

1	2	3
Name of regulated waters	Description of regulated waters	Regulating provisions for the waters in chapter 2
Repulse Bay	1 waters within the following boundary—	part 12
(dugong protection area)	• from the southern tip of Rocky Point to latitude 20°30'14" south, longitude 148°45'47" east	
	• east to longitude 148°49'44" east	
	<ul> <li>north along longitude 148°49'44" east to the mainland shore</li> </ul>	
	along the mainland shore to the southern tip of Rocky Point	
	waterways adjoining the waters mentioned in item 1	
Proserpine River	waters of Proserpine River and waterways joining it, upstream of a line between F↑B signs near its banks	part 9, division 2
Seaforth Island	Seaforth Island's foreshore waters and waters within 400m out to sea from the island's shore at low water	part 7, division 3, subdivision 3
Lindeman Island	Lindeman Island's southern and western foreshore waters and waters within 400m out to sea from the island's shore at low water, between SF <sup>↑</sup> B signs at Dalwood Point, near the island's western tip, and Boat Point (also known as Thumb Point)	part 7, division 3, subdivision 3
Long Island	Long Island's western foreshore waters and waters within 400m out to sea from the island's western shore at low water, between SF B signs at Fire Point and Base Point	part 7, division 3, subdivision 3
Pioneer Bay	FRW-111	part 9, division 2

1	2	3
Name of regulated waters	Description of regulated waters	Regulating provisions for the waters in chapter 2
Molle Island	1 the following waters south of a line between Deedes Point, Molle Island (also known as South Molle Island) and the southern tip of Mid Molle Island—	part 7, division 3, subdivision 3
	Paddle Bay (immediately north of Kerr Point on the western shore of Molle Island)	
	Bauer (Moonlight) Bay (on the island's northern shore)	
	waters on the western foreshore of the causeway between an SF\B sign at the southern tip of Molle Island and an SF\B sign at Kerr Point, Molle Island, and waters within 400m out to sea from that part of the island's shore at low water	
West Molle Island	foreshore waters of West Molle Island (also known as Daydream Island) and waters within 400m out to sea from the island's shore at low water	part 7, division 3, subdivision 3
Hook Island (fishing)	FRW-116	part 4, division 2
Hook Island (spearing)	Hook Island's eastern and southern foreshore waters and waters within 400m out to sea from the eastern and southern shores at low water, between—	part 7, division 3, subdivision 3
	(a) an SF↑B sign about 800m north of the headland at the northern end of Hook Passage between Hook Island and Whitsunday Island; and	
	(b) an SF\B sign at the western headland of Nara Inlet	
Hayman Island	Hayman Island's southern and western foreshore waters and waters within 400m out to sea from the island's southern and western shores at low water, between SF↑B signs at Groper Point and the headland at the southern end of Blue Pearl Bay	part 7, division 3, subdivision 3

1	2	3
Name of regulated waters	Description of regulated waters	Regulating provisions for the waters in chapter 2
Edgecumbe Bay-Bowen (dugong protection area)	<ul> <li>waters within the following boundary—</li> <li>from longitude 148°11'10" east where it intersects the mainland shore to the northern tip of Gloucester Head, Gloucester Island</li> <li>along the western shore of Gloucester Island to longitude 148°27'22" east where it intersects the shore of the island</li> <li>to the northern tip of Cape Gloucester</li> <li>along the mainland shore to longitude 148°11'10" east where it intersects the mainland shore</li> <li>waterways adjoining the waters mentioned in item 1</li> </ul>	part 12
Bowen Harbour and Magazine Island	foreshore waters of Bowen Harbour, between the southern bank of Doughty Creek and the eastern tip of the harbour's entrance	part 9, division 2
Main wharf at Port Denison, Bowen	waters under or within 100m of—  (a) the main wharf at Port Denison, Bowen; and (b) a structure attached to the wharf	part 7, division 3, subdivision 3
Cape Edgecumbe	foreshore waters of the mainland and waters within 50m out to sea from the mainland shore at low water, between the public boat ramp at the bay known as Greys Bay and the headland at the eastern end of Horseshoe Bay	part 7, division 3, subdivision 3
Merinda Creek	Merinda Creek (also known as Meatworks Creek) and waterways joining it, upstream of a line between F↑B signs near its banks	part 9, division 2

1	2	3
Name of regulated waters	Description of regulated waters	Regulating provisions for the waters in chapter 2
Burdekin– Townsville– Ingham (regional waterways)	the following waterways—  Elliott River  Rocky Pond Creek  Groper Creek  Yellow Gin Creek  Haughton River  Crocodile Creek  Alligator Creek  Ross Creek  Ross River  Bohle River  Cattle Creek  Palm Creek  Damper Creek	part 10, division 4
Nobbies Inlet	Nobbies Inlet and waterways joining it, east of a line running north from a point 200m north-east of the northern bank of Sandy Creek to the northern bank of Nobbies Inlet	part 10, division 4
Burdekin River at Clare Weir	Burdekin River from 400m upstream to 400m downstream of Clare Weir	part 5, division 5
Queens Bay	Queens Bay west of a line from Cape Edgecumbe to the northern bank of Don River	part 10, division 3
Upstart Bay (greater dugong protection area)	<ul> <li>waters within the following boundary and adjoining waterways—         <ul> <li>from latitude 19°43'37" south where it intersects the mainland shore near Beach Hill to the western tip of Cape Upstart</li> <li>along the mainland shore to latitude 19°43'37" south where it intersects the mainland shore near Beach Hill</li> </ul> </li> <li>waters adjoining the waters mentioned in item 1</li> </ul>	section 111

1	2	3
Name of regulated waters	Description of regulated waters	Regulating provisions for the waters in chapter 2
Groper Creek, Yellow Gin Creek and the Burdekin	<ol> <li>Groper Creek and Yellow Gin Creek and adjoining waterways upstream of the line of longitude 147°35.35' east</li> <li>Burdekin River and adjoining waterways</li> </ol>	part 9, division 2
River	upstream of the line of longitude 147°35.1' east	
Burdekin River Anabranch	waters of Burdekin River Anabranch and waterways joining it, upstream of a line between an F↑B sign near the anabranch's northern bank and an F↑B sign at its opposite bank near the north-eastern tip of Rita Island	part 9, division 2
Burdekin River Anabranch mouth	waters within 1km out to sea from the mainland shore between a point 1km north along the shore from the northern bank of Burdekin River Anabranch and a point 500m south along the shore from the southern bank of the anabranch	part 10, division 4
Plantation Creek and Seaforth Creek	waters of Plantation Creek and waterways joining it, upstream of a line between F↑B signs on opposite sides of the creek at the downstream side of its junction with Seaforth Creek	part 9, division 2
Sheep Station Creek to Barratta Creek	FRW-207	part 10, division 4
Barramundi Creek	Barramundi Creek and waterways joining it, upstream of a line between F↑B signs on opposite sides of the creek near its junction with the channel known as the Short Cut	part 9, division 2
Haughton River and the Short Cut	<ul> <li>Haughton River and waterways joining it, upstream of a line between an F↑B sign near the river's eastern bank (near Big Beach) and an F↑B sign on the opposite side of the river near the north-western tip of Connors Island</li> <li>the channel known as the Short Cut, between Haughton River and Barramundi Creek</li> </ul>	part 9, division 2

1	2	3
Name of regulated waters	Description of regulated waters	Regulating provisions for the waters in chapter 2
Bowling Green Bay (dugong protection area)	<ul> <li>waters within the following boundary—</li> <li>from the northern tip of Cape Cleveland to the northern tip of Cape Bowling Green</li> <li>along the shore to the northern tip of Cape Cleveland</li> <li>waterways adjoining the waters mentioned in item 1</li> </ul>	part 12

1	2	3
Name of regulated waters	Description of regulated waters	Regulating provisions for the waters in chapter 2
Townsville Harbour and Cleveland Bay	<ul> <li>Townsville Harbour between the following lines—         <ul> <li>a line between latitude 19°14.587' south and longitude 146°50.014' east (near the tip of the rocks at the western breakwater) and latitude 19°14.569' south and longitude 146°50.130' east (near the eastern tip of the eastern breakwater)</li> </ul> </li> </ul>	part 9, division 2
	a line between latitude 19°15.009' south and longitude 146°49.740' east (near the landward end of western breakwater of the harbour) and latitude 19°15.017' south and longitude 146°49.084' east	
	<ul> <li>Cleveland Bay, outside Townsville Harbour, within 400m of the mainland shore at low water and between the following lines—</li> <li>a line running north-east from the point on the shore, near the landward end of the oil tanker berth, where the eastern breakwater of Townsville Harbour meets the rock seawall at the breakwater's landward end</li> <li>a line running north-east from Kissing Point  Note—  For item 2, the mainland shore—  (a) at the harbour entrance, is taken to be a line from the seaward tip of the eastern breakwater to the northern tip of the rocks at the north-eastern end of the western breakwater; and</li> <li>(b) is taken to extend to the seaward tip</li> </ul>	
	(b) is taken to extend to the seaward tip of any artificial structure on the shore.	

1	2	3
Name of regulated waters	Description of regulated waters	Regulating provisions for the waters in chapter 2
Cleveland Bay–Magnetic Island (dugong protection area)	<ul> <li>waters within the following boundary and adjoining waterways—</li> <li>from longitude 146°39' east where it intersects the mainland shore to latitude 19°07.87' south where it intersects the coastal 500m line around Magnetic Island</li> <li>along the coastal 500m line around Magnetic Island to where it intersects longitude 146°49.98' east</li> <li>to the intersection of the coastal 500m line around Magnetic Island with longitude 146°51.70' east</li> <li>along the coastal 500m line around Magnetic Island in a south-easterly direction to latitude 19°06.97' south</li> <li>to the northern tip of Cape Cleveland</li> <li>along the mainland shore to longitude 146°39' east</li> </ul>	part 11, division 7
Rollingstone Creek	<ul> <li>waters and adjoining waterways, within the following boundary—</li> <li>from latitude 19°00.13' south, longitude 146°24.02' east to latitude 19°00.05' south, longitude 146°24.30' east to latitude 19°00.18' south, longitude 146°24.62' east</li> <li>to latitude 19°00.56' south, longitude 146°24.73' east</li> <li>to latitude 19°00.82' south, longitude 146°24.56' east</li> <li>along the shore to latitude 19°00.13' south, longitude 146°24.02' east</li> </ul>	part 9, division 2

1	2	3
Name of regulated waters	Description of regulated waters	Regulating provisions for the waters in chapter 2
Victoria Creek	<ul> <li>waters within the following boundary—</li> <li>from the northern tip of the sand spit at the southern bank of Victoria Creek, along the shore to a line running north from the northern tip of the sand spit at the creek's southern bank</li> <li>in a straight line to the northern tip of the sand spit at the southern bank of Victoria Creek</li> </ul>	part 10, division 4
Yanks Jetty at Orpheus Island	FRW-127	part 4, division 2
Gentle Annie Creek	waters within 1km out to sea from the mainland shore between the northern bank of Gentle Annie Creek and a point 1km south along the shore from the creek's southern bank	part 10, division 4
Lucinda to Allingham— Halifax Bay (dugong protection area)	<ul> <li>waters within the following boundary—</li> <li>from the western end of the jetty where it intersects the shore of Lucinda Point along the northern side of the jetty to its seaward end to latitude 18°33'32" south, longitude 146°23'28" east</li> <li>to latitude 18°37'41" south, longitude 146°23'02" east</li> <li>to latitude 18°42'29" south, longitude 146°21'04" east</li> <li>along latitude 18°42'29" south where it intersects the mainland shore near Allingham</li> <li>along the mainland shore to the northern side of the western end of the jetty where it intersects the mainland shore of Lucinda Point</li> </ul>	part 12
	2 waterways adjoining the waters mentioned in item 1	

1	2	3
Name of regulated waters	Description of regulated waters	Regulating provisions for the waters in chapter 2
jetties at Dungeness and Lucinda Point	waters under, or within 100m of, each of the public jetties at Dungeness and Lucinda Point	part 7, division 3, subdivision 3
Herbert River	waters of Herbert River and waterways joining it, upstream of the bridge across the river on the Ingham to Halifax-Bemerside Road	part 9, division 2
Hinchinbrook Channel (all nets)	FRW-220	part 9, division 3
Hinchinbrook Channel (set mesh nets)	<ul> <li>waters within the following boundary—</li> <li>from an F↑B sign at Neames Creek's eastern bank at its eastern entrance, along the shore to the eastern bank of Seaforth Channel</li> </ul>	part 10, division 4
	<ul> <li>north to the shore of Hinchinbrook Island</li> <li>along Hinchinbrook Island's shore to an F↑B sign at Fisherman Point</li> <li>to the F↑B sign at Neames Creek's eastern bank at its eastern entrance</li> </ul>	
Hinchinbrook Channel (fishing apparatus area 1)	waters of Hinchinbrook Channel between the following lines—  • a line from latitude 18°31.57' south, longitude 146°20.23' east (Lucinda Point) to latitude 18°29.09' south, longitude 146°19.61' east (George Point)  • a line from latitude 18°14.82' south, longitude 146°04.20' east (Hecate Point) to latitude 18°13.94' south, longitude 146°01.08' east (the northern bank of Meunga Creek)	part 6, division 4

1	2	3
Name of regulated waters	Description of regulated waters	Regulating provisions for the waters in chapter 2
Hinchinbrook Channel (fishing apparatus area 2)	<ul> <li>Hinchinbrook Channel and waterways joining it, within the following boundary—</li> <li>from an F↑B sign east of Round Hill near the north bank of the unnamed waterway that joins Hinchinbrook Channel (near latitude 18°21.79' south, longitude 146°07.55' east)</li> <li>to an F↑B sign on Hinchinbrook Island near latitude 18°18.76' south, longitude 146°08.77' east</li> <li>along the shore to an F↑B sign at Fisherman Point</li> <li>to an F↑B sign at the eastern bank of Neames Creek (also known as Neames Inlet)</li> <li>along the shore to the F↑B sign at the base of Round Hill</li> </ul>	part 9, division 2
Macushla Point to Forkey's Creek (Hinchinbrook Island)	FRW-211	part 10, division 4
Meunga Creek	Meunga Creek (which flows into Rockingham Bay) and waterways joining it, upstream of a line between F↑B signs near its banks	part 9, division 2
Innisfail (regional waterways)	<ul> <li>the following waterways—</li> <li>Meunga Creek</li> <li>Wreck Creek</li> <li>Dallachy Creek</li> <li>Murray River</li> <li>Tully River</li> <li>Hull River</li> <li>Moresby River</li> </ul>	part 10, division 4

1	2	3			
Name of regulated waters	Description of regulated waters	Regulating provisions for the waters in chapter 2			
Hinchinbrook Island (dugong protection area)	<ul> <li>waters within the following boundary and adjoining waterways—</li> <li>from latitude 18°12.795' south where it intersects the mainland shore to latitude 18°08.507' south, longitude 146°09.828' east</li> <li>to latitude 18°08.517' south where it intersects the coastal 500m line around the Brook Islands</li> <li>along the coastal 500m line around the Brook Islands to its intersection with longitude 146°18.233' east</li> <li>to longitude 146°19.083' east where it intersects the coastal 500m line around Eva Island</li> <li>along that coastal 500m line around Eva Island to its intersection with longitude 146°19.617' east</li> <li>to the eastern tip of Hillock Point, Hinchinbrook Island</li> <li>south easterly to the seaward end of the jetty at Lucinda Point</li> <li>to the western end of the jetty along its northern side where it intersects the mainland shore</li> <li>along the mainland shore to latitude 18°12.795' south where it intersects the mainland shore</li> </ul>	section 114			
Murray River	Murray River (which flows into Rockingham Bay) and waterways joining it, upstream of a line running west across the river through the northern tip of the island at the banks of Bedford Creek				
Richards Island	Richards Island's (also known as Bedarra Island) western and northern foreshore waters and waters within 400m out to sea from the island's shore at low water, between an SF↑B sign at the point known as Twin Monks Rock on the island's west coast, and an SF↑B sign at the area known as Three Sister Rocks at the island's northern tip				

1	2	3			
Name of regulated waters	Description of regulated waters	Regulating provisions for the waters in chapter 2			
Dunk Island	Dunk Island's western foreshore waters and waters within 400m out to sea from the island's shore at low water, between SF B signs at Tappa-ana near the island's south-western tip and Kar-tee at the island's northern tip	part 7, division 3, subdivision 3			
Thompson Point to Flying Fish Point	waters within a boundary from Thompson Point, along the shore to Flying Fish Point (Johnstone River), then in a straight line to Thompson Point	part 10, division 4			
Johnstone River	Johnstone River and waterways joining it, upstream of a line, across the river, passing through the western tip of Banana Island and the western tip of the island known as Bergin Island	part 9, division 2			
Cairns and Port Douglas (regional waterways)	<ul> <li>the following waterways —</li> <li>Mulgrave River</li> <li>Russell River</li> <li>Mutchero Inlet</li> <li>Daintree River</li> <li>Annan River</li> </ul>	part 10, division 4			
Russell River, Mulgrave River and Mutchero Inlet	Russell River, Mulgrave River, Mutchero Inlet, and waterways joining the rivers and inlet, upstream of a line between F <sup>†</sup> B signs at Flirt Point and Constantine Point	part 9, division 2			
Fitzroy Island–High Island	FRW-135	section 61			
Mission Bay	FRW-139 part 4, division 2				
Trinity Inlet	FRW-313	part 9, division 2			

1	2	3			
Name of regulated waters	Description of regulated waters	Regulating provisions for the waters in chapter 2			
Trinity Bay	Trinity Bay and waterways joining it, other than Trinity Inlet, between the following lines—  a line from Stafford Point to the southern landward end of Marlin Jetty at the entrance to Trinity Inlet  a line from False Cape to Taylor Point	part 9, division 2			
Centenary Lakes, Cairns	FRW-137	part 4, division 2			
Barron River area (netting)	waters within 500m out to sea from the shore between a point 1km north along the shore from the northern bank of Barron River and a point 1km along the shore from the river's southern bank				
Barron River (fishing)	Barron River, at the place known as Barron Waters, between F↑B signs on opposite sides of the river near its junction with Stony Creek and near its junction with Camp Oven Creek				
Mossman River area	waters within 500m out to sea from the shore between a point 1km north along the shore from the Mossman River's northern bank and a point 1km south along the shore from the river's southern bank				
Daintree River	Daintree River and waterways joining it, upstream of a line between F↑B signs near its banks  part 9, div				
Bloomfield River	Bloomfield River and waterways joining it, upstream of a line between F B signs near its banks	part 9, division 2			
Annan River	Annan River and waterways joining it, upstream of a line between F\DambaB signs on opposite sides of the river about 800m downstream from the bridge across the river on the Cooktown Developmental Road				
Endeavour River	Endeavour River and waterways joining it, upstream of a line between an F↑B sign about 400m downstream of No. 1 Public Wharf at Cooktown and an F↑B sign on Sachs Spit about 400m north of Point Saunders (also known as St. Patrick's Point)				

1	2	3
Name of regulated waters	Description of regulated waters	Regulating provisions for the waters in chapter 2
Cooktown wharf and nearby pontoons	waters under, or within 100m of, the main wharf at Cooktown and any of the pontoons located just upstream of the wharf	part 7, division 3, subdivision 3
Bizant River,	(a) German Bar Lagoon; and	part 4, division
Princess Charlotte Bay	(b) waters of Bizant River from the road crossing known as German Bar downstream for 2km	2
Bizant River, North Kennedy River and	<ul> <li>the following waters and adjoining waterways—</li> <li>waters of Bizant River upstream of the line of latitude 14°28'57" south</li> </ul>	part 9, division 2
Normanby River	• waters of North Kennedy River upstream of the line of latitude 14°29'40" south	
	• waters of Normanby River upstream of the line of latitude 14°24′08" south	
Mission River, Embley River and Hey River	Mission, Embley and Hey Rivers and waterways joining them, upstream of a line from an F↑B sign at Andoomajettie Point to F↑B signs at Kerr Point and Urquhart Point	part 9, division 2

1	2	3
Name of regulated waters	Description of regulated waters	Regulating provisions for the waters in chapter 2
North Cape York	<ul> <li>waters within the following boundary—</li> <li>from where latitude 10°44.97' south intersects the mainland shore at Fly Point to where longitude 142°37.26' east intersects the southern tip of Albany Island</li> <li>along the southern and western shore of Albany Island to where latitude 10°42.96' south intersects the shore at the island's north-western tip</li> <li>to the navigational light on Eborac Island, approximately at latitude 10°40.95' south and longitude 142°31.96' east</li> <li>to where longitude 142°24.40' east intersects the northern tip of Possession Island</li> <li>along the northern and eastern shores of Possession Island to where longitude 142°23.16' east intersects the shore at the island's southern tip</li> <li>to the intersection of latitude 10°52.87' south with the eastern shore of Woody Wallis Island</li> <li>to where longitude 142°06.56' east intersects the northern shore of Crab Island</li> <li>along the western shore of Crab Island to where longitude 142°06.46' east intersects the shore at the island's southern tip</li> <li>to where latitude 10°59.84' south intersects the mainland shore south of Slade Point</li> <li>along the mainland shore in a northerly and</li> </ul>	section 59
	easterly direction to where latitude 10°44.97' south intersects the mainland shore at Fly Point	

1	2	3
Name of regulated waters	Description of regulated waters	Regulating provisions for the waters in chapter 2
Torres Strait near Hammond Island	<ul> <li>waters within the following boundary—</li> <li>from Turtle Head, Hammond Island, to Hammond Rock</li> <li>to 1n mile east of Menmuir Point, Hammond Island</li> <li>to the northern tip of Kapuda Island</li> <li>to Bruce Point, Hammond Island</li> <li>along the eastern shore of Hammond Island to Turtle Head</li> </ul>	part 4, division 2
Darnley Island	foreshore waters of Darnley Island, Torres Strait west of longitude 143°46'4" east	section 63
Gulf of Carpentaria waters	<ul> <li>the following waters—</li> <li>tidal waters west of longitude 142°31'49" east</li> <li>waterways that flow into the Gulf of Carpentaria south of the intersection of longitude 142°31'49" east with the mainland shore</li> </ul>	part 5, division 3
Port Musgrave and Wenlock River	foreshores and waters within 1km of the western shore of Port Musgrave and Wenlock River at low water mark between latitude 12°05.92' south and latitude 11°57.96' south	part 10, division 5
Pine River Bay	<ul> <li>waters of Pine River Bay east of a line between the F↑B sign on the northern shore of the bay and the F↑B sign on the southern shore of the bay</li> <li>waterways that join the waters mentioned in item 1</li> </ul>	section 74 part 9, division 2

1	2	3		
Name of regulated waters	Description of regulated waters	Regulating provisions for the waters in chapter 2		
Watson River	<ul> <li>Watson River and waterways joining it, upstream of the following line—</li> <li>from the river's southern bank to the eastern tip of Long Island</li> <li>along Long Island's eastern shore to the island's north-eastern tip</li> <li>north along the shore to a point in line with the public boat ramp at Aurukun</li> <li>to the public boat ramp at Aurukun</li> </ul>	part 9, division 2		
Kirke River	waters of Kirke River, and waterways joining it, east of longitude 141°32' east	part 9, division 2		
Chapman River	Chapman River and waterways joining it	part 9, division 2		
Chapman River to Moonkan Creek	foreshore waters and waters within 1km out to sea from low water between an F\Delta B sign about 1km south of the banks of Chapman River and an F\Delta B sign about 1km north of the banks of Moonkan Creek	part 9, division 2		
Moonkan Creek	Moonkan Creek and waterways joining it	part 9, division 2		
Mitchell River	Mitchell River and waterways joining it, upstream of a line between F↑B signs on opposite sides of the river near the banks of West Mottle Creek	part 9, division 2		
South Mitchell River	South Mitchell River and waterways joining it, other than Surprise Creek, between F\B signs near the river's banks and F\B signs near its junction with Surprise Creek	part 4, division 2		
Staaten River	Staaten River and waterways joining it, upstream of the road crossing between Picnic Waterhole and Bayswater Waterhole, near Gailbraith	part 9, division 2		
Gilbert River	Gilbert River and waterways joining it, upstream of the road crossing near Goose Lagoon and Mosquito Waterhole part 9, divis 2			
Bronco's Creek	Bronco's Creek	part 9, division 2		

1	2	3			
Name of regulated waters	Description of regulated waters	Regulating provisions for the waters in chapter 2			
Norman River (downstream)	the part of Norman River downstream of where the Normanton to Karumba water pipeline crosses the river and waterways adjoining that part of the river	part 9, division 2			
	2 waters joining Norman River within the following boundary—				
	from the northern bank of Bronco's Creek to the Fairway Beacon				
	<ul> <li>to the eastern bank of Bynoe River</li> </ul>				
	along the mainland shore to the northern bank of Bronco's Creek				
Norman River (upstream)	the part of Norman River upstream of the bridge across the river on the Normanton to Karumba Road and waterways adjoining that part of the river				
Bynoe River and Little Bynoe River	Bynoe River and waterways joining it upstream of a line running north from the eastern bank of Little Bynoe River	part 9, division 2			
	2 Little Bynoe River and waterways joining it				
Flinders River and Armstrong	1 Flinders River and waterways joining it upstream of a line running east from the northern bank of Armstrong Creek	part 9, division 2			
Creek	2 Armstrong Creek and waterways joining it				
Albert River	Albert River and waterways joining it upstream of a line running east and west from the western bank of Saltwater Arm				
Nicholson River	Nicholson River and waterways joining it, upstream of the shortest line across the river from its eastern bank at the northern mouth of Gaynor Creek				
Gin Arm Creek	Gin Arm Creek and waterways joining it, upstream of the shortest line across the creek from its northern bank at the northern mouth of Wild Horse Creek	part 9, division 2			

1	2	3	
Name of regulated waters	Description of regulated waters	Regulating provisions for the waters in chapter 2	
Wellesley Islands Protected Wildlife Area	<ul> <li>waters within the following boundary—</li> <li>from the intersection of longitude 139° east with the mainland shore to latitude 16°15' south, longitude 139° east</li> <li>to latitude 16°15' south, longitude 140° east</li> <li>to the intersection of longitude 140° east with the mainland shore</li> <li>along the shore to longitude 139° east</li> </ul>	part 10, division 5	
Elizabeth River (Mornington Island)	Elizabeth River and waterways joining it	part 9, division 2	
Sandalwood Place River (Mornington Island)	Sandalwood Place River and waterways joining it	part 9, division 2	

# Schedule 2 Regulated fish declarations

sections 130(1), 131 to 138, 141 to 143 and 694

## Part 1 Preliminary

#### 1 Meaning of symbols used in sch 2

In column 2, for an entry identifying a fish in column 1—

F means the fish is regulated by form; and

G means the fish is regulated by gender or regulated reproductive capacity; and

N means the fish is regulated by number; and

S means the fish is regulated by size; and

V means the fish is regulated by volume; and

W means the fish is regulated by weight.

# Part 2 Fish regulated separately

1	2	3	4
Regulated fish		Regulated form, gender, number, size, volume or weight of fish	Regulated persons and prohibited activities involving regulated fish
Agassiz's glassfish	N	more than 20	a person taking or possessing the fish
amberjack	S	less than 50cm	a person taking or possessing the fish
Aru gudgeon	N	more than 20	a person taking or possessing the fish

1	2	3	4
Regulated fish		Regulated form, gender, number, size, volume or weight of fish	Regulated persons and prohibited activities involving regulated fish
Australian bass	N	more than 2	a person taking or possessing the fish
	S	less than 30cm	a person taking or possessing the fish
Australian lungfish			a person taking or possessing the fish
Australian smelt	N	more than 20	a person taking or possessing the fish
Barcoo grunter	S	less than 30cm	a person taking or possessing the fish
barramundi			a recreational fisher—  (a) taking the fish by using a spear from 6p.m. to 6a.m; or  (b) possessing the fish taken under paragraph (a)
	N	more than 5	a recreational fisher taking or possessing the fish
	S	less than 60cm	a person taking the fish in the Gulf of Carpentaria waters or possessing the fish taken in the waters
	S	less than 58cm	a person taking the fish in waters other than the Gulf of Carpentaria waters or possessing the fish taken in the waters
	S	more than 120cm	a person taking or possessing the fish unless—  (a) the person takes and possesses only 1 fish from a prescribed barramundi waterway; and  (b) the person is not in possession of the barramundi while the person takes fish in waters, other than a prescribed barramundi waterway
barramundi cod			a person taking or possessing the fish
barred grunter	N	more than 20	a person taking or possessing the fish

1	2	3	4
Regulated fish		Regulated form, gender, number, size, volume or weight of fish	Regulated persons and prohibited activities involving regulated fish
barred javelin	F	filleted or the head or tail removed	a recreational fisher possessing the fish on a boat in the Gulf of Carpentaria waters
	F N	more than 20 fillets of the fish	a recreational fisher possessing the fish taken in the Gulf of Carpentaria waters
	N	more than 10	a recreational fisher taking or possessing the fish
	S	less than 40cm	a person taking or possessing the fish
beachworm or part of a beachworm	N	more than 30	a recreational fisher taking or possessing the fish
bêche-de-mer, other than black teatfish	N	more than 5	a recreational fisher taking or possessing the fish
billfish			a person taking or possessing the fish for trade or commerce
black jewfish	N	more than 5	a recreational fisher taking the fish in the Gulf of Carpentaria waters or possessing the fish taken in the waters
	N	more than 2	a recreational fisher taking the fish in waters other than the Gulf of Carpentaria waters or possessing the fish taken in the waters
	N S	more than 2 fish of more than 100cm	a recreational fisher taking the fish in the Gulf of Carpentaria waters or possessing the fish taken in the waters
	S	less than 60cm and more than 120cm	a person taking the fish in the Gulf of Carpentaria waters or possessing the fish taken in the waters
	S	less than 75cm	a person taking the fish in waters other than the Gulf of Carpentaria waters or possessing the fish taken in the waters

1	2	3	4
Regulated fish		Regulated form, gender, number, size, volume or weight of fish	Regulated persons and prohibited activities involving regulated fish
blacklip pearl oyster	S	less than 9cm	a person taking or possessing the fish
blackmast	N	more than 20	a person taking or possessing the fish
blackspotted rockcod	S	less than 38cm and more than 120cm	a person taking or possessing the fish
black teatfish			a recreational fisher taking or possessing the fish
bloodworm or part of a bloodworm	N	more than 50	a recreational fisher taking or possessing the fish
Bloomfield River cod			a person taking or possessing the fish
blue catfish	N	more than 20	a person taking or possessing the fish
bluespotted coral trout	F	the fish in a form other than—  (a) whole; or  (b) gilled and gutted  Note—  See also section 151 (Form of regulated coral reef fin fish for extended licensed charter fishing trip).	a person possessing the fish on a boat
	S	less than 50cm or more than 80cm	a person taking or possessing the fish

1	2	3	4
Regulated fish		Regulated form, gender, number, size, volume or weight of fish	Regulated persons and prohibited activities involving regulated fish
blue swimmer crab	N	more than 100	a person taking the fish—
			(a) for trade or commerce under a licence on which is written the fishery symbol 'M1', 'M2' or 'T5'; and
			(b) in the Moreton Bay (whole) waters or waterways adjoining the waters
	N	more than 500 (see also note 3)	for each continuous period of fishing of 7 days, or part of 7 days—a person taking the fish for trade or commerce under a licence on which is written the fishery symbol 'T1', 'T2', 'T5', 'T6', 'T7', 'T8' or 'T9' in waters other than the following—
			(a) Moreton Bay (whole) waters;
			(b) waterways adjoining the waters mentioned in paragraph (a)
	F	the crab with its carapace separated from the body	a person possessing the fish
	G	female blue swimmer crab	a person taking or possessing the fish
	S	less than 11.5cm	a person taking or possessing the fish
blue threadfin	N	more than 20	a recreational fisher taking the fish in the Gulf of Carpentaria waters or possessing the fish taken in the waters
	N	more than 10	a recreational fisher taking the fish in waters other than the Gulf of Carpentaria waters or possessing the fish taken in the waters
	S	less than 40cm	a person taking or possessing the fish
bony bream	N	more than 20	a person taking or possessing the fish

1	2	3	4
Regulated fish		Regulated form, gender, number, size, volume or weight of fish	Regulated persons and prohibited activities involving regulated fish
boofhead catfish	N	more than 20	a person taking or possessing the fish
Cairns rainbowfish	N	more than 20	a person taking or possessing the fish
camouflage grouper	S	less than 50cm or more than 70cm	a person taking or possessing the fish
Celebes flathead goby	N	more than 20	a person taking or possessing the fish
chinaman fish			a person taking or possessing the fish
coal grunter	N	more than 20	a person taking or possessing the fish
cobia	N	more than 2	a recreational fisher taking or possessing the fish
	S	less than 75cm	a person taking or possessing the fish
a regulated cod, rockcod or grouper, other than camouflage grouper, flowery rockcod, greasy rockcod or Maori rockcod	S	less than 38cm	a person taking or possessing the fish
concave flathead goby	N	more than 20	a person taking or possessing the fish

1	2	3	4
Regulated fish		Regulated form, gender, number, size, volume or weight of fish	Regulated persons and prohibited activities involving regulated fish
a regulated coral reef fin fish	F	dead fish unless the pectoral fin has been removed from the fish	a recreational fisher possessing the fish on a boat
	F	a form, other than—  (a) whole; or  (b) gilled and gutted; or  (c) filleted  Note—  See also section 151 (Form of regulated coral reef fin fish for extended licensed charter fishing trip).	a person possessing the fish on a commercial fishing boat subject to the regulated fish declaration under the entry below for filleted regulated coral reef fin fish
	F	filleted  Note—  See also section 151 (Form of regulated coral reef fin fish for extended licensed charter fishing trip).	a person possessing the fish on a commercial fishing boat unless the fish has been filleted under a filleting permit under the Coral Reef Plan

1	2	3	4
Regulated fish		Regulated form, gender, number, size, volume or weight of fish	Regulated persons and prohibited activities involving regulated fish
a regulated coral reef fin fish, other than bluespotted coral trout	F	the fish in a form other than—  (a) whole; or  (b) gilled and gutted  Note—  See also section 151 (Form of regulated coral reef fin fish for extended licensed charter fishing trip).	1 a recreational fisher possessing the fish on a boat 2 item 1 does not apply to the fish in the form of a fillet if— (a) the fillet is at least 40cm long; and (b) all the skin of the fillet is attached to the fillet
a regulated coral reef fin fish, other than regulated common coral trout or redthroat emperor	F	live fish	a recreational fisher possessing the fish on a boat unless the fisher intends to display the fish in an aquarium
a regulated coral trout	F	live fish	a recreational fisher possessing the fish on a boat
a regulated coral trout, other than bluespotted coral trout	S	less than 38cm	a person taking or possessing the fish

1	2	3	4
Regulated fish		Regulated form, gender, number, size, volume or weight of fish	Regulated persons and prohibited activities involving regulated fish
crab	F	a claw of a crab separated from the crab's body	a person possessing the crab's claw for trade or commerce or selling the crab's claw unless the person also possesses or has sold—  (a) the crab's body, including the carapace, intact; and  (b) the other claw, if the crab was taken with 2 claws
	F	a claw of a crab separated from the crab's body	a recreational fisher possessing the crab's claw unless the fisher also possesses the crab's body, including the carapace, intact
	F	crab meat	a person possessing the crab meat
crimson snapper	S	less than 40cm	a person taking or possessing the fish
deepwater bug	F	the bug with its carapace damaged or separated from the body	a person possessing the fish on a boat
	F	bug-meat	a person possessing the fish on a boat
	G	an egg bearing female	a person possessing the fish
	G	a female from which the eggs have been removed	a person possessing the fish on a commercial fishing boat
	S	less than 7.5cm	a person taking or possessing the fish
delicate blue eye	N	more than 20	a person taking or possessing the fish
desert goby	N	more than 20	a person taking or possessing the fish
diamondscale mullet	N	more than 20	a recreational fisher taking or possessing the fish
	S	less than 30cm	a person taking or possessing the fish

1	2	3	4
Regulated fish		Regulated form, gender, number, size, volume or weight of fish	Regulated persons and prohibited activities involving regulated fish
Dorab wolf herring	N	more than 10	a recreational fisher taking or possessing the fish
dusky flathead	N	more than 5	a recreational fisher taking or possessing the fish
	S	less than 40cm or more than 75cm	a person taking or possessing the fish
eel	S	less than 30cm	a person taking or possessing the fish
elongate glassfish	N	more than 20	a person taking or possessing the fish
a regulated emperor, other than longnose emperor, spangled emperor or redthroat emperor	S	less than 25cm	<ul> <li>a person taking or possessing the fish, unless the person—</li> <li>(a) takes the fish for trade or commerce under a licence on which is written the fishery symbol 'A1' or 'A2'; or</li> <li>(b) possesses the fish taken under paragraph (a)</li> </ul>
a species of regulated emperor, other than redthroat emperor	N	more than 5 (see also note 1)	a recreational fisher taking or possessing the fish
empire gudgeon	N	more than 20	a person taking or possessing the fish
fimbriate gudgeon	N	more than 20	a person taking or possessing the fish

1	2	3	4
Regulated fish		Regulated form, gender, number, size, volume or weight of fish	Regulated persons and prohibited activities involving regulated fish
fin fish other than regulated coral reef fin fish	F	the fish with the skin removed  Note—  See also section 153 (Form of other particular fin fish for extended licensed charter fishing trip).	a recreational fisher possessing the fish on a boat
	F	the fish divided into portions in a way that does not allow an inspector to count the number of the fish reasonably easily	a recreational fisher possessing the fish
firetail gudgeon	N	more than 20	a person taking or possessing the fish
flagtail glassfish	N	more than 20	a person taking or possessing the fish
flathead other than dusky flathead	N	more than 5	a recreational fisher taking or possessing the fish
	S	less than 30cm	a person taking or possessing the fish
flathead gudgeon	N	more than 20	a person taking or possessing the fish
flowery rockcod	S	less than 50cm or more than 70cm	a person taking or possessing the fish
flyspecked hardyhead	N	more than 20	a person taking or possessing the fish
freshwater catfish	S	less than 35cm	a person taking or possessing the fish
freshwater longtom	N	more than 20	a person taking or possessing the fish
garfish	N	more than 50	a recreational fisher taking or possessing the fish

1	2	3	4
Regulated fish		Regulated form, gender, number, size, volume or weight of fish	Regulated persons and prohibited activities involving regulated fish
giant clam			a person taking or possessing the fish
giant queenfish	N	more than 5	a recreational fisher taking the fish in waters other than the Gulf of Carpentaria waters or possessing the fish taken in the waters
	S	less than 50cm	a person taking or possessing the fish
Gilbert's grunter	N	more than 20	a person taking or possessing the fish
golden flathead goby	N	more than 20	a person taking or possessing the fish
goldenline whiting	S	less than 23cm	a person taking or possessing the fish
golden perch	N	more than 10	a person taking or possessing the fish
	S	less than 30cm	a person taking or possessing the fish
golden snapper	N	more than 10	a recreational fisher taking the fish in the Gulf of Carpentaria waters or possessing the fish taken in the waters
	N	more than 5	a recreational fisher taking the fish in waters other than the Gulf of Carpentaria waters or possessing the fish taken in the waters
	S	less than 35cm	a person taking or possessing the fish
goldlip pearl oyster	S	less than 13cm or more than 23cm	a person taking or possessing the fish
goldspotted rockcod	S	less than 38cm and more than 120cm	a person taking or possessing the fish
grass emperor	N	more than 10	a recreational fisher taking or possessing the fish
	S	less than 30cm	a person taking or possessing the fish

1	2	3	4
Regulated fish		Regulated form, gender, number, size, volume or weight of fish	Regulated persons and prohibited activities involving regulated fish
greasy rockcod	S	less than 38cm or more than 100cm	a person taking or possessing the fish
green snail	W	less than 280g	a person taking or possessing the fish
grey mackerel	N	more than 5	a recreational fisher taking or possessing the fish
	N	more than 15	if the prescribed commercial catch for the fish in waters east of longitude 142°31'49" is more than 250 tonnes—a person taking the fish for trade or commerce in, or possessing the fish taken for trade or commerce in, the waters
	S	less than 60cm	a person taking or possessing the fish
grey reef shark	F	the fish, or its tail or fins if its tail or any of its fins are removed from the body	a person possessing the fish, or the tail or fins of the fish on a boat
	F	filleted	a person possessing the fish on a boat
	N	more than 1	a person taking or possessing the fish for trade or commerce
guitarfish	F	the fish, or its tail or fins if its tail or any of its fins are removed from the body	a person possessing the fish, or the tail or fins of the fish on a boat
	F	filleted	a person possessing the fish on a boat
helmet shell			a person taking or possessing the fish
highfin catfish	N	more than 20	a person taking or possessing the fish
humphead Maori wrasse			a person taking or possessing the fish

1	2	3	4
Regulated fish		Regulated form, gender, number, size, volume or weight of fish	Regulated persons and prohibited activities involving regulated fish
hussar	N	more than 10 (see also note 1)	a recreational fisher taking or possessing the fish
	S	less than 25cm	a person taking or possessing the fish
prescribed jobfish	S	less than 38cm	a person taking or possessing the fish
jungle perch			a person taking or possessing the fish if the person is in possession of a spotted flagtail
	N	more than 1	a person taking or possessing the fish if the prohibition on taking the fish under the regulated fish declaration above does not apply
	S	more than 35cm	a person taking or possessing the fish
king threadfin	N	more than 5	a recreational fisher taking or possessing the fish
	S	less than 60cm	a person taking or possessing the fish
Lake's carp gudgeon	N	more than 20	a person taking or possessing the fish
leathery grunter	N	more than 20	a person taking or possessing the fish
longfin eel	S	less than 30cm	a person taking or possessing the fish
longnose emperor	S	less than 38cm	a person taking or possessing the fish
Lorentz grunter	N	more than 20	a person taking or possessing the fish
luderick	N	more than 10	a recreational fisher taking or possessing the fish
	S	less than 30cm	a person taking or possessing the fish
Macleay's glassfish	N	more than 20	a person taking or possessing the fish

1	2	3	4
Regulated fish		Regulated form, gender, number, size, volume or weight of fish	Regulated persons and prohibited activities involving regulated fish
mahi mahi	N	more than 5	a recreational fisher taking or possessing the fish
	S	less than 50cm	a person taking or possessing the fish
mangrove jack	N	more than 5	a recreational fisher taking or possessing the fish in waters other than the Gulf of Carpentaria waters
	N	more than 5	a person taking the fish in the Gulf of Carpentaria waters
	S	less than 35cm	a person taking or possessing the fish
mantis shrimp	V	more than 0.0153m³	a person taking or possessing the fish if—  (a) the fish has been taken under a licence on which is written the fishery symbol 'T1', 'T2', 'T5', 'T6', 'T7', 'T8' or 'T9'; and  (b) the fish has been taken in the Moreton Bay (whole) waters or waterways adjoining the waters; and  (c) the fish is frozen  a person taking or possessing the fish if—  (a) the fish has been taken under a licence on which is written the fishery symbol 'T1', 'T2', 'T5', 'T6', 'T7', 'T8' or 'T9'; and  (b) the fish has been taken in the Moreton Bay (whole) waters or waterways adjoining the waters; and
Maari raalsaad	6	loss than 45cm	(c) the fish is not frozen
Maori rockcod	S	less than 45cm	a person taking or possessing the fish
Marjorie's hardyhead	N	more than 20	a person taking or possessing the fish

1	2	3	4
Regulated fish		Regulated form, gender, number, size, volume or weight of fish	Regulated persons and prohibited activities involving regulated fish
Mary River cod			1 a person taking the fish unless—  (a) the person is a recreational fisher and takes only 1 of the fish in waters upstream of the following dams—  • Bill Gunn  • Cressbrook  • Hinze  • Lake Clarendon  • Maroon  • Moogerah
			<ul> <li>North Pine</li> <li>Somerset</li> <li>Wivenhoe; and</li> <li>(b) the fish is more than 50cm</li> <li>a person possessing the fish unless the fish is taken under item 1(a) and complies with item 1(b)</li> </ul>
Midgley's carp gudgeon	N	more than 20	a person taking or possessing the fish
Moreton Bay bug	F	the bug with its carapace damaged or separated from the body	a person possessing the fish on a boat
	F	bug-meat	a person possessing the fish on a boat
	S	less than 7.5cm	a person taking or possessing the fish

1	2	3	4
Regulated fish		Regulated form, gender, number, size, volume or weight of fish	Regulated persons and prohibited activities involving regulated fish
mud crab	F	the crab with its carapace separated from the body	a person possessing the fish
	N	more than 10	a recreational fisher taking or possessing the fish
	G	female mud crab	a person taking or possessing the fish
	S	less than 15cm	a person taking or possessing the fish
Mueller's glassfish	N	more than 20	a person taking or possessing the fish
Mulgrave goby	N	more than 20	a person taking or possessing the fish
mulloway	N	more than 2	a recreational fisher taking or possessing the fish
	S	less than 75cm	a person taking or possessing the fish
Murray cod	N	more than 2	a person taking or possessing the fish in the waters of the Murray–Darling Drainage Division
	S	less than 60cm or more than 110cm	a person—  (a) taking the fish in the waters of the Murray–Darling Drainage Division; or  (b) possessing the fish taken in the waters mentioned in paragraph (a)
Northern bluefin tuna			a person taking or possessing the fish for trade or commerce
Northern purplespotted gudgeon	N	more than 20	a person taking or possessing the fish

1	2	3	4
Regulated fish		Regulated form, gender, number, size, volume or weight of fish	Regulated persons and prohibited activities involving regulated fish
Northern saratoga			a person taking or possessing the fish if the person is in possession of a Southern saratoga
	N	more than 1	a person taking or possessing the fish if the prohibition on taking the fish under the regulated fish declaration above does not apply
	S	less than 50cm	a person taking or possessing the fish
Northern whiting	S	less than 23cm	a person taking or possessing the fish
Obbes' catfish	N	more than 20	a person taking or possessing the fish
octopus	V	more than 0.0612m³ (see also note 3)	for each continuous period of fishing of 7 days, or part of 7 days—a person possessing the fish if—
			(a) the fish has been taken under a licence on which is written the fishery symbol 'M1', 'M2', 'T1', 'T2', 'T5', 'T6', 'T7', 'T8' or 'T9'; and
			(b) the fish is frozen
	V	more than 66L (see also note 3)	for each continuous period of fishing of 7 days, or part of 7 days—a person possessing the fish if—
			(a) the fish has been taken under a licence on which is written the fishery symbol 'M1', 'M2', 'T1', 'T2', 'T5', 'T6', 'T7', 'T8' or 'T9'; and
			(b) the fish is not frozen
ornate rainbowfish	N	more than 20	a person taking or possessing the fish

1	2	3	4
Regulated fish		Regulated form, gender, number, size, volume or weight of fish	Regulated persons and prohibited activities involving regulated fish
oyster			a person taking or possessing the oyster unless—
			(a) the person eats the oyster where the person took it; or
			(b) the oyster has been grown under an authority or a development approval for prescribed aquaculture development; or
			(c) the person takes the oyster for trade or commerce under a licence on which is written the fishery symbol 'O'; or
			(d) possesses the oyster taken under paragraph (c)
Pacific blue eye	N	more than 20	a person taking or possessing the fish
Pacific shortfin eel	S	less than 30cm	a person taking or possessing the fish
paddletail			a person taking or possessing the fish
painted crayfish	S	carapace less than 90mm and tail less than 115mm	a person taking or possessing the fish
a species of regulated parrotfish	N	more than 5 (see also note 1)	a recreational fisher taking or possessing the fish
Parroviion	S	less than 25cm	a person taking or possessing the fish, unless the person—
			(a) takes the fish for trade or commerce under a licence on which is written the fishery symbol 'A1' or 'A2'; or
			(b) possesses the fish taken under paragraph (a)
pearl perch	N	more than 5 (see also note 2)	a recreational fisher taking or possessing the fish
	S	less than 35cm	a person taking or possessing the fish

1	2	3	4
Regulated fish		Regulated form, gender, number, size, volume or weight of fish	Regulated persons and prohibited activities involving regulated fish
pennyfish	N	more than 20	a person taking or possessing the fish
pigfish	S	less than 25cm	<ul> <li>a person taking or possessing the fish, other than—</li> <li>(a) a person taking the fish for trade or commerce under a licence on which is written the fishery symbol 'A1' or 'A2'; or</li> <li>(b) a person possessing the fish taken under paragraph (a)</li> </ul>
pikey bream	S	less than 23cm	a person taking the fish before 1 March 2010 or possessing the fish taken before that day
	S	less than 25cm	a person taking the fish on or after 1 March 2010 or possessing the fish taken on or after that day
pipefish	N	more than 50	a person taking or possessing the fish
poreless gudgeon	N	more than 20	a person taking or possessing the fish
potato rockcod			a person taking or possessing the fish
prawn	V	more than 10L	a recreational fisher taking or possessing the fish
	F	prawns with the head or other part removed	a recreational fisher possessing the fish
Queensland groper			a person taking or possessing the fish
red bass			a person taking or possessing the fish

1	2	3	4
Regulated fish		Regulated form, gender, number, size, volume or weight of fish	Regulated persons and prohibited activities involving regulated fish
redbreast Maori wrasse	S	less than 25cm	<ul> <li>a person taking or possessing the fish, unless the person—</li> <li>(a) takes the fish for trade or commerce under a licence on which is written the fishery symbol 'A1' or 'A2'; or</li> <li>(b) possesses the fish taken under paragraph (a)</li> </ul>
red champagne lobster	G	an egg bearing female	a person possessing the fish
	S	less than 7.5cm	a person taking or possessing the fish
redclaw	G	a female carrying eggs or young	a person taking the fish in the following waters (redclaw waters) or possessing the fish taken in the waters—  (a) the Gulf of Carpentaria Drainage Division;  (b) waters within the following river basins in the east coast drainage division—  • Hann (with the river basin reference number 1050)  • Jacky Jacky  • Lockhart  • Normanby  • Olive  • Pascoe  • Stewart
	N	more than 40	a person taking or possessing the fish in redclaw waters
	F	alive	a person using the fish as live bait in non-tidal waters other than the waters mentioned in schedule 10D, part 1
red emperor	S	less than 55cm	a person taking or possessing the fish

1	2	3	4
Regulated fish		Regulated form, gender, number, size, volume or weight of fish	Regulated persons and prohibited activities involving regulated fish
redthroat emperor	N	more than 8 (see also note 1)	a recreational fisher taking or possessing the fish
	S	less than 38cm	a person taking or possessing the fish
	F	live fish	a recreational fisher possessing the fish on a boat
Rendahl's catfish	N	more than 20	a person taking or possessing the fish
river blackfish			a person taking or possessing the fish
Roman-nose goby	N	more than 20	a person taking or possessing the fish
saddletail snapper	S	less than 40cm	a person taking or possessing the fish
sailfin glassfish	N	more than 20	a person taking or possessing the fish
samsonfish	S	less than 50cm	a person taking or possessing the fish
sandtiger shark			a person taking or possessing the fish
sand whiting	S	less than 23cm	a person taking or possessing the fish
saucer scallop	F N S	scallop meat that has been removed from the shell  more than the threshold percentage of 7% of fish less than	a person possessing the fish on a boat unless—  (a) the fish were processed on a commercial fishing boat in the waters mentioned in the East Coast Trawl Plan, schedule 3; and  (b) the licence for the boat is a 'T1' licence under the East Coast Trawl Plan; and  (c) the person in control of the boat is a commercial fisher  a person taking, possessing or selling the fish

1	2	3	4
Regulated fish		Regulated form, gender, number, size, volume or weight of fish	Regulated persons and prohibited activities involving regulated fish
sawfish			a person taking or possessing the fish
scaleless goby	N	more than 20	a person taking or possessing the fish
scaly jewfish	S	less than 45cm	a person taking or possessing the fish
school mackerel	N	more than 10	a recreational fisher taking or possessing the fish
	S	less than 50cm	a person taking or possessing the fish
sea mullet	N	more than 20	a recreational fisher taking or possessing the fish
	S	less than 30cm	a person taking or possessing the fish
sevenspot archerfish	N	more than 20	a person taking or possessing the fish
shark mackerel	N	more than 10	a recreational fisher taking or possessing the fish
	S	less than 50cm	a person taking or possessing the fish

1	2	3	4
Regulated fish		Regulated form, gender, number, size, volume or weight of fish	Regulated persons and prohibited activities involving regulated fish
shark (other than grey reef shark, white tip reef shark, speartooth shark, white shark and sandtiger shark) or ray (other	F	the fish divided into portions in a way that does not allow an inspector to count the number of the fish reasonably easily	a person possessing the fish on a boat
than guitarfish and shovelnose ray)	F	the fish, or its tail or fins unless its tail and all of its fins are secured to the body	a person possessing the fish taken in waters east of longitude 142°31'49" east unless the person is acting under a commercial fishing boat licence on which is written the fishery symbols—  (a) 'N1', 'N2', 'N4', 'N10', 'K1', 'K2', 'K3', 'K4', 'K5', 'K6', 'K7' or 'K8'; and  (b) 'S'
	F	the fin or tail separated from the body of the fish	a person possessing the fin or tail on a boat unless the person also possesses, on the boat, the body of the fish from which the fin or tail was taken
	F	filleted	a person possessing the fish taken in waters east of longitude 142°31'49" east unless the person is acting under a commercial fishing boat licence on which is written the fishery symbols—  (a) 'N1', 'N2', 'N4', 'N10', 'K1', 'K2', 'K3', 'K4', 'K5', 'K6', 'K7' or 'K8'; and  (b) 'S'

1	2	3	4
Regulated fish		Regulated form, gender, number, size, volume or weight of fish	Regulated persons and prohibited activities involving regulated fish
	N	more than 1	a recreational fisher taking or possessing the fish
	N	more than 4	a person taking the fish while acting under a licence on which is written the fishery symbol 'L1', 'L2', 'L3' or 'L8', unless the person is also acting under a licence on which is written the fishery symbol 'S'  if the prescribed commercial catch for the fish in waters north of latitude 24°30' south and east of longitude 142°31'49" east is more than 480t—a person taking the fish in, or possessing the fish taken in, the waters while acting under a licence on which is written the fishery symbol 'L2', 'L3' or 'L8'  if the prescribed commercial catch for the fish in waters south of latitude 24°30' south is more than 120t—a person taking the fish in, or possessing the fish taken in, the waters while acting under a licence on which is written the fishery symbol 'L1' or 'L8'

1	2	3	4
Regulated fish		Regulated form, gender, number, size, volume or weight of fish	Regulated persons and prohibited activities involving regulated fish
	N	more than 10	a person taking the fish while acting under a licence on which is written the fishery symbol 'N1', 'N2', 'N4', 'N10', 'K1', 'K2', 'K3', 'K4', 'K5', 'K6', 'K7' or 'K8', unless the person is also acting under a licence on which is written the fishery symbol 'S'
			if the prescribed commercial catch for the fish in waters north of latitude 24°30' south and east of longitude 142°31'49" east is more than 480t—a person taking the fish in, or possessing the fish taken in, the waters while acting under a licence on which is written the fishery symbol 'N1', 'N2', 'N4', 'N10', 'K1', 'K2', 'K3', 'K4', 'K5', 'K6', 'K7' or 'K8'
			if the prescribed commercial catch for the fish in waters south of latitude 24°30' south is more than 120t—a person taking the fish in, or possessing the fish taken in, the waters while acting under a licence on which is written the fishery symbol 'N1', 'N2', 'N4', 'N10', 'K1', 'K2', 'K3', 'K4', 'K5', 'K6', 'K7' or 'K8'
	S	more than 150cm or interdorsal length more than 60cm	a person taking or possessing the fish, unless the person is acting under a licence on which is written—  (a) the fishery symbols—  (i) 'N1', 'N2', 'N4', 'N10', 'K1', 'K2', 'K3', 'K4', 'K5', 'K6', 'K7' or 'K8'; and  (ii) 'S'; or  (b) the fishery symbol 'N3' or 'N9'

1	2	3	4
Regulated fish		Regulated form, gender, number, size, volume or weight of fish	Regulated persons and prohibited activities involving regulated fish
shovel-nosed lobster	F	the bug with its carapace damaged or separated from the body	a person possessing the fish on a boat
	F	bug-meat	a person possessing the fish on a boat
	G	an egg bearing female	a person possessing the fish
	G	a female from which the eggs have been removed	a person possessing the fish on a commercial fishing boat
	S	less than 7.5cm	a person taking or possessing the fish
shovelnose ray	F	the fish, its tail or fins if its tail or any of its fins are removed from the body	a person possessing the fish, tail or fins on a boat
	F	filleted	a person possessing the fish on a boat
silver catfish	N	more than 20	a person taking or possessing the fish
silver cobbler	N	more than 20	a person taking or possessing the fish
silver javelin	N	more than 10	a recreational fisher taking or possessing the fish
	S	less than 30cm	a person taking or possessing the fish

1	2	3	4	
Regulated fish		Regulated form, gender, number, size, volume or weight of fish	Regulated persons and prohibited activities involving regulated fish	
silver perch			a person—  (a) taking the fish in the waters of the Paroo River Basin or Warrego River Basin, other than waters on privately owned land that are not part of a waterway; or  (b) or possessing the fish taken under paragraph (a)	
	S	less than 30cm	a person taking or possessing the fish	
sleepy cod	N	more than 20	a person taking or possessing the fish	
slipper lobster	G	egg bearing slipper lobster	a person taking or possessing the fish	
	N	more than 20 (see also note 3)	for each continuous period of fishing of 7 days, or part of 7 days—a person taking the fish for trade or commerce under a licence on which is written the fishery symbol 'T1' or 'T2' in waters other than the following—  (a) Moreton Bay (whole) waters;  (b) waterways adjoining the waters mentioned in paragraph (a)	
smallhead grunter	N	more than 20	a person taking or possessing the fish	

1	2	3	4
Regulated fish		Regulated form, gender, number, size, volume or weight of fish	Regulated persons and prohibited activities involving regulated fish
smooth bug	F	the bug with its carapace damaged or separated from the body	a person possessing the fish on a boat
	F	bug-meat	a person possessing the fish on a boat
	G	an egg bearing female	a person possessing the fish
	G	a female from which the eggs have been removed	a person possessing the fish on a commercial fishing boat
	S	less than 10.5cm	a person taking or possessing the fish
snakehead gudgeon	N	more than 20	a person taking or possessing the fish
snapper	N	more than 5 (see also note 2)	a recreational fisher taking or possessing the fish
	S	less than 35cm	a person taking or possessing the fish
sooty grunter	S	less than 28cm	a person taking or possessing the fish
Southern bluefin tuna			a person taking or possessing the fish for trade or commerce
Southern purplespotted gudgeon	N	more than 20	a person taking or possessing the fish

1	2	3	4
Regulated fish		Regulated form, gender, number, size, volume or weight of fish	Regulated persons and prohibited activities involving regulated fish
Southern saratoga			a person taking or possessing the fish if the person is in possession of a Northern saratoga
	N	more than 1	a person taking or possessing the fish if the prohibition on taking the fish under the regulated fish declaration above does not apply
	S	less than 50cm	a person taking or possessing the fish
Southern shortfin eel	S	less than 30cm	a person taking or possessing the fish
spangled emperor	S	less than 45cm	a person taking or possessing the fish
spangled perch	N	more than 20	a person taking or possessing the fish
spanish mackerel	F	dead spanish mackerel unless the pectoral fin has been removed from the fish	a recreational fisher possessing the fish on a boat
	N	more than 3 (see also note 2)	a recreational fisher taking or possessing the fish
	S	less than 75cm	a person taking or possessing the fish

1	2	3	4
Regulated fish		Regulated form, gender, number, size, volume or weight of fish	Regulated persons and prohibited activities involving regulated fish
spanner crab	G	an egg-bearing female	a person taking or possessing the fish
	N	more than 20	a recreational fisher taking or possessing the fish
	S	a carapace less than 10cm if the carapace is not damaged	a person taking or possessing the fish
	S	a sternite less than 3.7cm if the carapace is separated from the body or damaged	a person taking or possessing the fish
speartooth shark			a person taking or possessing the fish
speckled goby	N	more than 20	a person taking or possessing the fish
spiny crayfish			a person taking or possessing the fish
spotted blue eye	N	more than 20	a person taking or possessing the fish
spotted flagtail			a person taking or possessing the fish if the person is in possession of a jungle perch
	N	more than 1	a person taking or possessing the fish if the prohibition on taking the fish under the regulated fish declaration above does not apply
	S	more than 35cm	a person taking or possessing the fish

1	2	3	4	
Regulated fish		Regulated form, gender, number, size, volume or weight of fish	Regulated persons and prohibited activities involving regulated fish	
spotted mackerel	N	more than 50	if the prescribed commercial catch for the fish is not more than 100t—a person using a commercial fishing net to take the fish for trade or commerce or possessing the fish taken in that way	
	N	more than 15	if the prescribed commercial catch for the fish is more than 100t—a person using a commercial fishing net to take the fish for trade or commerce or possessing the fish taken in that way	
	N	more than 15	a person taking or possessing the fish for trade or commerce if the prescribed commercial catch for spotted mackerel is more than 140t	
	N	more than 5	a recreational fisher taking or possessing the fish	
	S	less than 60cm	a person taking or possessing the fish	
square blotch goby	N	more than 20	a person taking or possessing the fish	
striped gudgeon	N	more than 20	a person taking or possessing the fish	
stripey snapper	S	less than 25cm	a person taking or possessing the fish	
a species of regulated surgeonfish	N	more than 5 (see also note 1)	a recreational fisher taking or possessing the fish	
surgeomism	S	less than 25cm	a person taking or possessing the fish, unless the person—	
			(a) takes the fish for trade or commerce under a licence on which is written the fishery symbol 'A1' or 'A2'; or	
			(b) possesses the fish taken under paragraph (a)	

1	2	3	4	
Regulated fish		Regulated form, gender, number, size, volume or weight of fish	Regulated persons and prohibited activities involving regulated fish	
swallowtail dart	N	more than 30	a recreational fisher taking or possessing the fish	
	S	less than 30cm	a person taking or possessing the fish	
a species of regulated sweetlip	N	more than 5 (see also note 1)	a recreational fisher taking or possessing the fish	
	S	less than 25cm	a person taking or possessing the fish, unless the person—	
			(a) takes the fish for trade or commerce under a licence on which is written the fishery symbol 'A1' or 'A2'; or	
			(b) possesses the fish taken under paragraph (a)	
tailor	N	more than 20 a recreational fisher taking or posset the fish		
	S	less than 30cm	a person taking the fish before 1 March 2010 or possessing the fish taken before that day	
	S	less than 35cm	a person taking the fish on or after 1 March 2010 or possessing the fish taken on or after that day	
	W	more than 30kg	a person taking or possessing the fish for trade or commerce if the prescribed commercial catch for tailor is more than 120t	
tank goby	N	more than 20	a person taking or possessing the fish	
tarwhine	S	less than 23cm	a person taking the fish before 1 March 2010 or possessing the fish taken before that day	
	S	less than 25cm	a person taking the fish on or after 1 March 2010 or possessing the fish taken on or after that day	

1	2	3	4	
Regulated fish		Regulated form, gender, number, size, volume or weight of fish	Regulated persons and prohibited activities involving regulated fish	
teraglin	N	more than 5	a recreational fisher taking or possessing the fish	
	S	less than 38cm	a person taking or possessing the fish	
threadfin rainbowfish	N	more than 20	a person taking or possessing the fish	
three-spotted crab	G	egg bearing female	a person taking or possessing the fish	
	S	less than 10cm	a person taking or possessing the fish	
trevally (other than queenfish, swallowtail dart and yellowtail kingfish)	N	more than 20	a recreational fisher taking or possessing the fish	
tripletail Maori wrasse	S	less than 25cm	a person taking or possessing the fish, unless the person—	
			(a) takes the fish for trade or commerce under a licence on which is written the fishery symbol 'A1' or 'A2'; or	
			(b) possesses the fish taken under paragraph (a)	
trochus	S	less than 8cm or more than 12.5cm	a person taking or possessing the fish	

1	2	3	4
Regulated fish		Regulated form, gender, number, size, volume or weight of fish	Regulated persons and prohibited activities involving regulated fish
tropical rocklobster	F	live tropical rocklobster	a recreational fisher possessing the fish on a boat
	F	dead tropical rocklobster if the central flap of the tail is not removed or punched with a hole of at least 10mm in diameter	a recreational fisher possessing the fish
	G	egg bearing or tar spot tropical rocklobster	a person taking or possessing the fish
a species of regulated tropical snapper or seaperch, other than crimson snapper, hussar, lavender snapper, paddletail, red bass, rosy snapper or saddletail snapper	N	more than 5 (see also note 1)	a recreational fisher taking or possessing the fish
regulated tropical snapper or seaperch, other than a prescribed jobfish, chinaman fish, crimson snapper, hussar, paddletail, red bass, red emperor, saddletail snapper or stripey snapper	S	less than 25cm	<ul> <li>a person taking or possessing the fish, unless the person—</li> <li>(a) takes the fish for trade or commerce under a licence on which is written the fishery symbol 'A1' or 'A2'; or</li> <li>(b) possesses the fish taken under paragraph (a)</li> </ul>
trumpeter whiting	N	more than 50	a recreational fisher taking or possessing the fish
trumpet shell			a person taking or possessing the fish

1	2	3	4
Regulated fish		Regulated form, gender, number, size, volume or weight of fish	Regulated persons and prohibited activities involving regulated fish
wahoo	N	more than 2	a recreational fisher taking or possessing the fish
	S	less than 75cm	a person taking or possessing the fish
Welch's grunter	S	less than 30cm	a person taking or possessing the fish
western carp gudgeon	N	more than 20	a person taking or possessing the fish
white shark			a person taking or possessing the fish unless the person takes or possesses the fish under an agreement with the State for taking, tagging or disposing of the fish
whitetip reef shark	F	the fish, its tail or fins if its tail or any of its fins are removed from the body	a person possessing the fish, tail or fins on a boat
	F	filleted	a person possessing the fish on a boat
	N	more than 1	a person taking or possessing the fish for trade or commerce
a species of regulated wrasse, other than anchor tuskfish, blackspot tuskfish, blue tuskfish, purple tuskfish, humphead Maori wrasse or Venus tuskfish	N	more than 5 (see also note 1)	a recreational fisher taking or possessing the fish
a species of regulated wrasse, other than pigfish, redbreast Maori wrasse or tripletail Maori wrasse	S	less than 30cm	a person taking or possessing the fish

1	2	3	4
Regulated fish		Regulated form, gender, number, size, volume or weight of fish	Regulated persons and prohibited activities involving regulated fish
yabby	N	more than 100	a person taking or possessing the fish
	G	a female carrying eggs or young	<ul> <li>a person taking the fish in the following waters or possessing the fish taken in the waters—</li> <li>Bulloo–Bancannia Drainage Division</li> <li>Lake Eyre Drainage Division</li> <li>Murray–Darling Drainage Division</li> <li>the following river basins in the east coast drainage division—</li> <li>Belyando</li> <li>Dawson</li> <li>Isaac</li> </ul>
	F	alive	a person using the fish as live bait in non-tidal waters other than the waters mentioned in schedule 10D, part 2
yellowfin bream	S	less than 23cm	a person taking the fish before 1 March 2010 or possessing the fish taken before that day
	S	less than 25cm	a person taking the fish on or after 1 March 2010 or possessing the fish taken on or after that day
yellowtail kingfish	N	more than 2	a recreational fisher taking or possessing the fish
	S	less than 60cm	a person taking or possessing the fish

## Part 3

# Fish regulated by number separately and in combination

1	2	3	4
Regulated fish		Regulated number of fish	Regulated persons and prohibited activities involving regulated fish
albacore, fanfish, longtail tuna, pomfret or skipjack tuna or any combination of these fish	N	more than 10	a person taking or possessing the fish for trade or commerce
amberjack or samsonfish or a combination of these fish	N	more than 2	a recreational fisher taking or possessing the fish
anchor tuskfish, blackspot tuskfish, blue tuskfish, purple tuskfish or Venus tuskfish or a combination of these fish	N	more than 6 (see also note 1)	a recreational fisher taking or possessing the fish
banded rainbowfish, black banded rainbowfish, crimson spotted rainbowfish, Eastern rainbowfish, Lake Eacham rainbowfish, McCulloch's rainbowfish, Murray River rainbowfish or any combination of these fish	N	more than 50	a person taking or possessing the fish
Barcoo grunter or silver perch or Welch's grunter or any combination of these fish	N	more than 5	a person taking or possessing the fish
bigeye tuna or yellowfin tuna or a combination of these fish	N	more than 2	a person taking or possessing the fish for trade or commerce
bivalve mollusc or gastropod (other than oysters) or a combination of these fish	N	more than 50	a recreational fisher taking or possessing the fish
catfish (with eel-like tails) in the genera <i>Neosiluroides</i> , <i>Neosilurus</i> or <i>Tandanus</i> or a combination of any fish in any of the genera	N	more than 5	a person taking or possessing the fish

1	2	3	4
Regulated fish		Regulated number of fish	Regulated persons and prohibited activities involving regulated fish
fish of a species of cherabin or any combination of fish of these species	N	more than 10	a person taking or possessing the fish
a particular regulated cod or grouper, or blackspotted rockcod or goldspotted rockcod, or any combination of regulated cod or grouper, or blackspotted rockcod or goldspotted rockcod	N	more than 5 (see also note 2)	a recreational fisher taking or possessing the fish
a particular regulated coral trout or any combination of regulated coral trout	N	more than 7 (see also note 1)	a recreational fisher taking or possessing the fish
crimson snapper or saddletail snapper or any combination of these fish	N	more than 9 (see also note 1)	a recreational fisher taking or possessing the fish
guitarfish or shovelnose ray or a combination of these fish	N	more than 5	a person taking or possessing the fish for trade or commerce
goldenline whiting, Northern whiting or sand whiting or any combination of these fish	N	more than 30	a recreational fisher taking or possessing the fish
khaki grunter or sooty grunter or a combination of these fish	N	more than 10	a person taking or possessing the fish
lavender snapper or rosy snapper or any combination of these fish	N	more than 8 (see also note 1)	a recreational fisher taking or possessing the fish
longfin eel, Pacific shortfin eel, Southern shortfin eel or any combination of these fish	N	more than 10	a recreational fisher taking or possessing the fish
pikey bream, tarwhine or yellowfin bream or a combination of these fish	N	more than 30	a recreational fisher taking or possessing the fish

#### Notes—

- 1 The regulated number of the fish is subject to section 150 (Extended number for regulated coral reef fin fish). Also, see chapter 3, part 4, division 1 (Declaration and regulation of total number of regulated coral reef fin fish).
- 2 The regulated number of the fish is subject to section 152 (Extended number for other particular fin fish).
- 3 Under a regulated fish declaration that mentions this note—
  - (a) fish in excess of the number or volume stated for the fish are declared to be regulated fish, if the duration of the period of fishing is not more than 7 days; and
  - (b) fish in excess of 3 times the number or volume stated for the fish are declared to be regulated fish, if the duration of the period of fishing is more than 14 but not more than 21 days.

#### Schedule 3 Declared fish habitat areas

sections 615(1), 616, 617(1) and 619(1)

1	2
Area name and fish habitat area plan no.	Particular areas included in or excluded from the declared fish habitat area
Annan River FHA-049	<ul> <li>The declared fish habitat area includes the following—</li> <li>the tidal land and waters of lot 68 on plan BS87</li> <li>the esplanade adjacent to lot 253 on plan BK15762 that is within the outer boundary shown on the plan.</li> <li>The declared fish habitat area excludes the following—</li> <li>the area 80m upstream and downstream from the centre line of the new Cooktown Development Road Bridge that crosses the river</li> <li>the area under, and within, 50m of the boat ramp on the northern side of Annan River</li> </ul>
	• the road adjacent to lot 29 on CP896317.

1	2
Area name and fish habitat area plan no.	Particular areas included in or excluded from the declared fish habitat area
Baffle Creek FHA-031	The declared fish habitat area includes the tidal land within conservation parks on lot 511 on plan NPW571 and lot 154 on plan FD752.  The declared fish habitat area excludes the following—  • lot 73 on plan FD391  • lot 46 on plan FD268  • lot 85 on plan FD963  • lot 114 on plan FD1124  • lot 115 on plan FD1124  • the area 50m either side of the line that links the closest points of lot 3 on RP90442 and lot 81 on plan FD485  • the area 50m upstream and 50m downstream from the line joining the centres of Ferry Road and Boat Ramp Road across Baffle Creek  • the area 50m upstream and 50m downstream from the middle of the existing bridge on Hills Road that crosses Oyster Creek  • the area 50m upstream and 50m downstream from the middle of the existing causeway on Taunton Road that crosses Oyster Creek.
Barr Creek FHA-035	The declared fish habitat area includes the following—  lot 147 on plan NR4789  lot 49 on plan N157300.  The declared fish habitat area includes the following—
FHA-044 (Revision 1)	<ul> <li>lot 102 on SP115933</li> <li>tidal lands on lot 284 on CI4227, lot 115 on CI4228 and lot 329 on RP893174.</li> <li>The declared fish habitat area excludes the following—</li> <li>lots 593 and 594 on plan CI3002</li> <li>lot 265 on plan CI3220.</li> </ul>
Beelbi FHA-030 (Revision 1)	The declared fish habitat area excludes the part of lot 25 on plan NPW541 that is not tidal land.

1	2
Area name and fish habitat area plan no.	Particular areas included in or excluded from the declared fish habitat area
Bohle River FHA-027	The declared fish habitat area includes the tidal land on the following—  • lot 69 on plan EP2023  • lot 474 on plan OL357.  The declared fish habitat area excludes the part of lot 505 on plan NPW529 that is not tidal land.
Bowling Green Bay FHA-007	The declared fish habitat area excludes land within the following lots that is not tidal land—  • lot 2 on plan VCL38596 (Bray Islet)  • lot 3 on plan VCL38596 (Bare Islet)  • lots 4 to 7 on plan VCL38596 (Bald Islet)  • lot 1 on plan VCL38321 (Sand Island).
Broad Sound FHA-047	The declared fish habitat area excludes the area within 5m either side of the shortest line between lot 13 on plan MC108 and lot 5 on RP889520 at either end of the corridor as shown on the fish habitat area plan for the declared fish habitat area.
Burdekin FHA-005	The declared fish habitat area includes the part of lot 2727 on plan PH1250 that is within the outer boundary shown on the plan.  The declared fish habitat area excludes the areas under or within 50m of the boat ramps at the following places—  the northern side of Ocean Creek  the northern side of Plantation Creek  the northern side of Hell Hole Creek  the southern side of Groper Creek  the eastern side of Yellow Gin Creek  Wallace's Landing on the western side of Yellow Gin Creek  the eastern side of Molongle Creek.
Burrum FHA-029	The declared fish habitat area includes the following—  • lot 20 on plan CK3227  • lot 75 on plan CK3132.  The declared fish habitat area excludes the parts of lots 53 and 65 on plan C37398 that are not tidal land.

1	2
Area name and fish habitat area plan no.	Particular areas included in or excluded from the declared fish habitat area
Cape Palmerston— Rocky Dam FHA-048 Cattle Creek FHA-026	<ul> <li>The declared fish habitat area excludes the following—</li> <li>lot 3 on plan USL 39270 (Taffy Island)</li> <li>the part of lot 4 on plan USL 39270 that is not tidal land</li> <li>the part of lot 801 on plan NPW8 that is not tidal land.</li> <li>The declared fish habitat area includes the following—</li> <li>lot 479 on plan OL223</li> <li>the part of the Cattle Creek Esplanade between Sinclaire Road and the prolongation of the south-western boundary of lot 10 on plan CAR124284.</li> <li>The declared fish habitat area excludes the following—</li> </ul>
	<ul> <li>the part of lot 123 on plan NPW597 that is within the outer boundary shown on the plan</li> <li>Bridges Road.</li> </ul>
Cawarral Creek FHA-050	<ul> <li>The declared fish habitat area excludes the following—</li> <li>the area within 30m of the centre line of the trunk water main shown on the plan</li> <li>the area under, or within 50m of, the boat ramp on the northern side of Cawarral Creek</li> <li>the area under, or within 50m of, the boat ramp on the southern side of Cawarral Creek</li> <li>the esplanade adjacent to lot 5 on plan LN1927.</li> </ul>
Cleveland Bay FHA-071	The declared fish habitat area includes lot 66 on EP1755.
Colosseum Inlet FHA-037	<ul> <li>The declared fish habitat area includes the following—</li> <li>the tidal land of the part of lot 4 on plan FD841442 that is within the outer boundary shown on the plan</li> <li>lots 5, 6, 9 and 11 on plan FD841442</li> <li>lot 10 on plan FD841442 other than the part of the lot that is described on the plan as 'Exclusion Area'.</li> <li>The declared fish habitat area excludes the following—</li> <li>lot 697 on plan NPW443 and the esplanades surrounding the lot</li> <li>the esplanade along the eastern boundary of lot 21 on SP114462 and the south-eastern boundary of lot 4450 on plan PH2277</li> <li>lot 1 on USL43258.</li> </ul>

1	2
Area name and fish habitat area plan no.	Particular areas included in or excluded from the declared fish habitat area
Coombabah FHA-016	
Coomera FHA-023	<ul> <li>The declared fish habitat area includes the following—</li> <li>the part of lot 91 on plan WD3199 that is within the outer boundary shown on the plan</li> <li>the tidal land on the part of lot 84 on plan WD814529 that is within the outer boundary shown on the plan.</li> </ul>
Corio Bay FHA-067	<ul> <li>The declared fish habitat area includes the following—</li> <li>the parts of lot 130 on plan NPW811 that is tidal land as indicated on the plan as areas 'A' and 'B'</li> <li>the part of lot 130 on plan NPW811 indicated on the plan as area 'C'</li> <li>lots 9 to 14 on plan PS104.</li> </ul>
Currumbin Creek FHA-020	The declared fish habitat area includes lots 260 and 261 on plan WD5078.
Dallachy Creek FHA-042	The declared fish habitat area excludes the part of lot 771 on plan NPW437 that is not tidal land.
Deception Bay FHA-013	
Edgecumbe Bay FHA-069	
Eight Mile Creek FHA-063	

1	2
Area name and fish habitat area plan no.	Particular areas included in or excluded from the declared fish habitat area
Elliott River FHA-052	<ul> <li>The declared fish habitat area includes the following—</li> <li>lot 192 on plan CK2206</li> <li>the part of the esplanade adjoining the southern and eastern boundaries of lot 192 on plan CK2206 that is within the outer boundary shown on the plan</li> <li>the part of the esplanade adjoining the eastern boundaries of lot 11 on RP171643, lot 7 on RP909282 and lot 8 on RP93267, that is within the outer boundary shown on the plan.</li> <li>The declared fish habitat area excludes the following—</li> <li>lot 21 on plan C371349</li> <li>the area within 15m of the centre line of the water supply pipeline between Elliott Heads and Riverview.</li> </ul>
Escape River FHA-060	
Eurimbula FHA-038	The declared fish habitat area excludes the land within lot 35 on plan NPW865 that is not tidal land within the outer boundary shown on the fish habitat area plan for the area.
Fitzroy River FHA-072	
Fraser Island FHA-053	
Half Moon Creek FHA-033	<ul> <li>The declared fish habitat area includes the following—</li> <li>lot 34 on SP113641</li> <li>the part of lot 50 on plan USL9567 that is within the outer boundary shown on the plan.</li> </ul>
Halifax FHA-024	The declared fish habitat area includes the part of lot 408 on CP91644 that is within the outer boundary shown on the plan.  The declared fish habitat area excludes the following—  the parts of lot 15 on plan USL39609 and lot 72 on plan CWL1870 that are not tidal land  Halifax–Lucinda Point Road
	<ul> <li>Gentle Annie Creek Road</li> <li>the small parcels shown and described on the plan as 'area A'.</li> </ul>

1	2
Area name and fish habitat area plan no.	Particular areas included in or excluded from the declared fish habitat area
Hay's Inlet FHA-012	<ul> <li>The declared fish habitat area excludes the following—</li> <li>the area (the <i>excluded area</i>) of Hay's Inlet between the prolongation across the inlet of the northern and southern boundaries of lot 23 on RP210075</li> <li>the area within 20m of the excluded area.</li> </ul>
Hinchinbrook FHA-028	The declared fish habitat area includes the following—  • lot 1 on plan CWL1111  • lot 165 on plan CWL3150  • the part of lot 18 on plan NPW529 within the outer boundary shown on the plan.
Hull River FHA-046	The declared fish habitat area excludes the land within lot 113 on plan NPW631 that is not tidal land within the outer boundary shown on the fish habitat area plan for the area.

1	2
Area name and fish habitat area plan no.	Particular areas included in or excluded from the declared fish habitat area
Jumpinpin– Broadwater FHA–021	The declared fish habitat area includes the following—  (a) the esplanade surrounding lot 4 on plan WD2140;  (b) the following lots—  • lot 6 on plan WD2107  • lot 4 on plan WD3007;  (c) the parts of the following lots that are within the outer boundary shown on the plan—  • lot 91 on plan WD3199  • lots 273 to 275 on plan WD131  • lots 264 and 266 on plan WD132  • lot 17 on plan SL8399  • lot 262 on plan W31252  • lot 271 on plan WD3598.  The declared fish habitat area excludes—  (a) the land within the following lots that is not tidal land within the outer boundary shown on the fish habitat area plan for the area—  • lot 408 on plan NPW645  • lot 1 on plan USL32128  • lot 3 on plan USL32129; and  (b) the following—  • lot 21 on W31475  • lots 243, 244 and 245 on plan WD31330  • lot 1 on plan AP7164  • the small parcels shown and described on the plan as 'area A'
	<ul> <li>the area, identified on the plan as 'Exclusion for Access', with a width of 50m and a length of 160m, running from the most northern tip of lot 10 on plan WD3007 along the north-eastern boundary of the lot.</li> </ul>
Kauri Creek FHA-055	

1	2
Area name and fish habitat area plan no.	Particular areas included in or excluded from the declared fish habitat area
Kinkuna FHA-002	The declared fish habitat area excludes the national park land that is not tidal land within the outer boundary shown on the fish habitat area plan for the area.
Kippa-Ring FHA-014	
Kolan River FHA-032	The declared fish habitat area includes the following—  • the tidal land on lot 49 on CP844223 within the outer boundary shown on the fish habitat area plan for the area  • lot 189 on plan CK3500.  The declared fish habitat excludes the land within the following lots that is not tidal land within the outer boundary shown on the fish habitat area plan for the area—  • lot 10 on plan USL43099  • lot 12 on plan USL43095  • lots 17, 19, 20 and 26 on plan USL38977  • lot 27 on plan USL43085  • lot 59 on CP892216  • lot 66 on plan CK2294  • lot 90 on plan C37415.
Maaroom FHA-056	
Margaret Bay (Wuthathi) FHA-070 (Revision 1)	
Maroochy FHA-008	<ul> <li>The declared fish habitat area includes the following—</li> <li>the parts of the road and esplanade that are north of Channel Island and within the outer boundary shown on the plan</li> <li>the tidal land on lot 721 on plan CG5072 (Chambers Island).</li> </ul>
Meunga Creek FHA-040	
Midge FHA-001	The declared fish habitat area excludes land on Gould Island, Midge Island, Cave Island and Pigeon Island, that is not tidal land.
Moreton Banks FHA-015	

1	2
Area name and fish habitat area plan no.	Particular areas included in or excluded from the declared fish habitat area
Morning Inlet-Bynoe River FHA-062	
Murray River FHA-009	
Myora–Amity Banks FHA–017	The declared fish habitat area includes lot 152 on plan SL806436.
Nassau River FHA-059	
Noosa River FHA-051 (Revision 2)	The declared fish habitat area includes the tidal land within the following lots—  • lot 35 on plan MCH4795  • lots 140 and 144 to 148 on plan MCH4796  • lot 168 on CP849516  • lot 307 on plan MCH4551  • lots 34 and 35 on plan MCH5214.  The declared fish habitat area excludes the following—  • lots 55 and 386 on plan MCH1667  • the land within lot 21 on plan NPW659 and lot 3 on plan USL30873 that is not tidal land within the outer boundary shown on the fish habitat area plan for the area.  The declared fish habitat area includes the following—  • lots 181 and 384 on plan CWL3001  • the bed and banks of the waterway on the part of lot 382 on SP136985 that is within the outer boundary shown on the plan.
Peel Island FHA-010	The declared fish habitat area excludes land within lot 12 on plan VCL32998 that is not tidal land.
Pimpama FHA-022	The declared fish habitat area includes lots 88 and 89 on plan WD6507.
Princess Charlotte Bay FHA-043	The declared fish habitat area excludes the part of lot 16 on plan NPW365 that is not tidal land.  The declared fish habitat area includes the part of lot 10 on plan SD19 that is shown within the boundary of the declared fish habitat area.

1	2
Area name and fish habitat area plan no.	Particular areas included in or excluded from the declared fish habitat area
Pumicestone Channel FHA-011	<ul> <li>the national park land that is not tidal land within the outer boundary shown on the fish habitat area plan for the area</li> <li>the area at Ningi within 50m of the outer boundary, between the eastern boundary of lot 9 on RP161631 and the outer boundary shown on the plan as '208°abt880m'</li> <li>the area at Toorbul within 50m of the outer boundary, between the northern prolongation of the western side of Freeman Road and the eastern prolongation of the southern side of Karissma Drive</li> <li>the area at Donnybrook within 50m of the outer boundary, between a prolongation of the eastern boundary of lot 39 on plan C31845 and a prolongation of the northern-most boundary of lot 3 on RP132579</li> <li>the area at Roys within the low water mark and the outer boundary, between 2 lines drawn parallel to and 500m either side of a prolongation of the western boundary of lot 2 on RP98188.</li> </ul>
Repulse FHA-004	<ul> <li>The declared fish habitat area excludes the following—</li> <li>the national park land that is not tidal land within the outer boundary shown on the fish habitat area plan for the area</li> <li>the area within 200m of the outer boundary, between 200m north and 200m south of the main building of the Newry Island Resort on Newry Island</li> <li>the area between the outer boundary and the midstream line of Victor Creek and points 200m either side of the boat ramp (near Seaforth) marked 'A' on the plan</li> <li>the area within 200m of a line running north-west from the northernmost point of Skull Knob to the nearest point of the outer boundary then along the outer boundary at St. Helens Beach to a point 1km west of Carpet Snake Point.</li> </ul>
Rodds Harbour FHA-036	
Sand Bay FHA-006 (Revision 1)	

1	2
Area name and fish habitat area plan no.	Particular areas included in or excluded from the declared fish habitat area
Seventeen Seventy-Round Hill FHA-018	
Silver Plains FHA-057	The declared fish habitat area includes the part of lot 10 on plan SD19 that is shown within the boundary of the declared fish habitat area.
Staaten–Gilbert FHA–06	
Starcke River (Ngulun) FHA-068	The declared fish habitat area includes the land within lot 18 on SP104580 that is tidal land within the outer boundary shown on the fish habitat area plan for the area.
	The declared fish habitat area excludes the following—  lot 7 on CP892329
	• the 150m x 350m area at the mouth of the Starcke River shown and described on the plan as 'Future Exclusion Area'.
Susan River FHA-054	The declared fish habitat area excludes the area shown on the plan as 'Mooring Area' adjacent to lot 54 on plan MCH5147.
Tallebudgera Creek FHA–019	The declared fish habitat area includes lot 94 on plan WD6256.
Temple Bay FHA-058	<ul> <li>The declared fish habitat area includes the following—</li> <li>the part of the esplanade that is shown within the boundary of the declared fish habitat area</li> <li>the part of lot 152 on SP171834 that is tidal land south of latitude 12°20'25" and within the boundary of the declared fish habitat area.</li> </ul>
Tin Can Inlet FHA–064	

1	Particular areas included in or excluded from the declared fish habitat area	
Area name and fish habitat area plan no.		
Trinity Inlet FHA-003 (Revision 2)	The declared fish habitat area includes the following—	
	(a) the following lots—	
	• lots 1 to 4 on plan C19823	
	• lot 51 on plan NR3159	
	• lot 92 on plan NR3051	
	• lot 155 on plan NR4561	
	• lot 153 on plan NR4373	
	• lot 36 on plan AP7416;	
	(b) the parts of the following lots that are within the outer boundary shown on the plan—	
	• lot 1 on RP736304	
	• lots 40, 41 and 771 on SP113657	
	• lot 14 on SP122867	
	• lot 2 on plan AP3510	
	• lot 12 on plan AP3442	
	• lot 146 on SP129134	
	• lot 45 on plan AP3448.	

1	2		
Area name and fish habitat area plan no.	Particular areas included in or excluded from the declared fish habitat area		
Trinity Inlet FHA-003 (Revision 2) (continued)	The declared fish habitat area excludes—  (a) the following—  • lot 1 on RP783634  • lot 1 on PER 5481  • the area within 10m of the centre line of the vehicular track from Airport Avenue to the Sand Stockpile on lot 1 on RP736304  • the Sand Stockpile on lot 1 on RP736304  • the area within 10m of the centre line of the vehicular track that crosses lot 151 on NR4172; and  (b) the following esplanades—  • the esplanade adjacent to lot 1 on RP736304 and Airport Avenue  • the esplanade on the northern side of Pine Creek  • the esplanade adjacent to lot 34 on plan USL9876  • the esplanade adjacent to part of lot 111 on plan NR7962  • the esplanade adjacent to lot 158 on plan NR5877; and  (c) the following roads—  • the roads on the eastern and southern sides of Simmonds Creek  • the road on the eastern side of Middle Creek.		
Tully River FHA-045	<ul> <li>The declared fish habitat area includes the following—</li> <li>lot 116 on plan CWL2112</li> <li>that part of lot 234 on plan CWL1830 within the outer boundary show on the fish habitat area plan for the area.</li> </ul>		
West Hill FHA-039	The declared fish habitat area includes the part of lot 1 on plan PER3963 that is tidal land.  The declared fish habitat area excludes the part of lot 156 on plan NPW878 that is not tidal land within the outer boundary shown on the fish habitat area plan for the area.		

1	2
Area name and fish habitat area plan no.	Particular areas included in or excluded from the declared fish habitat area
Wreck Creek FHA-041	The declared fish habitat area excludes the lands that are not tidal on lot 771 on plan NPW437 within the outer boundary shown on the fish habitat area plan for the area.
Yorkey's Creek FHA-034 (Revision 1)	The declared fish habitat area includes the following—  • lot 105 on plan AP7001  • lot 139 on plan NR3818.  The declared fish habitat area excludes the land within the following lots that is not tidal land within the outer boundary shown on the fish habitat area plan for the area—  • lot 75 on plan USL9604  • lot 12 on plan USL9940  • lot 16 on plan USL9940.

#### Schedule 4 Declared diseases

section 622(1)

#### Part 1 Bacteria

bacterial kidney disease (*Renibacterium salmoninarum*)
enteric redmouth disease (*Yersinia ruckeri* Hagerman strain)
enteric septicaemia of catfish (*Edwardsiella ictaluri*)
furunculosis (*Aeromonas salmonicida* subsp *salmonicida*)
necrotising hepatopancreatitis
piscirickettsiosis (*Piscirikettsia salmonis*)
withering syndrome of abalone (*Candidatus* enohaliotis californiensis)

## Part 2 Fungi

crayfish plague (Aphanomyces astaci)

#### Part 3 Parasites

bonamiosis (*Bonamia exitosus*)
bonamiosis (*Bonamia ostrea*)
bonamiosis (*Bonamia* sp.)
gyrodactylosis (*Gyrodactylus salaris*)
marteiliosis (*Marteilia refringens*)

mikrocytosis (Mikrocytos mackini)
MSX disease (Haplosporidium nelsoni)
perkinsosis (Perkinsus marinus)
SSO disease (Haplosporidium costale)
whirling disease (Myxobolus cerebralis)

#### Part 4 Pests

Asian bag mussel (*Musculista senhousia*) Asian green mussel (*Perna viridis*)

#### Part 5 Viruses

akoya oyster disease
baculoviral midgut gland necrosis virus
channel catfish virus disease (CCVD)
epizootic haematopoietic necrosis virus (EHN)
infectious haematopoietic necrosis virus (IHN)
infectious hypodermal and hematopoietic necrosis virus
(IHHNV)
infectious pancreatic necrosis virus (IPN)
infectious salmon anaemia virus (ISA)
iridovirosis

Oncorhynchus masou virus (OMV)
red sea bream iridoviral disease
spring viraemia of carp virus (SVC)

taura syndrome virus tetrahedral baculovirosis (*Baculovirus penaei*) viral haemorrhagic septicaemia virus (VHS) white spot syndrome virus yellowhead disease virus

# Schedule 5 Glossary of scientific names for particular coral reef fin fish species

section 6(1), schedule 11, part 2 definitions regulated cod or grouper, regulated coral reef fin fish, regulated coral trout, regulated emperor, regulated parrotfish, regulated surgeonfish, regulated sweetlip, regulated tropical snapper or seaperch and regulated wrasse

#### Part 1 Particular cod and grouper

Column 1 Column 2
Common name Scientific name
barramundi cod Cromileptes altivelis

bar rockcod Epinephelus ergastularius and

Epinephelus septemfasciatus

bass groper

birdwire rockcod

blacksaddle rockcod

blacktip rockcod

bluelined rockcod

bluespotted rockcod

brinephelus merra

Epinephelus howlandi

Epinephelus fasciatus

Cephalopholis formosa

Cephalopholis cyanostigma

brownbarred rockcod Cephalopholis boenak

camouflage grouper Epinephelus polyphekadion

Chinaman rockcod

Epinephelus rivulatus

Epinephelus morrhua

coral grouper

Epinephelus corallicola

coral rockcod

Cephalopholis miniata

dot-head rockcod

eightbar grouper

Epinephelus octofasciatus

flagtail rockcod

Cephalopholis urodeta

flowery rockcod Epinephelus fuscoguttatus
foursaddle grouper Epinephelus spilotoceps
greasy rockcod Epinephelus tauvina
hapuku Polyprion oxygeneios
highfin grouper Epinephelus maculatus
leopard rockcod Cephalopholis leopardus
longfin rockcod Epinephelus quoyanus

Maori rockcod Epinephelus undulatostriatus

radiant rockcod Epinephelus radiatus
peacock rockcod Cephalopholis argus
potato rockcod Epinephelus tukula

purple rockcod Epinephelus cyanopodus
Queensland groper Epinephelus lanceolatus
redmouth rockcod Aethaloperca rogaa

sixband rockcod

Sixbar grouper

Sixbar groupe

specklefin grouper Epinephelus ongus

strawberry rockcod Cephalopholis spiloparaea
thinspine grouper Gracila albomarginata
tomato rockcod Cephalopholis sonnerati
whitelined rockcod Anyperodon leucogrammicus
whitespotted grouper Epinephelus coeruleopunctatus

wirenet rockcod Epinephelus hexagonatus yellowspotted rockcod Epinephelus areolatus

#### Part 2 Particular coral trout

Column 1 Column 2

Common name Scientific name

barcheek coral trout Plectropomus maculatus
bluespotted coral trout Plectropomus laevis
common coral trout Plectropomus leopardus

coral trout *Plectropomus* spp. and *Variola* spp.

passionfruit coral trout Plectropomus areolatus
vermicular cod Plectropomus oligacanthus
white-edge coronation trout Variola albimarginata

yellowedge coronation trout Variola louti

#### Part 3 Particular emperor

Column 1 Column 2

Common name Scientific name

bigeye seabream Monotaxis grandoculis collar seabream Gymnocranius audleyi

goldspot seabream Gnathodentex aureolineatus

longnose emperor Lethrinus olivaceus

miscellaneous emperor, other than Lethrinus spp., other than Lethrinus

grass emperor laticaudis

Mozambique seabream Wattsia mossambica

orangespotted emperor Lethrinus erythracanthus

orangestriped emperor Lethrinus obsoletus ornate emperor Lethrinus ornatus

paddletail seabream Gymnocranius euanus spotcheek emperor Lethrinus rubrioperculatus

redspot emperor Lethrinus lentjan

Column 1 Column 2

Common name Scientific name

redthroat emperor Lethrinus miniatus

Robinson's seabream Gymnocranius grandoculis

seabream Gymnocranius spp.
spangled emperor Lethrinus nebulosus
threadfin emperor Lethrinus genivittatus

thumbprint emperor Lethrinus harak

variegated emperor

yellowlip emperor

yellowtail emperor

Lethrinus variegatus

Lethrinus xanthochilus

Lethrinus atkinsoni

#### Part 4 Fusilier

Column 1 Column 2

Common name Scientific name

fusilier family Caesionidae

#### Part 5 Particular parrotfish

Column 1 Column 2

Common name Scientific name

bicolour parrotfish Cetoscarus bicolor

bumphead parrotfish Bolbometopon muricatum

miscellaneous parrotfish family Scaridae

#### Part 6 Particular surgeonfish

Column 1 Column 2
Common name Scientific name

surgeonfish Acanthurus spp. and Ctenochaetus

spp.

unicornfish Naso spp. and Prionurus spp.

#### Part 7 Particular sweetlip

Column 1 Column 2

Common name Scientific name

miscellaneous sweetlip *Plectorhinchus* spp. painted sweetlip *Diagramma labiosum* 

# Part 8 Particular tropical snapper and seaperch

Column 1 Column 2

Common nameScientific namebigeye snapperLutjanus lutjanusblack-and-white snapperMacolor niger

blackspot snapper Lutjanus fulviflamma

blacktail snapper Lutjanus fulvus
bluestriped snapper Lutjanus kasmira
brownstripe snapper Lutjanus vitta

Chinamanfish Symphorus nematophorus crimson snapper Lutjanus erythropterus

Column 1 Column 2

Common name Scientific name

darktail snapper Lutjanus lemniscatus fiveline snapper Lutjanus quinquelineatus

flame snapper Etelis coruscans

goldband snapper Pristipomoides multidens and

Pristipomoides typus

green jobfish Aprion virescens hussar Lutjanus adetii

lavender snapper Pristipomoides sieboldii

Maori snapper Lutjanus rivulatus midnight snapper Macolor macularis

miscellaneous jobfish and snapper,

other than mangrove jack and

golden snapper

*Aphareus* spp., *Etelis* spp.,

*Pristipomoides* spp., and *Lutjanus* 

spp., other than *Lutjanus* 

argentimaculatus and Lutjanus

iohnii

Moses snapper Lutjanus russelli

onespot snapper Lutjanus monostigma

paddletail Lutjanus gibbus red bass Lutjanus bohar red emperor Lutjanus sebae

Pristipomoides filamentosus rosy snapper

Etelis carbunculus ruby snapper saddletail snapper Lutjanus malabaricus sailfin snapper Symphorichthys spilurus

smalltooth jobfish Aphareus furca

stripey snapper Lutjanus carponotatus

#### Part 9 Particular wrasse

Column 1 Column 2
Common name Scientific name

anchor tuskfish

Choerodon anchorago
blackspot tuskfish

Choerodon schoenleinii
blue tuskfish

Choerodon cyanodus
humphead Maori wrasse

Cheilinus undulatus

pigfish Bodianus spp.

purple tuskfish Choerodon cephalotes
redbreast Maori wrasse Cheilinus fasciatus
tripletail Maori wrasse Cheilinus trilobatus
Venus tuskfish Choerodon venustus

#### Schedule 6

### Glossary of scientific names for particular fish other than regulated coral reef fin fish

sections 6(2), 152(2), 623(1), 624(2) and 638(3)

#### Part 1 Noxious fish

Column 2 Column 1 Common name Scientific name aba aba Gymnarchus niloticus African butter catfish Schilbe mystus African lungfish Protopterus annectens African pike Hepsetus odoe African pike-characin, tubenose fish of the subfamily Ichthyborinae poacher, fin eater American gar, alligator gar, Lepisosteus spp., Atractosteus spp. armoured gar angler, catfish, frogmouth catfish, Chaca chaca squarehead catfish banded jewelfish Hemichromis fasciatus banded sunfish, spotted sunfish family Centrachidae bighead carp Aristichthys nobilis blackchin tilapia Sarotherodon melanotheron melanotheran bluegill Lepomis spp. bottlenose, cornish jack Mormyrops anguilloides bowfin Amia calva brook stickleback Culaea inconstans candiru catfish, parasitic catfish, family Trichomycteridae

carp

pencil catfish

Cyprinus carpio

catla Catla catla

chameleon goby, striped goby Tridentiger trigonocephalus

Chinese swordfish Psephurus gladius

Chinese weatherfish, weatherloach Misgurnus anguillicaudatus

climbing perch Anabas testudineus

copper mahseer Neolissochilus hexagonolepis

electric catfish *Malapterurus* spp.

electric eel Electrophorus electricus

European catfish, wels catfish Silurus spp.

flatnose catfish, dwarf giraffe Anaspidoglanis macrostomus

catfish

forktail lates

fourspine stickleback
freshwater minnow
gambusia, mosquito fish

Lates microlepis

Apeltes quadracus

Zacco platypus

Gambusia spp.

giant barb Catlocarpio siamensis

giant cichlid, yellow belly cichlid Boulengerochromis microlepis

grass carp Ctenopharyngodon idella largemouth bass Micropterus salmoides marble goby Oxyeleotris marmorata

Mississippi paddlefish Polyodon spathula mrigal Cirrhinus cirrhosus

Nile perch Lates niloticus

ninespine stickleback Pungitius pungitius

orange-fin labeo Labeo calbasu

pike characin Acestrorhynchus microlepis

pike cichlid *Crenicichla* spp.
pike minnow, pike killifish *Belonesox belizanus* 

pikes Esox spp.

Column 1 Common name	Column 2 Scientific name
pink, slender, greenwoods, mortimers, cunean and green happy	Sargochromis spp.
piranhas, pacus	fish of the subfamily Serrasalminae, other than <i>Metynnis</i> spp. and <i>Myleus rubripinnis</i>
purpleface largemouth	Serranochromis spp.
pygmy sunfish	Elassoma spp.
red swamp crayfish	Procambarus clarkii
ripsaw catfish, black doras, black shielded catfish	Oxydoras spp.
river carp, deccan, high backed, jungha, putitor, Thai mahseer	Tor spp.
rohu	Labeo rohita
shiners	Notropis spp.
silver carp	Hypophthalmichthys molitrix
snakehead	Channa spp.
snooks	Centropomus spp.
Southern redbelly dace	Phoxinus erythrogaster
stinging catfish	Heteropneustes fossilis
tiger catfish	Pseudoplatystoma fasciatum
tigerfish (African), pike characin	Hydrocynus spp., subfamilies Hydrocyninae and Alestinae
tigerfish (South American) or trahira	Erythrinus, Hoplerythrinus and Hoplias spp.
tilapia	Tilapia, Oreochromis or Sarotherodon spp.
Ubangi shovelnose catfish	Bagrus ubangensis
Valencia toothcarp	Valencia hispanica
walking catfish, airbreathing catfish	family Clariidae
yellowfin goby	Acanthogobius flavimanus

#### Part 2 Particular nonindigenous fish

Column 1 Column 2
Common name Scientific name

African mono Monodactylus sebae angel fish Pterophyllum spp. archerfish Toxotes jaculatrix
Argentine bloodfin (tetra) Aphyocharax anisitsi

armoured (cory) catfish *Corydoras* spp. asoka barb *Puntius asoka* 

auratus Melanochromis auratus banded barb Barbodes pentazona banded leporinus Leporinus fasciatus

betta Betta spp.

big-spot rasbora Rasbora kalochroma

bitterling Rhodeus amarus and Rhodeus

sericeus

black-banded headstander

black-banded osteochilus

black-finned rummy-nose

black ghost knife fish

black-line silver hatchet fish

Chilodus punctatus

Osteochilus vittatus

Petitella georgiae

Apteronotus albifrons

Gasteropelecus spp.

black phantom tetra Megalamphodus megalopterus

black ruby barb Puntius nigrofasciatus
black shark Morulius chrysophekadion

black-spot filament barb

black-spotted upsidedown catfish

black tetra

blind cave tetra

Puntius filamentosus

Synodontis nigriventris

Gymnocorymbus ternetzi

Astyanax mexicanus

blue acara

Aequidens pulchrus

blue gourami Trichogaster trichopterus

Column 1 Column 2

Common nameScientific nameblue line rasboraRasbora taeniata

brichardi Lamprologus brichardi

bumblebee fish

butterfly fish

cardinal tetra

Celebes rainbow

chalinochromis

Cardinal tetra

Brachygobius spp.

Pantodon buchholzi

Paracheirodon axelrodi

Telmatherina ladigesi

Chalinochromis spp.

checkerboard barb Capoeta oligolepis cherry barb Capoeta titteya

Chinese algae eater Gyrinocheilos aymonieri

chocolate gourami Sphaerichthys osphromenoides

clown barb

clown loach

Cochu's blue tetra

common brochis

Barbodes everetti

Botia macracantha

Boehlkea fredcochui

Brochis splendens

Congo tetra Phenacogrammus interruptus

copper striped rasbora Rasbora leptosoma
croaking gourami Trichopsis vittatus
Cumming's barb Puntius cummingi
discus Symphysodon spp.
duboisi Tropheus duboisi

dusky kribPelvicachromis pulcherdwarf cichlidApistogramma spp.dwarf flag cichlidAequidens curviceps

dwarf gouramiColisa laliadwarf lattice cichlidNannacara spp.dwarf loachBotia sidthimunkielegant rasboraRasbora elegans

elephantnose Gnathonemus macrolepidotus

elephantnose (Peter's)

emperor tetra

false magnificant rasbora

flag cichlid

flagtail porthole catfish

Gnathonemus petersii

Nematobrycon palmeri

Rasbora borapetensis

Cichlasoma festivum

Dianema urostriata

flying fox Epalzeorhynchus kalopterus

freshwater flounder

Frideric's leporinus

giant danio

glass barb

Trinectes maculatus

Leporinus friderici

Danio aequipinnatus

Puntius puellus

glass bloodfin Prionobrama filigera glass catfish Kryptopterus bicirrhis

glass fish *Chanda* spp.

gold-cheek krib Pelvicachromis subocellatus

golden dwarf cichlid Nannacara anomala

golden gourami Trichogaster trichopterus

goldfish Carassius auratus
gold line rasbora Rasbora steineri
guppy Poecilia reticulata
hard lipped barb Osteochilus hasseltii
harlequin rasbora Rasbora heteromorpha

hatchetfish Carnegiella and Thoracocharax spp.

headstander Abramites hypselonotus and

Anostomus spp.

hi-spot rasbora Rasbora dorsiocellata

honey dwarf gourami

Indian hatchetfish

Javanese rice fish

julie

Colisa chuna

Chela laubuca

Oryzias javanicus

Julidochromis spp.

Kerr's danioBrachydanio kerrikeyhole cichlidAequidens maronikillie fishAphyosemion spp.kissing gouramiHelostoma temmincki

kooli barb Puntius vittatus

long-finned African tetra Brycinus longipinnis
Malayan flying barb Esomus malayensis
Malayan halfbeak Dermogenys pusillus

medaka Oryzias latipes

melanochromis Melanochromis similis
microbrycon Microbrycon fredcochui
mono Monodactylus argenteus
moonlight gourami Trichogaster microlepis

moorii Tropheus moorii

multi-banded leporinus Leporinus multifasciatus

Myers's hillstream loach Pseudogastromyzon myersi

neon tetra Paracheirodon innesi
opaline gourami Trichogaster trichopterus

orange-finned rasbora Rasbora vaterifloris
ornate pimelodus Pimelodus ornatus
oscar Astronotus ocellatus

panchax Aplocheilus and Epiplatys spp.

Column 1 Column 2

Common name Scientific name

paradise fish (only males) Macropodus opercularis
pearl danio Brachydanio albolineatus

pearl gourami Trichogaster leeri

pencil fish Nannostomus and Poecilobrycon

spp.

penguin fish Thayeria spp.

platy Xiphophorus maculatus platy variatus Xiphophorus variatus

poorman's glass catfish Kryptopterus macrocephalus

pristella Pristella maxillaris
pygmy gourami Trichopsis pumilus

rainbow fish Glossolepsis, Chilatherina,

Melanotaenia spp.

rainbow shark Labeo erythrurus

ram Microgeophagus ramirezi

red-finned black shark Labeo bicolor red-finned shark Labeo frenatus

red line rasbora Rasbora pauciperforata
red-striped barb Puntius bimaculatus
rosy barb Puntius conchonius

saddled hillstream loach Homaloptera orthogoniata

sailfin molly Poecilia latipinna
sarawak rasbora Rasbora sarawakensis
scissortail rasbora Rasbora trilineata

Siamese flying fox Epalzeorhynchus siamensis

silver prochilodus Prochilodus insignis
silver rasbora Rasbora argyrotaenia
sphenops mollie Poecilia sphenops

spiny eel Macrognathus aculeatus spot-tailed leporinus Leporinus melanopleura

#### Schedule 6

Column 1 Column 2
Common name Scientific name

spot-tailed rasbora Rasbora caudimaculata
spotted danio Brachydanio nigrofascicatus

spotted leporinus
spotted rasbora
striped barb

\*\*Leporinus maculatus
Rasbora maculata
Puntius lineatus

striped kribensis Pelvicachromis taeniatus

striped leporinus Leporinus striatus sucker catfish Otocinclus arnoldi

Swegle's tetra Megalamphodus sweglesi swordtail Xiphophorus helleri

tetra *Hemigrammus, Hyphessobrycon* and

Moenkhausia spp.

thick-lipped gourami Colisa labiosa

thin-banded barb Capoeta semifasciolatus

tic-tac-toe barb Puntius ticto

tiger barb Capoeta tetrazona

tricolor shark Balantiocheilos melanopterus

twig catfish Farlowella acus
variegated shark Labeo variegatus
whiptail catfish Loricaria filamentosa
white cloud mountain minnow Tanichthys albonubes
yellow tail rasbora Rasbora dusonensis
Yucatan mollie Poecilia velifera
zebra danio Brachydanio rerio

#### Part 3 Particular freshwater fish

Column 1 Column 2

Common nameScientific nameAgassiz's glassfishAmbassis agassiziiAru gudgeonOxyeleotris aruensis

Australian bass Macquaria novemaculeata

Australian lungfish Neoceratodus forsteri
Australian smelt Retropinna semoni

banded rainbowfish Melanotaenia trifasciata

Barcoo grunter Scortum barcoo

barred grunter Amniataba percoides
blackbanded rainbowfish Melanotaenia nigrans

blackmast Craterocephalus stramineus

Bloomfield River cod Guyu wujalwujalensis

blue catfish

bony bream

Neoarius graeffei

Nematalosa erebi

Neoarius leptaspis

Cairns rainbowfish Cairnsichthys rhombosomoides

Celebes flathead goby Glossogobius sp 1

cherabins Macrobrachium rosenbergii or

Macrobrachium lar

Hypseleotris compressa

coal grunter Hephaestus carbo

concave flathead goby

Cooper Creek catfish

crimson spotted rainbowfish

delicate blue eye

desert goby

Eastern rainbowfish

elongate glassfish

Cooper Creek catfish

Neosiluroides cooperensis

Melanotaenia duboulayi

Pseudomugil tenellus

Chlamydogobius eremius

Melanotaenia splendida

Ambassis elongatus

empire gudgeon

Column 1 Column 2
Common name Scientific name

fimbriate gudgeon Oxyeleotris fimbriata firetail gudgeon Hypseleotris galii flagtail glassfish Ambassis miops

flathead gudgeon Philypnodon grandiceps

flyspecked hardyhead Craterocephalus stercusmuscarum

forktail catfish family Ariidae

freshwater catfish
freshwater longtom
freshwater prawn
Gilbert's grunter

Tandanus tandanus
Strongylura krefftii
family Palaemonidae
Pingalla gilberti

golden flathead goby
golden perch
Macquaria ambigua
highfin catfish
Neoarius berneyi
jungle perch
Kuhlia rupestris
khaki grunter
Hephaestus tulliensis

Lake Eacham rainbowfish Melanotaenia eachamensis

Lake's carp gudgeon Hypseleotris sp B leathery grunter Scortum hillii

longfin eelAnguilla reinhardtiiLorentz grunterPingalla lorentziMacleay's glassfishAmbassis macleayi

Marjorie's hardyhead Craterocephalus marjoriae
Mary River cod Maccullochella peelii mariensis

McCulloch's rainbowfish Melanotaenia maccullochi

Midgley's carp gudgeonHypseleotris sp AMueller's glassfishAmbassis mulleriMulgrave gobyGlossogobius sp B

Murray cod Maccullochella peelii peelii Murray River rainbowfish Melanotaenia fluviatilis Column 1 Column 2
Common name Scientific name

Northern purplespotted gudgeon Mogurnda mogurnda
Northern saratoga Scleropages jardinii
Obbes' catfish Porochilus obbesi

ornate rainbowfish Rhadinocentrus ornatus Pacific blue eye Pseudomugil signifer Pacific shortfin eel Anguilla obscura pennyfish Denariusa australis poreless gudgeon Oxyeleotris nullipora redclaw Cherax quadricarinatus Rendahl's catfish Porochilus rendahli river blackfish Gadopsis marmoratus Roman-nose goby Awaous acritosus sailfin glassfish Ambassis agrammus

scaleless goby Schismatogobius insignum

Toxotes chatareus sevenspot archerfish silver catfish Porochilus argenteus silver cobbler Neoarius midgleyi Bidyanus bidyanus silver perch sleepy cod Oxyeleotris lineolata smallhead grunter Scortum parviceps snakehead gudgeon Giurus margaritacea Hephaestus fuliginosus sooty grunter Southern purplespotted gudgeon Mogurnda adspera Southern saratoga Scleropages leichardti Southern shortfin eel Anguilla australis

spangled perch Leiopotherapon unicolor speckled goby Redigobius bikolanus

spiny crayfish Euastacus spp.

spotted blue eye Pseudomugil gertrudae

Column 1 Column 2
Common name Scientific name

spotted flagtail
square blotch goby

Scientific flame

Kuhlia marginata

Glossogobius sp C

striped gudgeon Gobiomorphus australis
tank goby Glossogobius giurus
threadfin rainbowfish Iriatherina werneri
Welch's grunter Bidyanus welchi

western carp gudgeon Hypseleotris klunzingeri yabby Cherax destructor destructor

## Part 4 Particular fish found in the East Coast Trawl fishery area

Column 1 Column 2

Common name Scientific name

Balmain bug *Ibacus* spp.

cuttlefish *Metasepia* spp., *Sepia* spp.

deepwater bug Ibacus alticrenatus mantis shrimp family Squillidae

Moreton Bay bug Thenus spp. octopus Octopus spp.

pipefish Solegnathus dunckeri, Solegnathus

hardwickii

prawn family Penaeidae
red champagne lobster Linuparus trigonus
saucer scallop Amusium balloti
scallop family Pectinidae
shovel-nosed lobster Ibacus brucei
slipper lobster Scyllarides spp.

Column 1Column 2Common nameScientific namesmooth bugIbacus chacei

squid Loliolus, Nototodarus, Photololigo,

Sepioteuthis spp.

threadfin bream family Nemipteridae three-spotted crab *Portunus sanguinolentus* 

## Part 5 Particular fish to which extended bag limits apply

Column 1 Column 2
Common name Scientific name

pearl perch Glaucosoma scapulare

snapper Pagrus auratus

spanish mackerel Scomberomorus commerson

#### Part 6 Other particular fish

Column 1 Column 2

Common nameScientific namealbacoreThunnus alalunga

amberjack Seriola dumerili and S. rivoliana

Australian sardine Sardinops neopilchardus or

Sardinops sagax

barramundi Lates calcarifer
barred javelin Pomadasys kaakan
beachworm family Onuphidae

Column 1 Column 2

Common name Scientific name

bêche-de-mer families Holothuriidae and

Stichopodidae

bigeye tuna Thunnus obesus

billfish families Istiophoridae and Xiphiidae

black jewfish Protonibea diacanthus
blacklip oyster Striostrea mytiloides
blacklip pearl oyster Pinctada margaritifera
blackspotted rockcod Epinephelus malabaricus

black teatfish Holothuria whitmaei (previously

Holothuria nobilis)

bloodworm family Eunicidae blue swimmer crab *Portunus pelagicus* 

blue threadfin Eleutheronema tetradactylum

cobia Rachycentron canadum

diamondscale mullet Liza vaigiensis

Dorab wolf herring Chirocentrus dorab dusky flathead Platycephalus fuscus

eel Anguilla spp.
fanfish family Bramidae
flathead Platycephalus spp.
garfish family Hemiramphidae
giant clam family Tridacnidae

giant helmet shell Cassis cornuta
giant queenfish Scomberoides commersonnianus

goldenline whiting
golden snapper
goldlip pearl oyster
goldspotted rockcod
grass emperor
grass emperor
grass emperor
goldspotted rockcod
grass emperor
grass

Column 1 Column 2

Common nameScientific namegreen snailTurbo marmoratus

grey mackerel Scomberomorus semifasciatus grey reef shark Carcharhinus amblyrhynchos

guitarfish family Rhynchobatidae

helmet shell Cassis cornuta

king threadfin Polydactylus macrochir

longtail tuna Thunnus tonggol luderick Girella tricuspidata mahi mahi Coryphaena spp.

mangrove jack Lutjanus argentimaculatus

maray Etrumeus teres

marine yabby Trypaea australiensis milky oyster Saccostrea cuccullata

mud crab Scylla spp.

mullet family Mugilidae

mulloway Argyrosomus holoepidotus

Northern bluefin tuna Thunnus orientalis
Northern whiting Sillago sihama
painted crayfish Panulirus ornatus

pearl oyster—see entries for blacklip pearl oyster and goldlip

pearl oyster

pickhandle barracuda Sphyraena jello

pikey bream Acanthopagrus berda pomfret family Bramidae queenfish Scomberoides spp.

ray orders Myliobatiformes, Rajiformes,

Torpediniformes, Rhiniformes and

Rhinobatiformes

samsonfish Seriola hippos

Column 1 Column 2

Common nameScientific namesandtiger sharkOdontaspis feroxsand whitingSillago ciliatasawfishfamily Pristidaescaly jewfishNibea squamosa

school mackerel Scomberomorus queenslandicus

sea mullet Mugil cephalus

shark order Carcharhiniformes, order

Lamniformes and order

Orectolobiformes

shark mackerel Grammatorcynus bicarinatus

shovelnose ray family Rhinobatidae
silver javelin *Pomadasys argenteus*skipjack tuna *Katsuwonus pelamis*Southern bluefin tuna *Thunnus maccoyii*spanner crab *Ranina ranina*speartooth shark genus *Glyphis* 

spotted mackerel
swallowtail dart
tailor
tarwhine
teraglin
three-spotted crab

Scomberomorus munroi
Trachinotus coppingeri
Pomatomus saltatrix
Rhabdosargus sarba
Atractoscion aequidens
Portunus sanguinolentus

trevally family Carangidae
trochus Trochus niloticus
tropical rocklobster family Palinuridae
trumpeter whiting Sillago maculata
trumpet shell Charonia tritonis

wahoo Acanthocybium solandri white shark Carcharodon carcharias

whitetip reef shark Triaenodon obesus

Column 1
Common name
yellowfin bream
yellowfin tuna

yellowtail kingfish

Column 2
Scientific name
Acanthopagrus australis
Thunnus albacares
Seriola lalandi

# Prescribed reference documents for scientific names for fish

sections 6(3) and 7

# Reference document Rees, A.J.J., Yearsley, G.K., and Gowlett-Holmes, K., 'Codes for Australian Aquatic Biota', CSIRO Marine and Atmospheric Research, World Wide Web electronic publications, 1999 onwards, available on the notification day at <www.marine.csiro.au/caab/> Froese, R. and Pauly, D., Editors, 2007, 'FishBase', World Wide Web electronic publication, available on the notification day at <www.fishbase.org/search.php>

## Schedule 8 Fees relating to development under Planning Act

sections 708, 709 and 710

\$

#### Part 1 Resource allocation authorities

assessment of application for resource allocation 1 authority relating to— (a) prescribed declared fish habitat area development..... relevant assessment fee (b) development mentioned in the Planning Regulation, schedule 3, part 2, table 1, item 3(d) or table 4, item 3(d) or (e) or 4(a) . . . . . 472.90 prescribed aquaculture development . . . . . . relevant assessment 2 assessment of application for renewal of resource 472.90 allocation authority ...............

### Part 2 Fish movement exemption notices

1 assessment of application for fish movement exemption notice . . . . . . . . . . . . relevant assessment

\$

## Part 3 Assessment of development application

			\$
1	asse	ssment of development application for—	
	(a)	development mentioned in the Planning Regulation, schedule 3, part 1, table 1, item 2	
		or table 4, item 7	relevant assessment fee
	(b)	development mentioned in the Planning	
		Regulation, schedule 3, part 1, table 2, item 10	relevant assessment fee
	(c)	development mentioned in the Planning	
	` /	Regulation, schedule 3, part 1, table 4, item 6.	relevant assessment fee
	(d)	development mentioned in the Planning	
		Regulation, schedule 3, part 1, table 4, item 8.	relevant assessment fee

## Part 4 Other fees relating to development applications

		\$
1	assessment of request to extend, under the Planning Act, section 383, a period mentioned in section 341 of that Act	472.90
2	assessment of request to change a development approval under the Planning Act, section 369	relevant assessment
3	for administering, as assessment manager, the application and notification stages of IDAS for a development application, other than assessing the application—	

		\$
(a)	for a development application for which there is no or only 1 referral agency	1 456.60
(b)	for a development application for which there are 2 or more referral agencies	2 791.85

#### Schedule 9 Other fees

sections 256(3) and 711

Tab	Table 1—Fees for fishery symbols or authorities under regulation		
	Fishery symbol or authority	\$	
	Commercial harvest fisheries		
1	A1	298.70	
2	A2	97.85	
3	B1	10.30/unit	
4	D	5.15/unit	
5	Е	97.85	
6	F	97.85	
7	G	97.85	
8	Н	97.85	
9	J1 where a unit equals each whole 100kg entitled to be taken under the licence on which the symbol is written	10.30/unit	
10	JE	97.85	
11	О	51.50/area	
12	P	298.70	
13	W1	97.85	
14	W2	97.85	

Table 1—Fees for fishery symbols or authorities under regulation		
	Fishery symbol or authority	\$
15	Y	97.85
	Commercial line fisheries	
1	L1	298.70
2	L2	298.70
3	L3	298.70
4	L4	875.50
5	L6	298.70
6	L7	298.70
7	L8	875.50
	Commercial net fisheries	
1	K1	597.40
2	K2	597.40
3	K3	597.40
4	K4	597.40
5	K5	597.40
6	K6	597.40
7	K7	597.40
8	K8	597.40
9	N1	298.70

Table 1—Fees for fishery symbols or authorities under regulation		
	Fishery symbol or authority	\$
10	N2	597.40
11	N4	2266.00
12	N10	875.50
13	N11	154.50
	Other commercial fisheries under regulation	
1	SM unit	.1545
2	C1	298.70
3	C2	0
4	C3	298.70
5	ITQ unit	0.7725
6	R where a unit equals each 1kg of (whole weight) fish entitled to be taken under the licence on which the symbol is written	.31/unit
7	S	597.40
8	T4	8085.50
9	Carrier boat licence	257.50
10	Charter fishing licence	257.50

Table 2—Fees for fishery symbols or authorities under management plans		
	Fishery symbol or authority	\$
	Coral Reef Plan	
1	RQ	0
2	CT line unit	.31
3	OS line unit	.1545
4	RTE line unit	.1545
	East Coast Trawl Plan	
1	M1	0
2	M2	875.50
3	T1	0
4	T2	0
6	T5	298.70
7	Т6	298.70
8	T7	298.70
9	Т8	298.70
10	Т9	298.70
11	'T1' effort unit	.31
12	'T2' effort unit	.31

Table 2—Fees for fishery symbols or authorities under management plans		
	Fishery symbol or authority \$	
	Gulf Plan	
1	N3	1133.00
2	N9	16171.00

Tabl	Table 3—Registration fees for particular licences		
	Licence	\$	
1	Carrier boat licence	257.50	
2	Charter fishing licence	257.50	
3	Commercial fisher licence	257.50	
4	Commercial fishing boat licence	257.50	
5	Commercial harvest fishing licence	257.50	

Table	Table 4—Other fees		
		\$	
1	for general fisheries permit application	257.50	
2	for developmental fishing permit application	4841.00	
3	for indigenous fishing permit application	0	

Tabl	Table 4—Other fees		
		\$	
4	for a stocked impoundment permit—  (a) permit fee for 1 week	7.20 32.40	
	(c) permit fee for 1 year for a person other than an eligible person	36.05	
5	for another application for an authority other than an authority mentioned in items 1 to 4 of this table or in section 708	at reasonable cost, but no more than actual cost	
6	for a request to amend a licence if the request is to replace a boat identified in the licence (Act, s 63)	128.75	
7	to amend an authority at its holder's request (Act, s 63(4)(d))	at reasonable cost, but no more than actual cost	
8	for a fishery symbol movement application	128.75	
9	for an application to register transfer of an authority (Act, s 65A)	128.75	
10	for an application to register temporary transfer of an authority (Act, ss 65A and 65C)	25.75	
11	for a replacement authority application (Act, s 71)	25.75	

Table 4—Other fees		
		\$
12	for inspecting, or obtaining a copy of details in, the register (Act, s 73)	at reasonable cost, but no more than actual cost
13	for an application for a certificate under section 74 of the Act	128.75

#### Schedule 10 Defined port areas

#### schedule 11, part 2 definition defined port area

1	2
Name	Description
Southport port area	<ul> <li>the area within the following boundary—</li> <li>from latitude 27°55.73' south, longitude 153°23.53' east to latitude 27°55.73' south, longitude 153°26.01' east</li> <li>to latitude 27°59.47' south, longitude 153°26.01' east</li> <li>to latitude 27°59.47' south, longitude 153°23.53' east</li> <li>to latitude 27°55.73' south, longitude 153°23.53' east</li> </ul>
Brisbane port area	<ul> <li>the area within the following boundary—</li> <li>from latitude 27°30.00' south, longitude 153°00.00' east to latitude 27°00.00' south, longitude 153° east</li> <li>to latitude 27°00.00' south, longitude 153°12.00' east</li> <li>to latitude 27°30.00' south, longitude 153°12.00' east</li> <li>to latitude 27°30.00' south, longitude 153°00.00' east</li> </ul>
Mooloolaba port area	<ul> <li>the area within the following boundary—</li> <li>from latitude 26°42.72' south, longitude 153°07.06' east to latitude 26°40.86' south, longitude 153°08.28' east</li> <li>to latitude 26°40.54' south, longitude 153°06.27' east</li> <li>to latitude 26°38.03' south, longitude 153°06.13' east</li> <li>to latitude 26°38.07' south, longitude 153°03.68' east</li> <li>to latitude 26°42.72' south, longitude 153°07.06' east</li> </ul>
Tin Can Bay port area	<ul> <li>the area within the following boundary—</li> <li>from latitude 25°49.60' south, longitude 152°57.80' east to latitude 25°49.60' south, longitude 153°04.24' east</li> <li>to latitude 25°59.89' south, longitude 153°04.24' east</li> <li>to latitude 25°59.89' south, longitude 152°57.80' east</li> <li>to latitude 25°49.60' south, longitude 152°57.80' east</li> </ul>

1	2
Name	Description
Urangan port area	<ul> <li>the area within the following boundary—</li> <li>from latitude 25°17.59' south, longitude 152°54.70' east to latitude 25°17.62' south, longitude 152°55.09' east</li> <li>to latitude 25°18.02' south, longitude 152°54.91' east</li> <li>to latitude 25°18.00' south, longitude 152°54.50' east</li> <li>to latitude 25°17.59' south, longitude 152°54.70' east</li> </ul>
Bundaberg port area	<ul> <li>the area within the following boundary—</li> <li>from latitude 24°45.15' south, longitude 152°19.83' east to latitude 24°45.15' south, longitude 152°25.68' east</li> <li>to latitude 24°52.49' south, longitude 152°25.68' east</li> <li>to latitude 24°52.49' south, longitude 152°19.83' east</li> <li>to latitude 24°45.15' south, longitude 152°19.83' east</li> </ul>
Gladstone port area	<ul> <li>the area within the following boundary—</li> <li>from latitude 23°49.67' south, longitude 151°14.24' east to latitude 23°49.67' south, longitude 151°15.24' east</li> <li>to latitude 23°50.29' south, longitude 151°15.24' east</li> <li>to latitude 23°50.29' south, longitude 151°14.24' east</li> <li>to latitude 23°49.67' south, longitude 151°14.24' east</li> </ul>
Rosslyn Bay port area	the area within the following boundary—  from latitude 23°09.54' south, longitude 150°47.00' east to latitude 23°09.54' south, longitude 150°47.44' east  to latitude 23°09.87' south, longitude 150°47.44' east  to latitude 23°09.87' south, longitude 150°47.00' east  to latitude 23°09.54' south, longitude 150°47.00' east
Mackay port area	<ul> <li>the area within the following boundary—</li> <li>from latitude 21°06.91' south, longitude 149°11.53' east to latitude 21°08.54' south, longitude 149°10.92' east</li> <li>to latitude 21°09.01' south, longitude 149°13.38' east</li> <li>to latitude 21°05.94' south, longitude 149°13.62' east</li> <li>to latitude 21°06.91' south, longitude 149°11.53' east</li> </ul>
Bowen port area	<ul> <li>the area within the following boundary—</li> <li>from latitude 20°01.18' south, longitude 148°16.32' east to latitude 20°01.70' south, longitude 148°15.76' east</li> <li>to latitude 20°01.46' south, longitude 148°14.81' east</li> <li>to latitude 20°00.75' south, longitude 148°14.75' east</li> <li>to latitude 20°01.18' south, longitude 148°16.32' east</li> </ul>

1	2
Name	Description
Townsville port area	<ul> <li>the area within the following boundary—</li> <li>from latitude 19°14.13' south, longitude 146°48.00' east to latitude 19°18.12' south, longitude 146°47.78' east</li> <li>to latitude 19°16.63' south, longitude 146°50.55' east</li> <li>to latitude 19°14.41' south, longitude 146°50.15' east</li> <li>to latitude 19°14.13' south, longitude 146°48.00' east</li> </ul>
Lucinda port area	<ul> <li>the area within the following boundary—</li> <li>from latitude 18°29.72' south, longitude 146°19.09' east to latitude 18°32.89' south, longitude 146°19.28' east</li> <li>to latitude 18°33.76' south, longitude 146°16.72' east</li> <li>to latitude 18°29.80' south, longitude 146°14.95' east</li> <li>to latitude 18°29.72' south, longitude 146°19.09' east</li> </ul>
Mourilyan port area	<ul> <li>the area within the following boundary—</li> <li>from latitude 17°35.76' south, longitude 146°06.25' east to latitude 17°37.36' south, longitude 146°06.84' east</li> <li>to latitude 17°36.34' south, longitude 146°08.07' east</li> <li>to latitude 17°35.51' south, longitude 146°07.63' east</li> <li>to latitude 17°35.76' south, longitude 146°06.25' east</li> </ul>
Innisfail port area	<ul> <li>the area within the following boundary—</li> <li>from latitude 17°30.00' south longitude 146°00.75' east to latitude 17°32.00' south, longitude 146°00.75' east</li> <li>to latitude 17°32.00' south, longitude 146°04.75' east</li> <li>to latitude 17°30.00' south, longitude 146°04.75' east</li> <li>to latitude 17°30.00' south longitude 146°00.75' east</li> </ul>
Cairns port area	<ul> <li>the area within the following boundary—</li> <li>from latitude 16°54.00' south, longitude 145°44.50' east to latitude 17°00.00' south, longitude 145°44.50' east</li> <li>to latitude 17°00.00' south, longitude 145°48.75' east</li> <li>to latitude 16°54.00' south, longitude 145°48.75' east</li> <li>to latitude 16°54'00' south, longitude 145°44.50' east</li> </ul>
Port Douglas port area	<ul> <li>the area within the following boundary—</li> <li>from latitude 16°28.50' south, longitude 145°27.00' east to latitude 16°29.50' south longitude 145°27.00' east</li> <li>to latitude 16°29.50' south, longitude 145°28.00' east</li> <li>to latitude 16°28.50' south, longitude 145°28.00' east</li> <li>to latitude 16°28.50' south, longitude 145°27.00' east</li> </ul>

1	2
Name	Description
Cooktown port area	<ul> <li>the area within the following boundary—</li> <li>from latitude 15°26.00' south, longitude 145°10.75' east to latitude 15°28.00' south longitude 145°10.75' east</li> <li>to latitude 15°28.00' south, longitude 145°15.50' east</li> <li>to latitude 15°26.00' south longitude 145°15.50' east</li> <li>to latitude 15°26.00' south, longitude 145°10.75' east</li> </ul>

## Schedule 10A Prescribed stocked impoundments

schedule 11, section 6B

- Bill Gunn Dam (Lake Dyer)
- Bjelke Peterson Dam
- Boondooma Dam
- Borumba Dam
- Burdekin Falls Dam
- Callide Dam
- Cania Dam
- Connolly Dam
- Cooby Dam
- Coolmunda Dam
- Cressbrook Dam
- Eungella Dam
- Fairbairn Dam
- Fred Haigh Dam (Lake Monduran)
- Glenlyon Dam
- Gordonbrook Dam
- Isis Balancing Storage (Lake Gregory)
- Kinchant Dam
- Lake Clarendon
- Lake MacDonald
- Lenthalls Dam
- Leslie Dam
- Maroon Dam

- Moogerah Dam
- North Pine Dam
- Peter Faust Dam
- Somerset Dam
- Storm King Dam
- Teemburra Dam
- Theresa Creek Dam
- Tinaroo Falls Dam (Lake Tinaroo)
- Wivenhoe Dam
- Wuruma Dam

# Schedule 10B River basins where nonindigenous fisheries resources can not be released

section 220B(2)

- Baffle
- Barron
- Bloomfield
- Curtis Island
- Daintree
- Endeavour
- Fraser Island
- Hann (with the river basin reference number 1050)
- Hinchinbrook Island
- Jacky Jacky
- Jeannie
- Lockhart
- Mossman
- Mulgrave
- Murray
- Noosa
- Normanby
- North Johnstone
- Olive
- Pascoe
- river basins comprising the Bulloo–Bancannia drainage division

- river basins comprising the Gulf of Carpentaria drainage division
- river basins comprising the Lake Eyre drainage division
- river basins comprising the Murray–Darling drainage division
- Russell
- Shoalwater
- South Johnstone
- Stewart
- Stradbroke Islands
- Tully
- Waterpark
- Whitsunday Island

# Schedule 10C River basins where aquaculture fisheries resources can be released

section 634(2)(d)

#### Part 1 Preliminary

#### 1 References to stocks of barramundi in pt 2

In part 2—

barramundi (central east coast stock) means barramundi of the population indigenous to the area from the northern boundary of the O'Connell river basin to the southern boundary of the Shoalwater river basin.

barramundi (east coast Cape York stock) means barramundi of the population indigenous to the area from the northern boundary of the Jacky Jacky river basin to the eastern boundary of the Normanby river basin.

barramundi (mid north-east coast stock) means barramundi of the population indigenous to the area from the northern boundary of the Endeavour river basin to the southern boundary of the Burdekin river basin.

barramundi (north-west Cape York stock) means barramundi of the population indigenous to the area from the southern boundary of the Embley river basin to the northern boundary of the Jardine river basin.

barramundi (south-east coast stock) means barramundi of the population indigenous to the area from the northern boundary of the Fitzroy river basin to the southern boundary of the Mary river basin.

barramundi (south-east Gulf of Carpentaria stock) means barramundi of the population indigenous to the area from the north-western boundary of the Nicholson river basin to the northern boundary of the Watson river basin.

#### Part 2 River basins

Column 1	Column 2
River basin	Aquaculture fisheries resources that can be released
Albert	Australian bass
	freshwater catfish (east coast drainage division stock)
	golden perch (Murray-Darling drainage division stock)
	Mary River cod
Alice	redclaw
	sleepy cod (Gulf of Carpentaria drainage division and Normanby river basin stock)
	sooty grunter
Archer	barramundi (south-east Gulf of Carpentaria stock)
	redclaw
	sleepy cod (Gulf of Carpentaria drainage division and Normanby river basin stock)
	sooty grunter
Auburn	Australian bass
	barramundi (south-east coast stock)
	freshwater catfish (east coast drainage division stock)
	golden perch (Murray-Darling drainage division stock)
	silver perch
	Southern saratoga
Baffle	barramundi (south-east coast stock)
	freshwater catfish (east coast drainage division stock)
Balonne	freshwater catfish (Murray-Darling drainage division stock)
	golden perch (Murray-Darling drainage division stock)
	Murray cod
	silver perch

Column 1	Column 2
River basin	Aquaculture fisheries resources that can be released
Barambah	Australian bass
	barramundi (south-east coast stock)
	freshwater catfish (east coast drainage division stock)
	golden perch (Murray-Darling drainage division stock)
	silver perch
	Southern saratoga
Barcoo	golden perch (Lake Eyre drainage division stock)
Barron	barramundi (mid north-east coast stock)
	khaki grunter
	sooty grunter
Belyando	sooty grunter
Black	barramundi (mid north-east coast stock)
Border Rivers	freshwater catfish (Murray-Darling drainage division stock)
	golden perch (Murray-Darling drainage division stock)
	Murray cod
	silver perch
Bowen	sooty grunter
Boyne	barramundi (south-east coast stock)
	freshwater catfish (east coast drainage division stock)
	silver perch
	Southern saratoga
Bremer	Australian bass
	freshwater catfish (east coast drainage division stock)
	golden perch (Murray-Darling drainage division stock)
	Mary River cod
	silver perch
	Southern saratoga

Column 1	Column 2
River basin	Aquaculture fisheries resources that can be released
Brisbane	Australian bass
	freshwater catfish (east coast drainage division stock)
	golden perch (Murray-Darling drainage division stock)
	Mary River cod
	silver perch
	Southern saratoga
Burdekin	barramundi (mid north-east coast stock)
	sooty grunter
Burnett	Australian bass
	barramundi (south-east coast stock)
	freshwater catfish (east coast drainage division stock)
	golden perch (Murray-Darling drainage division stock)
	silver perch
	Southern saratoga
Burrum	Australian bass
	barramundi (south-east coast stock)
	freshwater catfish (east coast drainage division stock)
	golden perch (Murray-Darling drainage division stock)
	silver perch
Caboolture	Australian bass
	freshwater catfish (east coast drainage division stock)
	golden perch (Murray-Darling drainage division stock)
	silver perch
Calliope	barramundi (south-east coast stock)
	freshwater catfish (east coast drainage division stock)
Clarke	sooty grunter
Cliffdale	redclaw
	sleepy cod (Gulf of Carpentaria drainage division and Normanby river basin stock)
	sooty grunter

Column 2
Aquaculture fisheries resources that can be released
barramundi (south-east Gulf of Carpentaria stock)
redclaw
sleepy cod (Gulf of Carpentaria drainage division and Normanby river basin stock)
sooty grunter
barramundi (south-east Gulf of Carpentaria stock)
redclaw
sleepy cod (Gulf of Carpentaria drainage division and Normanby river basin stock)
sooty grunter
barramundi (south-east Gulf of Carpentaria stock)
redclaw
sleepy cod (Gulf of Carpentaria drainage division and Normanby river basin stock)
sooty grunter
barramundi (south-east coast stock)
freshwater catfish (east coast drainage division stock)
golden perch (east coast drainage division stock)
sleepy cod (Comet, Dawson, Fitzroy, Isaac, Mackenzie, Nogoa and Plane river basins stock)
Southern saratoga
freshwater catfish (Murray-Darling drainage division stock)
golden perch (Murray-Darling drainage division stock)
Murray cod
silver perch
golden perch (Lake Eyre drainage division stock)
barramundi (south-east coast stock)
barramundi (mid north-east coast stock)
khaki grunter

Column 1	Column 2
River basin	Aquaculture fisheries resources that can be released
Dawson	barramundi (south-east coast stock)
	freshwater catfish (east coast drainage division stock)
	golden perch (east coast drainage division stock)
	silver perch
	sleepy cod (Comet, Dawson, Fitzroy, Isaac, Mackenzie, Nogoa and Plane river basins stock)
	Southern saratoga
Diamantina	golden perch (Lake Eyre drainage division stock)
Dulhunty	barramundi (north-west Cape York stock)
	redclaw
	sleepy cod (Gulf of Carpentaria drainage division and Normanby river basin stock)
	sooty grunter
Edward	redclaw
	sleepy cod (Gulf of Carpentaria drainage division and Normanby river basin stock)
	sooty grunter
Eight Mile	redclaw
	sleepy cod (Gulf of Carpentaria drainage division and Normanby river basin stock)
	sooty grunter
Einasleigh	barramundi (south-east Gulf of Carpentaria stock)
	redclaw
	sleepy cod (Gulf of Carpentaria drainage division and Normanby river basin stock)
	sooty grunter
Elliott	Australian bass
	barramundi (south-east coast stock)
	silver perch

Column 1	Column 2
River basin	Aquaculture fisheries resources that can be released
Embley	barramundi (north-west Cape York stock)
	redclaw
	sleepy cod (Gulf of Carpentaria drainage division and Normanby river basin stock)
	sooty grunter
Endeavour	barramundi (mid north-east coast stock)
Fitzroy	barramundi (south-east coast stock)
	freshwater catfish (east coast drainage division stock)
	golden perch (east coast drainage division stock)
	silver perch
	sleepy cod (Comet, Dawson, Fitzroy, Isaac, Mackenzie, Nogoa and Plane river basins stock)
	Southern saratoga
Flinders	barramundi (south-east Gulf of Carpentaria stock)
	redclaw
	sleepy cod (Gulf of Carpentaria drainage division and Normanby river basin stock)
	sooty grunter
Fraser Island	freshwater catfish (east coast drainage division stock)
Georgina	golden perch (Lake Eyre drainage division stock)
Gilbert	barramundi (south-east Gulf of Carpentaria stock)
	redclaw
	sleepy cod (Gulf of Carpentaria drainage division and Normanby river basin stock)
	sooty grunter
Gregory	Australian bass
	barramundi (south-east coast stock)
Hann	barramundi (east coast Cape York stock)
(with the river basin reference number 1050)	redclaw

Column 1	Column 2
River basin	Aquaculture fisheries resources that can be released
Hann	redclaw
(with the river basin reference number 9102)	sleepy cod (Gulf of Carpentaria drainage division and Normanby river basin stock)
	sooty grunter
Haughton	barramundi (mid north-east coast stock)
Herbert	barramundi (mid north-east coast stock)
	sooty grunter
Hinchinbrook Island	barramundi (mid north-east coast stock)
Holroyd	barramundi (south-east Gulf of Carpentaria stock)
	redclaw
	sleepy cod (Gulf of Carpentaria drainage division and Normanby river basin stock)
	sooty grunter
Isaac	barramundi (south-east coast stock)
	freshwater catfish (east coast drainage division stock)
	golden perch (east coast drainage division stock)
	sleepy cod (Comet, Dawson, Fitzroy, Isaac, Mackenzie, Nogoa and Plane river basins stock)
	Southern saratoga
Jackson	barramundi (north-west Cape York stock)
	redclaw
	sleepy cod (Gulf of Carpentaria drainage division and Normanby river basin stock)
Jacky Jacky	barramundi (east coast Cape York stock)
	redclaw
Jardine	barramundi (north-west Cape York stock)
	redclaw
	sleepy cod (Gulf of Carpentaria drainage division and Normanby river basin stock)

Column 1	Column 2
River basin	Aquaculture fisheries resources that can be released
Kendall	redclaw
	sleepy cod (Gulf of Carpentaria drainage division and Normanby river basin stock)
	sooty grunter
Kolan	Australian bass
	barramundi (south-east coast stock)
	freshwater catfish (east coast drainage division stock)
	silver perch
L Creek	barramundi (south-east Gulf of Carpentaria stock)
	redclaw
	sleepy cod (Gulf of Carpentaria drainage division and Normanby river basin stock)
	sooty grunter
Leichardt	barramundi (south-east Gulf of Carpentaria stock)
	redclaw
	sleepy cod (Gulf of Carpentaria drainage division and Normanby river basin stock)
	sooty grunter
Lockhart	barramundi (east coast Cape York stock)
	redclaw
Lockyer	Australian bass
	freshwater catfish (east coast drainage division stock)
	golden perch (Murray-Darling drainage division stock)
	Mary River cod
	silver perch
	Southern saratoga
Logan	Australian bass
	freshwater catfish (east coast drainage division stock)
	golden perch (Murray-Darling drainage division stock)
	Mary River cod
	silver perch

Column 1	Column 2
River basin	Aquaculture fisheries resources that can be released
Macintyre	freshwater catfish (Murray-Darling drainage division stock)
	golden perch (Murray-Darling drainage division stock)
	Murray cod
	silver perch
Mackenzie	barramundi (south-east coast stock)
	freshwater catfish (east coast drainage division stock)
	golden perch (east coast drainage division stock)
	sleepy cod (Comet, Dawson, Fitzroy, Isaac, Mackenzie, Nogoa and Plane river basins stock)
	Southern saratoga
Maranoa	freshwater catfish (Murray-Darling drainage division stock)
	golden perch (Murray-Darling drainage division stock)
	Murray cod
	silver perch
Maroochy	Australian bass
	freshwater catfish (east coast drainage division stock)
	golden perch (Murray-Darling drainage division stock)
	silver perch
Mary	Australian bass
	barramundi (south-east coast stock)
	freshwater catfish (east coast drainage division stock)
	golden perch (Murray-Darling drainage division stock)
	Mary River cod
	silver perch
Mission	barramundi (north-west Cape York stock)
	redclaw
	sleepy cod (Gulf of Carpentaria drainage division and Normanby river basin stock)
	sooty grunter

Column 1	Column 2
River basin	Aquaculture fisheries resources that can be released
Mitchell	barramundi (south-east Gulf of Carpentaria stock)
	redclaw
	sleepy cod (Gulf of Carpentaria drainage division and Normanby river basin stock)
	sooty grunter
Moonie	freshwater catfish (Murray-Darling drainage division stock)
	golden perch (Murray-Darling drainage division stock)
	Murray cod
	silver perch
Morning	barramundi (south-east Gulf of Carpentaria stock)
	redclaw
	sleepy cod (Gulf of Carpentaria drainage division and Normanby river basin stock)
	sooty grunter
Mornington Island	redclaw
Mossman	barramundi (mid north-east coast stock)
Mulgrave	barramundi (mid north-east coast stock)
	khaki grunter
	sooty grunter
Mulligan	golden perch (Lake Eyre drainage division stock)
Murray	barramundi (mid north-east coast stock)
•	khaki grunter
	sooty grunter
Nebine	freshwater catfish (Murray-Darling drainage division stock)
	golden perch (Murray-Darling drainage division stock)
	Murray cod
	silver perch

Column 1	Column 2
River basin	Aquaculture fisheries resources that can be released
Nicholson	barramundi (south-east Gulf of Carpentaria stock)
	redclaw
	sleepy cod (Gulf of Carpentaria drainage division and Normanby river basin stock)
	sooty grunter
Nogo	Australian bass
	barramundi (south-east coast stock)
	freshwater catfish (east coast drainage division stock)
	golden perch (Murray-Darling drainage division stock)
	silver perch
	Southern saratoga
Nogoa	barramundi (south-east coast stock)
	freshwater catfish (east coast drainage division stock)
	golden perch (east coast drainage division stock)
	silver perch
	sleepy cod (Comet, Dawson, Fitzroy, Isaac, Mackenzie, Nogoa and Plane river basins stock)
	Southern saratoga
Noosa	Australian bass
	freshwater catfish (east coast drainage division stock)
Norman	barramundi (south-east Gulf of Carpentaria stock)
	redclaw
	sleepy cod (Gulf of Carpentaria drainage division and Normanby river basin stock)
	sooty grunter
Normanby	barramundi (east coast Cape York stock)
·	redclaw
	sleepy cod (Gulf of Carpentaria drainage division and Normanby river basin stock)
North Johnstone	barramundi (mid north-east coast stock)
	khaki grunter
	sooty grunter

Column 1	Column 2
River basin	Aquaculture fisheries resources that can be released
North Pine	Australian bass
	freshwater catfish (east coast drainage division stock)
	golden perch (Murray-Darling drainage division stock)
	Mary River cod
	silver perch
	Southern saratoga
O'Connell	barramundi (central east coast stock)
Olive	barramundi (east coast Cape York stock)
	redclaw
Palmer	redclaw
	sleepy cod (Gulf of Carpentaria drainage division and Normanby river basin stock)
	sooty grunter
Paroo	freshwater catfish (Murray-Darling drainage drainage division stock)
	golden perch (Murray-Darling drainage division stock)
	Murray cod
	silver perch
Pascoe	barramundi (east coast Cape York stock)
	redclaw
Pioneer	barramundi (central east coast stock)
	sooty grunter
Plane	barramundi (central east coast stock)
	sleepy cod (Comet, Dawson, Fitzroy, Isaac, Mackenzie, Nogoa and Plane river basins stock)
Ross	barramundi (mid north-east coast stock)
Russell	barramundi (mid north-east coast stock)
	khaki grunter
	sooty grunter

Column 1	Column 2
River basin	Aquaculture fisheries resources that can be released
Saxby	barramundi (south-east Gulf of Carpentaria stock)
	redclaw
	sleepy cod (Gulf of Carpentaria drainage division and Normanby river basin stock)
	sooty grunter
Settlement	redclaw
	sleepy cod (Gulf of Carpentaria drainage division and Normanby river basin stock)
	sooty grunter
Severn	freshwater catfish (Murray-Darling drainage drainage division stock)
	golden perch (Murray-Darling drainage division stock)
	Murray cod
	silver perch
Shoalwater	barramundi (central east coast stock)
	freshwater catfish (east coast drainage division stock)
Skardon	barramundi (north-west Cape York stock)
	redclaw
	sleepy cod (Gulf of Carpentaria drainage division and Normanby river basin stock)
Southcoast	Australian bass
	freshwater catfish (east coast drainage division stock)
	golden perch (Murray-Darling drainage division stock)
	Mary River cod
	silver perch
	Southern saratoga
South Johnstone	barramundi (mid north-east coast stock)
	khaki grunter
South Pine	Australian bass
	freshwater catfish (east coast drainage division stock)
	golden perch (Murray-Darling drainage division stock)
	silver perch

Column 1	Column 2
River basin	Aquaculture fisheries resources that can be released
Staaten	barramundi (south-east Gulf of Carpentaria stock)
	redclaw
	sleepy cod (Gulf of Carpentaria drainage division and Normanby river basin stock)
	sooty grunter
Stanley	Australian bass
	freshwater catfish (east coast drainage division stock)
	golden perch (Murray-Darling drainage division stock)
	Mary River cod
	silver perch
	Southern saratoga
Stewart	barramundi (east coast Cape York stock)
	redclaw
Styx	barramundi (central east coast stock)
Thomson	golden perch (Lake Eyre drainage division stock)
Torres Strait Islands	redclaw
Tully	barramundi (mid north-east coast stock)
	khaki grunter
	sooty grunter
Walsh	redclaw
	sleepy cod (Gulf of Carpentaria drainage division and Normanby river basin stock)
	sooty grunter
Warrego	freshwater catfish (Murray-Darling drainage division stock)
	golden perch (Murray-Darling drainage division stock)
	Murray cod
	silver perch
Waterpark	freshwater catfish (east coast drainage division stock)

## Schedule 10C

Column 1	Column 2
River basin	Aquaculture fisheries resources that can be released
Watson	barramundi (south-east Gulf of Carpentaria stock) redclaw sleepy cod (Gulf of Carpentaria drainage division and Normanby river basin stock)
	sooty grunter
Wenlock	barramundi (north-west Cape York stock) redclaw sleepy cod (Gulf of Carpentaria drainage division and Normanby river basin stock) sooty grunter

# Schedule 10D River basins where particular fish can be used as live bait

schedule 2, part 2, entries for redclaw and yabby

## Part 1 Redclaw

- Alice
- Archer
- Cliffdale
- Cloncurry
- Coen
- Coleman
- Dulhunty
- Edward
- Eight Mile
- Einasleigh
- Embley
- Flinders
- Gilbert
- Hann (with the river basin reference number 1050)
- Hann (with the river basin reference number 9102)
- Holroyd
- Jackson
- Jacky Jacky
- Jardine
- Kendall
- L Creek

- Leichardt
- Lockhart
- Mission
- Mitchell
- Morning
- Mornington Island
- Nicholson
- Norman
- Normanby
- Olive
- Palmer
- Pascoe
- Saxby
- Settlement
- Skardon
- Staaten
- Stewart
- Torres Strait Islands
- Walsh
- Watson
- Wenlock

## Part 2 Yabby

- Balonne
- Barcoo
- Belyando

- Border Rivers
- Condamine
- Cooper Creek
- Dawson
- Diamantina
- Georgina
- Isaac
- Macintyre
- Maranoa
- Moonie
- Mulligan
- Nebine
- Paroo
- river basins comprising the Bulloo–Bancannia drainage division
- Severn
- Thomson
- Warrego

## Schedule 11 Dictionary

sections 4 and 562(3)

## Part 1 Extended definitions

# 1 References to a commercial fishery *identified by* a fishery symbol

A commercial fishery is *identified by* a fishery symbol if the fishery symbol is a fishery symbol for the fishery.

#### 2 References to drainage divisions

- (1) A reference to a *drainage division* of a particular name is a reference to the drainage division of that name shown on the freshwater basins map.
- (2) However, a reference to a *drainage division* does not include tidal waters in the drainage division.

## 2A Meaning of fishing line

- (1) A *fishing line* means, generally, fishing apparatus consisting of a line that is hand-held or attached to a rod or reel.
- (2) However, a *fishing line* does not include the following—
  - (a) a cross-line;
  - (b) a drum line;
  - (c) a free-floating line;
  - (d) a set line.

## 3 Meaning of *length* of a boat

(1) **Length**, of a boat, means the distance between the front and end tips of the boat.

(2) However, the length does not include anything that does not increase the boat's effective length.

Examples of things that do not increase a boat's effective length—

- an anchor rail
- a bowsprit

Example of things that do increase a boat's effective length—

 additions to the boat's hull (whether fixed temporarily or permanently) that increase the boat's deck area

## 4 Meaning of *length* of a net other than an otter trawl net

- (1) **Length**, of a cast net, means the greater of the distances between the point where the net's cord or rope is attached to the rest of the net and the following—
  - (a) the net's lead line;
  - (b) the bottom of the net's lowest pocket.
- (2) **Length**, of a net, other than a cast net or otter trawl net, means the distance between the outer ends of its mesh measured along the head or bottom rope, whichever rope is longer when taut.
- (3) **Length**, of a net used with a separate back net, means the total length of the net and the back net in use.

## 4A Meaning of *nearshore waters*

- (1) *Nearshore waters* are tidal waters that are less than 2m deep at low water.
- (2) However, *nearshore waters* do not include waters—
  - (a) in a river or creek upstream of a line across its banks at low water; or
  - (b) in an inlet.

#### 5 References to measurements of size of fish

Unless otherwise provided, a reference to a measurement of size of a fish is a reference to the length of the fish.

#### Example—

A reference to the regulated minimum size of a fish as less than 38cm is a reference to a fish of the relevant species that is less than 38cm long.

#### 6 Meaning of mesh size of a net

- (1) *Mesh size*, of a net that is knotted, is the average distance, when the mesh of the net is closed, between the inner edges of 2 diagonally opposite knots of each of 10 meshes at least 30cm from each other.
- (2) **Mesh size**, of a net that is knotless, is the average distance, when the mesh of the net is closed, between the inner edges of 2 diagonally opposite corners of each of 10 meshes at least 30cm from each other.
- (3) For this section, the mesh of a net is closed when the inner edges of 2 diagonally opposing knots or corners of the mesh are pulled by hand in opposite directions so that the sides of the mesh, when the knots or corners are pulled, are as close to touching each other as is reasonably practicable.
- (4) However, for pulling the knots or corners of the mesh under subsection (3), no more force may be used than is reasonably necessary to pull the mesh, or the material from which it is made, to its natural length.

## 6A Meaning of offshore waters

- (1) *Offshore waters* are tidal waters that are at least 2m deep at low water.
- (2) However, offshore waters do not include waters—
  - (a) in a river or creek upstream of a line across its banks at low water; or
  - (b) in an inlet.

## 6B Meaning of prescribed stocked impoundment

(1) A *prescribed stocked impoundment* is an impoundment mentioned in schedule 10A.

- (2) However, a *prescribed stocked impoundment* includes only the waters up to the full supply level of the impoundment.
- (3) In this section—

*full supply level*, for an impoundment, means the level of the water surface when the impoundment is holding as much water as it can hold while not affected by flood.

## 7 References to *primary boat* and *tender boat* and related references

- (1) A *primary boat* is a boat identified in either of the following licences as the primary commercial fishing boat for the licence—
  - (a) a commercial fishing boat licence;
  - (b) a commercial harvest fishery licence for the shell fishery under chapter 7, part 4.
- (2) A *tender boat* is a boat, other than a primary boat, that may be used under section 246.
- (3) In a provision about a commercial fishing boat licence or commercial harvest fishery licence—
  - (a) a reference to the *primary boat* is a reference to the primary boat identified in the licence; and
  - (b) a reference to a *tender boat* is a reference to a tender boat that—
    - (i) under section 246(1)(c) may be used under the licence; and
    - (ii) has its boat mark placed in a way that complies with section 229.
- (4) A reference to a *primary boat's tender boat* is a reference to a tender boat that—
  - (a) under section 246, may be used under the commercial fishing boat licence in which the primary boat is identified; and
  - (b) has its boat mark placed in a way that complies with section 229

(5) A reference to a *tender boat's primary boat* is a reference to the primary boat identified in the commercial fishing boat licence under which the tender boat is being or may be used.

#### 8 Meaning of recreational fisher and recreational fishing

- (1) A *recreational fisher* is a person who is carrying out recreational fishing.
- (2) A person is carrying out *recreational fishing* if the person takes or possesses fish, unless—
  - (a) the person takes or possesses the fish—
    - (i) for trade or commerce; or
    - (ii) in the exercise or enjoyment of native title rights and interests in relation to land or waters under the *Native Title Act 1993* (Cwlth); or
  - (b) the person is an Aborigine and takes or possesses the fish under Aboriginal tradition; or
  - (c) the person is a Torres Strait Islander and takes or possesses the fish under Island custom.
- (3) For subsection (2)(a)(i), trade or commerce does not include trade or commerce that is limited to conducting a charter fishing trip.
- (4) To remove any doubt, it is declared that the following persons may act as a recreational fisher—
  - (a) a person who holds an authority that authorises the person to take fish for trade or commerce; or
  - (b) a person who is, under this regulation or a management plan, authorised to take fish for trade or commerce under an authority mentioned in paragraph (a).
- (5) However, a person acting as a recreational fisher under subsection (4) is subject to any relevant prohibitions or restrictions under this regulation or a management plan.

Note-

If the person holds, or is acting under, an SM unit or line unit, fish taken by the person as a recreational fisher are included in the use of entitlements under relevant quotas under this regulation or the Coral Reef plan. See chapter 10, part 3 (Conditions for SM units) and the Coral Reef Plan, chapter 3, part 3, division 4 (Line units).

#### 9 References to *river basins* by name or reference number

- (1) A reference to a *river basin* of a particular name is a reference to the river basin of that name shown on the freshwater basins map.
- (2) However, a reference to a *river basin* does not include tidal waters in the river basin.
- (3) Also, a reference number for a *river basin* is the reference number for the river basin shown on the freshwater basins map.

#### 9A When is a mesh net a set mesh net

- (1) A mesh net is a *set mesh net* if—
  - (a) 2 or more points of the net are each fixed to the ground or a thing to prevent the net from moving from the position in which it is set; or
  - (b) a point of the net is fixed to a boat and another point of the net is fixed to the ground or a thing.
- (2) For subsection (1), the ground includes the bed of a body of water.

## 9B References to a stock of fish by location

A reference to a *stock* of fish by its geographical location is a reference to the population of the fish that is indigenous to the location.

#### Example—

A reference to the sleepy cod (Gulf of Carpentaria drainage division and Normanby river basin stock) is a reference to the population of sleepy cod that is indigenous to the Gulf of Carpentaria drainage division and Normanby river basin).

## 10 Meaning of under direction for an assistant fisher

(1) This section states when an assistant fisher is *under direction* of a commercial fisher in a commercial fishery under this regulation or a management plan, other than the East Coast Trawl Plan.

Note—

For the east coast trawl fishery see the East Coast Trawl Plan, section 33 (Assistant fishers).

- (2) The assistant fisher is *under direction* of the commercial fisher if—
  - (a) the assistant fisher and commercial fisher are engaged in—
    - (i) the same fishing operation in a commercial fishery; or
    - (ii) different fishing operations, 1 of which is in the crab fishery; and
  - (b) either—
    - the assistant fisher and commercial fisher are at the same place, in the same vehicle or on the same commercial fishing boat; or
    - (ii) the assistant fisher and commercial fisher are not at the same place, in the same vehicle or on the same commercial fishing boat, but—
      - (A) they are no further apart than the distance authorised under a fishery provision about the commercial fishery; and
      - (B) the assistant fisher is following the commercial fisher's instructions.
- (3) However, in the commercial trawl fishery (fin fish) under chapter 11, part 3, an assistant fisher is *under direction* of a commercial fisher only if the assistant fisher and the commercial fisher are—
  - (a) on the same boat; or

(b) on different boats but the assistant fisher is on a tender boat that is not a trawler.

#### 11 Meaning of *whole weight* of spanish mackerel

- (1) The *whole weight* of whole spanish mackerel is the weight, in kilograms, of the spanish mackerel.
- (2) The *whole weight* of spanish mackerel that is filleted, gilled and gutted or trunked is the weight worked out using the following formula—

$$WW = W \times CF$$

where—

WW is the whole weight, in kilograms, of the spanish mackerel.

W is the weight, in kilograms, of the spanish mackerel.

**CF** is—

- (a) for filleted spanish mackerel—1.61; or
- (b) for gilled and gutted spanish mackerel—1.05; or
- (c) for trunked spanish mackerel—1.18.
- (3) The *whole weight* of a number of the spanish mackerel mentioned in subsection (2) is the weight worked out by using the following formula—

$$WW = N \times 7.25$$

where—

**WW** is the whole weight, in kilograms, of the spanish mackerel, worked out under subsection (2).

*N* is the number of spanish mackerel.

## Part 2 Other definitions

7*n mile line* means a line parallel to the territorial sea baseline and 7*n* miles out to sea.

**25n** *mile line* means a line parallel to the territorial sea baseline and 25n miles out to sea.

activity involving regulated fish see section 140.

*administrative conditions*, for chapter 6, part 4, see section 255.

AIVR system see section 669.

*annual*, in relation to a quota, unless otherwise provided, means the period from 1 January to 31 December.

annual quota, for the commercial spanner crab fishery (managed area A), means the annual quota under section 600I

assistant fisher see section 233(1).

#### authorised boat—

- (a) for chapter 5, part 6, division 2, see section 227; or
- (b) for chapter 10, part 3, see section 565; or
- (c) for chapter 14, part 2, see section 644.

authorised person, for chapter 6, part 6, see section 262.

back net means a part of a mesh net that-

- (a) is part of the total length of a mesh net; and
- (b) is no more than 1 quarter of the total length of the mesh net being used; and
- (c) is supported by no more than 12 stakes; and
- (d) if it is being used to take fish as part of a ring or seine net, remains in the water while the ring or seine net is being used; and
- (e) is used as an artificial shore for concentrating fish to remove them from the water.

*barramundi (central east coast stock)*, for schedule 10C, see schedule 10C, section 1.

*barramundi (east coast Cape York stock)*, for schedule 10C, see schedule 10C, section 1.

barramundi (mid north-east coast stock), for schedule 10C, see schedule 10C, section 1.

*barramundi (north-west Cape York stock)*, for schedule 10C, see schedule 10C, section 1.

*barramundi* (*south-east coast stock*), for schedule 10C, see schedule 10C, section 1.

barramundi (south-east Gulf of Carpentaria stock), for schedule 10C, see schedule 10C, section 1.

boat communication notice see section 678(1).

boat mark, for an authorised boat, see section 228.

boat mark notice see section 227(b).

bottom set line, for chapter 8 part 5, see section 429(1)(b).

C2 fishery licence means a commercial fishing boat licence on which is written the fishery symbol 'C2'.

canister trap means a trap consisting of a bucket with perforations in the bottom and sides or a similar type of device.

*carrier boat licence* means a carrier boat licence issued under chapter 5.

cast net means a circular net that is—

- (a) weighted around its outside; and
- (b) has a rope attached to its centre to allow the net to be cast and retrieved.

*charter fishing licence* means a charter fishing licence issued under chapter 5.

charter fishing trip means a trip on a boat, during which a person uses a boat (the charter boat) to take paying passengers to fish, as recreational fishers, from, or by otherwise using, the charter boat.

Examples of using a boat to fish——

- 1 using the boat to tow a tender that is being used for fishing
- 2 using the boat as a platform for spearfishing or to fish on a reef or sandbank

coastal 500m line, around the mainland or an island, means the line worked out as follows—

- (a) for any part of the mainland or island where there is a coral reef within 100m of the mainland or island—the line every point of which is 500m seaward from the seaward edge of the reef at low water mark;
- (b) for any other part of the mainland or island—the line every point of which is 500m seaward from the shore of the mainland or island at low water mark.

*collapsible trap* means a trap made of rigid material, with 1 or more collapsible sides.

*commercial carrier*, for chapter 14, part 5, division 2, see section 662(1)(a).

commercial fisher see section 15.

*commercial fisher licence* means a commercial fisher licence issued under chapter 5.

commercial fishery see section 15A.

*commercial fishing apparatus* means fishing apparatus other than recreational fishing apparatus.

commercial fishing boat means a primary boat or a tender boat.

*commercial fishing boat licence* means a commercial fishing boat licence issued under chapter 5.

commercial fishing net means a net of a type that is commercial fishing apparatus.

commercial harvest fishery licence means a commercial harvest fishery licence issued under chapter 5.

#### consignor—

- (a) for chapter 14, part 5, division 2, see section 662(1)(b); or
- (b) for chapter 14, part 5, division 3, see section 665.

**Coral Reef Plan** means the Fisheries (Coral Reef Fin Fish) Management Plan 2003.

*crab apparatus*, for chapter 11, part 1, see section 596(1).

*crab fishery* means the commercial crab fishery under chapter 11, part 1.

*crab pot* means fishing apparatus consisting of a cage with a round opening in the top, or an elongated opening (parallel to the base) in the side, for trapping crabs.

*cross-line* means a line fixed at both ends and set across or in water.

CT line unit means a CT line unit under the Coral Reef Plan.

**dam** means an artificial structure that is designed and constructed to hold water above the level of the banks of a waterway.

defined port area means any of the areas described in schedule 10, column 2.

department's website means the department's website on the internet.

Editor's note—

On the notification day, the department's website was at <www.dpi.qld.gov.au> and the part of the website relating to fisheries resources and fish habitats was at <www.dpi.qld.gov.au/fishweb>.

*developmental fishing permit* means a developmental fishing permit issued under chapter 5.

*diameter*, of monofilament of a net, means the average diameter of the monofilament of 10 meshes of the net, each of which is at least 30cm from the other 9.

*dilly* means fishing apparatus consisting of a frame and a net that hangs below the frame's horizontal plane when the apparatus is in use.

drainage division see section 2 of this schedule.

drop line, for chapter 8 part 5, see section 429(1)(a).

*drum line* means a line, to which a hook is attached, that is suspended from a float anchored to the bed of a body of water in which the line is being used.

east coast trawl fishery area means the tidal waters east of longitude 142°31.89' east.

Note—

See the East Coast Trawl Plan, section 3 (What is the east coast trawl fishery).

East Coast Trawl Plan means the Fisheries (East Coast Trawl) Management Plan 2010.

eel licence means a commercial harvest fishery licence on which is written the fishery symbol 'E'.

eel trap means a mesh trap—

- (a) supported by a rigid rectangular frame; and
- (b) to which a cod-end or pocket is attached.

effort unit means an effort unit under the East Coast Trawl Plan.

#### entitlement—

- (a) under an ITQ unit, see section 600O(2); or
- (b) under an SM unit, see section 557(2).

extended licensed charter fishing trip means a charter fishing trip conducted under a charter fishing licence for an uninterrupted period of at least 48 hours.

**F**, for schedule 2, see schedule 2, section 1.

 $F \uparrow B$  sign means a sign with the marking  $F \uparrow B$  on it, erected or displayed by the chief executive.

fin fish means a fish that has a fin at any stage of its life cycle.

*first licence*, for chapter 6, part 4, see section 256(1)(a).

*fisheries regulated waters plan* means a plan held by the chief executive and mentioned in section 28.

#### fisher PIN means—

- (a) for line units, the 4-digit identity number issued for the units under section 80A of the Coral Reef Plan; or
- (b) for SM units—
  - (i) the fisher PIN for the units continued under section 725; or
  - (ii) the 4-digit identity number issued for the units under section 587(2); or
  - (iii) if the fisher PIN for the units is changed under section 589, the fisher PIN as changed.

*fishery area*, of a commercial fishery, means an area stated in a fishery provision about the commercial fishery as a fishery area of the commercial fishery.

*fishery period*, for a commercial fishery, see section 268(1).

*fishery provision*, for a provision about a commercial fishery, means a provision of chapters 7 to 11 or of a management plan, about the fishery.

*fishery symbol*, for a commercial fishery, means a symbol stated in a fishery provision about the fishery as a fishery symbol for the fishery.

fishery symbol movement application means an application under section 256.

fish habitat area plan see section 615(1).

fishing line see section 2A of this schedule.

fix, a net, means attach or anchor the net or part of the net to a place or thing to prevent the net or the part of the net from moving away from the position in which it is set.

Flat Rock (grey nurse shark protection area—western zone) means the waters west of longitude 153°33.07' east that are within a 1.2km radius of latitude 27°23.41' south, longitude 153°33.07' east.

former Authority means—

- (a) the former Queensland Fisheries Management Authority under the Act; or
- (b) the former Queensland Fish Management Authority under the repealed *Fishing Industry Organisation and Marketing Act 1982*.

#### free-floating line means a line—

- (a) with or without a float; and
- (b) to which is attached a hook; and
- (c) that is not fixed.

*freshwater basins map* means the map of that name held by the chief executive.

Editor's note—

The freshwater basins map is available for inspection at the department's head office in Brisbane during normal business hours and on the department's website.

*freshwater fish* means a fish that at any stage of its life cycle is found in waters that are not tidal.

*funnel trap* means a mesh trap consisting of a rigid frame with funnel-shaped entrances or a similar device.

*G*, for schedule 2, see schedule 2, section 1.

**general fisheries permit** means a general fisheries permit issued under chapter 5.

general purpose mesh net means a mesh net of a type mentioned in a fishery provision under chapter 9, part 2 and used in the way stated in the provision.

guidelines means guidelines under chapter 14, part 8.

*Gulf of Carpentaria waters* means the regulated waters of that name mentioned in schedule 1.

Gulf Plan means the Fisheries (Gulf of Carpentaria Inshore Fin Fish) Management Plan 1999.

hand pump means a hand-operated pump used for taking bait.

*haul*, a net, means to gather or retrieve the net or a part of the net, without the use of a boat, for taking fish.

*haul seine net* means a seine net that is hauled, without the use of a boat, to complete the taking of fish.

#### **hook** includes—

- (a) a hook with more than 1 prong, including, for example, fishing apparatus known as a treble hook; and
- (b) a device consisting of more than 1 hook attached to a fishing line at a single point, including, for example, a fishing apparatus known as a gang hook.

**IDAS** means the system detailed in the Planning Act, chapter 6, for integrating State and local government assessment and approval processes for development.

*identified by*, in the context of a commercial fishery identified by a fishery symbol, see section 1 of this schedule.

*indigenous fishing permit* means an indigenous fishing permit issued under chapter 5.

*inlet* means an inlet that includes the word 'inlet' in its name as obtained by using the online tool for searching place names on Geoscience Australia's website.

Editor's note—

Geoscience Australia's website address is <www.ga.gov.au>.

*interdorsal length*, for a ray or shark, means the distance between the dorsal fins of the fish, measured under section 157A.

*ITQ* means individual transferable quota.

ITQ unit means an ITQ unit continued under section 746(2).

## ITQ unit certificate means—

- (a) an ITQ unit certificate continued under section 747(2); or
- (b) if the certificate is replaced under section 71 of the Act, or changed or replaced under section 600V(2), the certificate as replaced or changed.

ITQ unit holder means a holder of an ITQ unit.

ITQ year means a period of 1 year starting on 1 June in a year and ending on 31 May in the next year.

juvenile eel means an elver or a glass eel.

land, a boat, includes—

- (a) landing a person or thing that is on the boat; and
- (b) moving a person or thing that is on land to the boat.

*landing period*, for chapter 10, part 3, see section 565.

*landing place*, for chapter 10, part 3, see section 565.

#### length—

- (a) of a commercial fishing boat—see section 3 of this schedule; or
- (b) of an otter trawl net—see section 613(3); or
- (c) of a net, other than an otter trawl net—see section 4 of this schedule.

*licence holder*, for chapter 14, part 7, see section 676.

line fishery area, for chapter 10, part 1, see section 546.

*line fishery symbol*, for chapter 10, part 1, see section 546.

line unit means a line unit under the Coral Reef Plan.

*lure* means an artificial bait with 1 or more hooks attached to it.

*malfunction*, of VMS equipment, means a failure of the equipment to work entirely or to perform any of the functions of VMS equipment.

management A area means an area within a declared fish habitat area identified by the words 'management A' on the fish habitat area plan mentioned in schedule 3 for the declared fish habitat area.

management B area means an area within a declared fish habitat area identified by the words 'management B' on the fish habitat area plan mentioned in schedule 3 for the declared fish habitat area.

*mesh net* means a net suspended vertically through a water column that can be used, for example, as a general purpose mesh net, ring net, seine net, set mesh net or net that is neither fixed nor hauled, but does not include a net that is hauled by use of a boat for taking fish.

mesh size, of a net, see section 6 of this schedule.

minor impact works code means the code for the Planning Act, published by the department, called 'Code for self-assessable development—Minor impact works in a declared fish habitat area or involving the removal, destruction or damage of marine plants', number MP06.

*monofilament*, of a net, means a single continuous filament or strand of synthetic fibre, joined, knitted or woven into meshes.

**Moreton Bay (whole) waters** means the regulated waters of that name mentioned in schedule 1.

N, for schedule 2, see schedule 2, section 1.

*national park land* means land that is dedicated under the *Nature Conservation Act 1992* as any type of national park, a conservation park, or a resources reserve.

*nearshore waters* see section 4A of this schedule.

*net that is neither fixed nor hauled* means a mesh net that, while it is being used for taking fish, is—

- (a) allowed to move freely in the water; and
- (b) is not fixed to a place or otherwise restricted in its movement by the person using the net.

n mile means nautical mile.

*notification day* means the day this regulation was notified in the gazette.

*ocean beach fishery* means a commercial fishery mentioned in chapter 9, part 1.

ocean beach fishery flag see section 234.

ocean beach net area see section 234.

offshore waters see section 6A of this schedule.

*original ocean beach fishery area* means a fishery area mentioned in section 437, 440, 443, 446, 449, 452, 455 or 458.

OS line unit means an OS line unit under the Coral Reef Plan.

otter trawl net means a trawl net with its mouth kept open by otter boards and the force of water.

**Planning Regulation** means the Sustainable Planning Regulation 2009.

*prescribed barramundi waterway* means any of the following waters, or waterways upstream of the following waters—

- Awoonga Dam
- Burdekin Falls Dam
- Callide Dam
- East Leichhardt Dam
- Eungella Dam
- Fairbairn Dam
- Fred Haigh Dam (Lake Monduran)
- Kinchant Dam
- Koombooloomba Dam
- Lake Belmore
- Lake Corella
- Lake Julius
- Lake Moondarra
- Lenthalls Dam
- Peter Faust Dam
- Teemburra Dam
- Tinaroo Dam
- Wuruma Dam.

*prescribed commercial catch*, for a species of fish, means the total weight of fish of the species taken by all commercial fishers that is—

- (a) calculated periodically by the chief executive from the end of 30 June last preceding to the day the calculation is made; and
- (b) published by the chief executive in a form that is likely to be accessible for commercial fishers.

Examples of a form of publication for paragraph (b)—

a recorded message on the AIVR system or a notice on the department's website

*prescribed development purpose*, for a declared fish habitat area, see section 214.

prescribed jobfish means any of the following species—

- (a) rosy snapper;
- (b) flame snapper;
- (c) goldband snapper;
- (d) green jobfish;
- (e) lavender snapper;
- (f) ruby snapper;
- (g) smalltooth jobfish.

*prescribed numerical code*, for chapter 10, part 3, see section 565.

prescribed person, for chapter 10, part 3, see section 565.

## prescribed reason—

- (a) for chapter 10, part 3, see section 565; or
- (b) for chapter 14, part 7, division 4, see section 684.

*prescribed reference document* see section 6(3).

*prescribed stocked impoundment* see section 6B of this schedule.

prescribed way, for chapter 14, part 7, see section 676.

*primary boat* see section 7 of this schedule.

prior notice, for chapter 10, part 3, see section 565.

prior notice area, for chapter 10, part 3, see section 565.

prior notice deadline, for chapter 10, part 3, see section 565.

*prior notice particulars*, for chapter 10, part 3, see section 565.

*process*, in relation to fish, includes freezing, packing, refrigerating, sorting or thawing the fish.

#### *prohibited activity* means—

- (a) for chapter 2, an activity that is prohibited or otherwise regulated under a regulating provision under the chapter; or
- (b) for chapter 3, an activity mentioned in section 141.

*purse seine net* means a seine net that is used to trap fish by drawing together or pursing the lower edge of the net with a drawstring attached to the edge.

*quota authority* means an authority of a type mentioned in chapter 5, part 2, division 1, subdivision 2.

ready to fish, for chapter 5, part 7, division 2, see section 235.

recreational fisher see section 8(1) of this schedule.

*recreational fishing* see section 8(2) of this schedule.

recreational fishing apparatus means any of the following fishing apparatus that may be used or possessed by a recreational fisher under a regulated fishing apparatus declaration—

- (a) a canister trap;
- (b) a cast net;
- (c) a collapsible trap;
- (d) a crab pot;
- (e) a dilly;
- (f) a fishing line;
- (g) a fork;
- (h) a funnel trap;
- (i) a hand pump;

- (k) a round trap;
- (1) a scoop net;
- (m) a seine net;
- (n) a shell dredge;
- (o) a spear;
- (p) a spear gun;
- (q) a set line.

**redclaw waters** see schedule 2, part 2 entry for redclaw, column 4.

*referral agency* means an advice agency or concurrence agency under the Planning Act.

**regulated by form**, for fish, means fish identified in schedule 2, part 2, column 1, for which a regulated form is stated in schedule 2, part 2, column 3.

**regulated by gender**, for fish, means fish identified in schedule 2, part 2, column 1, for which a regulated gender is stated in schedule 2, part 2, column 3.

**regulated by number**, for fish, means fish identified in schedule 2, part 2, column 1, for which a regulated number is stated in schedule 2, part 2, column 3.

**regulated by reproductive capacity**, for fish, means fish identified in schedule 2, part 2, column 1, for which a reproductive capacity is described in schedule 2, part 2, column 3.

**regulated by size**, for fish, means fish identified in schedule 2, part 2, column 1, for which a regulated minimum size or a regulated maximum size is stated in schedule 2, part 2, column 3.

**regulated by volume**, for fish, means fish identified in schedule 2, part 2, column 1, for which a volume is stated in schedule 2, part 2, column 3.

**regulated** by weight, for fish, means fish identified in schedule 2, part 2, column 1, for which a weight is stated in schedule 2, part 2, column 3.

**regulated cod or grouper** means any of the species of fish identified in schedule 5, part 1, whether by express mention or by reference to another taxonomic grouping of the fish.

**regulated coral reef fin fish** means any of the species of fish identified in schedule 5, whether by express mention or by reference to another taxonomic grouping of the fish.

**regulated coral trout** means any of the species of fish identified in schedule 5, part 2, whether by express mention or by reference to another taxonomic grouping of the fish.

**regulated emperor** means any of the species of fish identified in schedule 5, part 3, whether by express mention or by reference to another taxonomic grouping of the fish.

regulated form, for fish, see section 131(1)(b).

*regulated gender*, for fish, see section 132(1)(b).

regulated maximum size, for fish, see section 135(3).

regulated minimum size, for fish, see section 135(2).

#### regulated number—

- (a) for fish identified in schedule 2, part 2, column 1, see section 133(1)(b); or
- (b) for fish identified in schedule 2, part 3, column 1, see section 134(1)(b).

**regulated** parrotfish means any of the species of fish identified in schedule 5, part 5, whether by express mention or by reference to another taxonomic grouping of the fish.

*regulated period* see section 10(1) of the regulation.

## regulated person—

- (a) for chapter 2, parts 4 to 12—see section 30; or
- (b) for schedule 2—see section 142.

*regulated reproductive capacity*, for fish, see section 132(1)(b).

**regulated** surgeonfish means any of the species of fish identified in schedule 5, part 6, whether by express mention or by reference to another taxonomic grouping of the fish.

**regulated sweetlip** means any of the species of fish identified in schedule 5, part 7, whether by express mention or by reference to another taxonomic grouping of the fish.

regulated tropical snapper or seaperch means any of the species of fish identified in schedule 5, part 8, whether by express mention or by reference to another taxonomic grouping of the fish.

*regulated volume*, for fish, see section 136(1)(b).

#### regulated waters—

- (a) generally—means the waters declared to be regulated waters under section 27; or
- (b) if specifically referred to by name or description—see section 9 of the regulation.

*regulated weight*, for fish, see section 137(1)(b).

**regulated wrasse** means any of the species of fish identified in schedule 5, part 9, whether by express mention or by reference to another taxonomic grouping of the fish.

regulating provision, for chapter 2, see section 31.

relevant assessment fee, for schedule 8, see section 709(1).

*relevant authority*, for chapter 14, part 2, see section 644.

*relevant boat*, for chapter 14, part 7, see section 675(2).

relevant fishery, for chapter 6, part 6, see section 263(1).

## relevant period—

- (a) for chapter 14, part 2, division 2, see section 645(b); or
- (b) for chapter 14, part 2, division 3, see section 649(b).

*relevant person*, for chapter 14, part 2, division 3, see section 649(c).

relevant quantity particulars see section 654.

*resource allocation authority* means a resource allocation authority issued under chapter 5, part 3.

*ring net* means a mesh net shot in a way that allows it to encircle the fish being targeted.

river basin see section 9 of this schedule.

round eel trap means a mesh trap—

- (a) supported by a rigid cylindrical frame; and
- (b) to which a cod-end or pocket is attached.

*round trap* means a mesh trap supported by a rigid cylindrical frame.

**RTE line unit** means an RTE line unit under the Coral Reef Plan.

S, for schedule 2, see schedule 2, section 1.

*sale docket*, see section 655(1).

**scoop net** means a mesh net, with a handle, that can be used to take fish by being formed into a scoop.

second licence, for chapter 6, part 4, see section 255.

seine net means a mesh net, with or without a pocket, that can be—

- (a) shot in a way that partly encircles the fish being targeted; and
- (b) hauled in a way that concentrates the fish in an area for taking them.

set, a net, means fix the net or part of it in a way that it can trap fish.

set line means a line used to take fish that—

- (a) is prevented from unwinding freely by a device attached to the line; and
- (b) is attached to—
  - (i) a boat; or
  - (ii) something else outside, but not floating on, the water in which it is being used.

Example for subparagraph (ii)—

a line used to take fish that is attached to a branch of a tree growing in the water in which the line is being used if the attachment is at a point above the surface of the water set mesh net see section 9A of this schedule.

set pocket net means a bag shaped set net placed across a current or tide to trap fish.

**SF**  $\uparrow$ **B** sign means a sign with the marking SF $\uparrow$ B on it, erected or displayed by the chief executive.

*shell dredge* means a rigid device that is used for gathering shells as it is dragged along the substrate.

**shoot** a net, means place or spread the net, or part of it, in a way that it can trap fish.

**SM** fishery licence means a licence under the Act with the fishery symbol 'SM' written on it.

SM (Flat Rock) fishery licence means an SM fishery licence—

- (a) on which is written the fishery symbols 'L1', 'L6' or 'L7'; and
- (b) under which fish may be taken by surface trolling in the Flat Rock (grey nurse shark protection area—western zone) under conditions imposed by the chief executive.

SM unit means an SM unit continued under section 723.

# **SM** unit certificate means—

- (a) an SM unit certificate continued under section 724; or
- (b) if the certificate is replaced under section 71 of the Act, or changed or replaced under section 585(2), the certificate as replaced or changed.

**SM** unit holder means a holder of an SM unit.

**SM** year means a period of 1 year starting on 1 July in a year and ending on 30 June in the next year.

spear gun includes a bow for propelling a spear.

*species*, of fish, for chapter 1, part 2, division 3, see section 5 of the regulation.

**stock**, of a species of fish by reference to a location, see section 9B of this schedule.

**stocked impoundment permit** means a stocked impoundment permit issued under chapter 5.

*structure* includes a barrage, boat ramp, bridge, bund, dam wall, harbour breakwater, jetty, mooring, power pole, silt curtain, storm water outlet, weir and wreck.

**surface trolling** means using a fishing line from a moving boat so that no part of the line, including a lure or hook used with the line, is more than 2m below the surface of the water.

*T1 effort unit* means a T1 effort unit under the East Coast Trawl Plan.

**T2** effort unit means a T2 effort unit under the East Coast Trawl Plan.

tender boat see section 7 of this schedule.

territorial sea baseline means the baseline adjacent to the coast of the State as for the time being decided under the Seas and Submerged Lands Act 1973 (Cwlth), section 7(2)(b).

Note-

See the proclamation in Gazette No. S 29 (Cwlth) dated 9 February 1983 at pages 2 to 14 as amended by proclamation in Gazette No. S 57 (Cwlth) dated on 31 March 1987 at page 35.

*the licence*, for a fishery provision, see section 16.

the State, for chapter 14, part 5, division 1, see section 659.

*threshold percentage*, for saucer scallop less than the regulated minimum size, means the percentage worked out under section 167.

*transaction number*, for a transaction carried out using the AIVR system, see section 670(1)(b).

transhipment notice, for chapter 10, part 3, see section 565.

transport vessel, for chapter 10, part 3, see section 565.

*trap entrance*, for chapter 7, part 3A, see section 310K(1)(a).

*trap pocket entrance*, for chapter 7, part 3A, see section 310K(1)(b).

trunked, for a fish, means the fish has had its head or tail removed.

tunnel net means a net, supported by stakes, in which there is an opening so fish trapped by the net can enter a trough or tunnel formed by the net.

unallocated State land see the Land Act 1994, schedule 6.

*under direction*, for an assistant fisher, see section 10 of this schedule.

unit PIN, for SM units, means—

- (a) the unit PIN for the units continued under section 726; or
- (b) if the unit PIN for the units is changed under section 588, the unit PIN as changed.

*unload*, for fish, means—

- (a) if the fish have been taken by a commercial fisher and are on a commercial fishing boat—
  - (i) moving the fish from the boat, or a transport vessel to which the fish have been transferred, to a vehicle or a place; or

Examples of a place for subparagraph (i)—

- a wharf, an enclosed part of Queensland waters used to keep live fish, a place on land
- (ii) moving the boat while the fish are on the boat to a place on land; or
- (b) if the fish have been taken by a recreational fisher and are on a boat—
  - (i) moving the fish from the boat to a vehicle or a place on land; or
  - (ii) moving the boat while the fish are on the boat to a place on land.

unloaded fish notice, for chapter 10, part 3, see section 565. unloading area, for chapter 10, part 3, see section 565. unloading particular, for chapter 10, part 3, see section 565.

*unnotifiable landing notice*, for chapter 10, part 3, see section 565.

#### unused entitlement—

- (a) for ITQ units, see section 600P(2); or
- (b) for SM units, see section 558(2).

use a net, includes setting and shooting the net.

### used—

- (a) for an entitlement under an ITQ unit, see section 600P(1); or
- (b) for an entitlement under an SM unit, see section 558(1).

V, for schedule 2, see schedule 2, section 1.

**VMS** equipment requirement means a requirement under chapter 14, part 7, division 2 or 3.

*VMS exemption notice* see section 685(1).

*VMS exemption period* see section 685(1)(a).

W, for schedule 2, see schedule 2, section 1.

warehouse keeper, for chapter 14, part 5, division 3, see section 665.

waters other than the Gulf of Carpentaria waters means the regulated waters of that name mentioned in schedule 1.

*whole weight*, for an amount of spanish mackerel, see section 11 of this schedule.

# 1 Index to endnotes

		Page
2	Date to which amendments incorporated	579
3	Key	580
4	Table of reprints	580
5	Tables in earlier reprints	580
6	List of legislation	580
7	List of annotations	584

# 2 Date to which amendments incorporated

This is the reprint date mentioned in the Reprints Act 1992, section 5(c). Accordingly, this reprint includes all amendments that commenced operation on or before 1 July 2011. Future amendments of the Fisheries Regulation 2008 may be made in accordance with this reprint under the Reprints Act 1992, section 49.

# 3 Key

Key to abbreviations in list of legislation and annotations

Key		Explanation	Key		Explanation
AIA	=	Acts Interpretation Act 1954	(prev)	=	previously
amd	=	amended	proc	=	proclamation
amdt	=	amendment	prov	=	provision
ch	=	chapter	pt	=	part
def	=	definition	pubd	=	published
div	=	division	R[X]	=	Reprint No. [X]
exp	=	expires/expired	RA	=	Reprints Act 1992
gaz	=	gazette	reloc	=	relocated
hdg	=	heading	renum	=	renumbered
ins	=	inserted	rep	=	repealed
lap	=	lapsed	(retro)	=	retrospectively
notfd	=	notified	rv	=	revised edition
num	=	numbered	S	=	section
o in c	=	order in council	sch	=	schedule
om	=	omitted	sdiv	=	subdivision
orig	=	original	SIA	=	Statutory Instruments Act 1992
p	=	page	SIR	=	<b>Statutory Instruments Regulation 2002</b>
para	=	paragraph	SL	=	subordinate legislation
prec	=	preceding	sub	=	substituted
pres	=	present	unnum	=	unnumbered
prev	=	previous			

# 4 Table of reprints

Reprints are issued for both future and past effective dates. For the most up-to-date table of reprints, see the reprint with the latest effective date.

# 5 Tables in earlier reprints

Name of table Reprint No.

Corrected minor errors 1, 3

# 6 List of legislation

#### Regulatory impact statements

For subordinate legislation that has a regulatory impact statement, specific reference to the statement is included in this list.

#### Explanatory notes

All subordinate legislation made on or after 1 January 2011 has an explanatory note. For subordinate legislation made before 1 January 2011 that has an explanatory note, specific reference to the note is included in this list.

### Fisheries Regulation 2008 SL No. 83

made by the Governor in Council on 27 March 2008

notfd gaz 28 March 2008 pp 1721-4

ss 1-2 commenced on date of notification

remaining provisions commenced 1 April 2008 (see s 2)

exp 1 September 2018 (see SIA s 54)

- Notes—(1) The expiry date may have changed since this reprint was published. See the latest reprint of the SIR for any change.
  - (2) A regulatory impact statement and explanatory note were prepared.

amending legislation—

# Fisheries Amendment Regulation (No. 2) 2008 SL No. 156

notfd gaz 13 June 2008 pp 948–51

commenced on date of notification

## Public Service Regulation 2008 SL No. 209 ss 1-2, 20 sch 2

notfd gaz 27 June 2008 pp 1268-78

ss 1–2 commenced on date of notification

remaining provisions commenced 1 July 2008 (see s 2)

# Primary Industries and Fisheries Legislation Amendment Regulation (No. 1) 2008 SL No. 314 s 1, pt 8

notfd gaz 19 September 2008 pp 407-9

commenced on date of notification

### Fisheries Amendment Regulation (No. 3) 2008 SL No. 329

notfd gaz 3 October 2008 pp 690-3

ss 1-2 commenced on date of notification

remaining provisions commenced 6 October 2008 (see s 2)

# Water and Other Legislation Amendment Regulation (No. 2) 2008 SL No. 369 pts 1, 3

notfd gaz 7 November 2008 pp 1319–21 commenced on date of notification

# Fisheries Amendment Regulation (No. 4) 2008 SL No. 384 (this regulation is amended, see amending legislation below)

notfd gaz 28 November 2008 pp 1698-1701

ss 1–2 commenced on date of notification

s 15(2) never commenced and om 2009 SL No. 19 s 4

remaining provisions commenced on date of notification

amending legislation—

# Fisheries Legislation Amendment Regulation (No. 1) 2009 SL No. 19 (amends 2008 SL No. 384 above)

notfd gaz 27 February 2009 pp 956-7 commenced on date of notification

# Fisheries Legislation Amendment Regulation (No. 1) 2008 SL No. 431 ss 1, 2(4), pt 4 (this regulation is amended, see amending legislation below)

notfd gaz 12 December 2008 pp 2044-53

ss 1–2 commenced on date of notification

s 16 never commenced and om 2010 SL No. 35 s 4 ss 17–18, 23 commenced 2 April 2010 (see s 2(4)) remaining provisions commenced on date of notification Note—A regulatory impact statement and explanatory note were prepared. amending legislation—

# Fisheries and Other Legislation Amendment and Repeal Regulation (No. 1) 2010 SL No. 35 s 1, pt 2 (amends 2008 SL No. 431 above)

notfd gaz 12 March 2010 pp 601–2 commenced on date of notification

# Fisheries Amendment Regulation (No. 5) 2008 SL No. 448 (this regulation is amended, see amending legislation below)

notfd gaz 12 December 2008 pp 2044–53 ss 1–2 commenced on date of notification

ss 26–30, 40, 92, 98–101, 103(5) (to the extent it ins the def "interdorsal length") commenced 1 March 2009 (see s 2(1))

ss 5–25, 32–38, 41–91, 96 (to the extent it ins s 733, ch 16 pt 2 div 2 sdiv 2), 97, 102, 103(1) (to the extent it ins sch 11, pt 1, ss 4A, 6A), 103(4) (to the extent it om the defs "offshore provision", "offshore waters"), 103(5) (to the extent it ins defs "general purpose mesh net", "nearshore waters", "offshore waters", "original ocean beach fishery area", "set pocket net") commenced 1 July 2009 (see s 2(2)) remaining provisions commenced on date of notification

Note—A regulatory impact statement and explanatory note were prepared.

amending legislation—

# Fisheries Legislation Amendment Regulation (No. 2) 2009 SL No. 61 pts 1–2 (amends 2008 SL No. 448 above)

notfd gaz 22 May 2009 pp 331–3 commenced on date of notification

# Fisheries Legislation Amendment Regulation (No. 3) 2009 SL No. 114 pts 1–2 (amends 2008 SL No. 448 above)

notfd gaz 26 June 2009 pp 831–7 commenced on date of notification

# Primary Industries and Fisheries Legislation Amendment Regulation (No. 1) 2009 SL No. 33 pts 1, 5

notfd gaz 17 April 2009 pp 1775–6 ss 1–2 commenced on date of notification s 38 commenced 1 July 2009 (see s 2(1)) remaining provisions commenced 1 January 2010 (see s 2(2)) Note—A regulatory impact statement and explanatory note were prepared.

# Fisheries Legislation Amendment Regulation (No. 2) 2009 SL No. 61 pts 1, 3

notfd gaz 22 May 2009 pp 331–3 commenced on date of notification

# Fisheries Legislation Amendment Regulation (No. 3) 2009 SL No. 114 pts 1, 3

notfd gaz 26 June 2009 pp 831–7 commenced on date of notification

# Queensland Civil and Administrative Tribunal (Jurisdiction Provisions) Amendment Act 2009 No. 24 ss 1–2, ch 5 pt 30

date of assent 26 June 2009 ss 1–2 commenced on date of assent remaining provisions commenced 1 December 2009 (2009 SL No. 252)

# Primary Industries and Fisheries Legislation Amendment Regulation (No. 2) 2009 SL No. 176 pts 1, 8

notfd gaz 28 August 2009 pp 1491–6 commenced on date of notification

# Uniform Civil Procedure (Fees) Regulation 2009 SL No. 183 ss 1-2, pt 6 div 2

notfd gaz 28 August 2009 pp 1491–6 ss 1–2 commenced on date of notification remaining provisions commenced 1 September 2009 (see s 2)

# Fisheries Legislation Amendment Regulation (No. 4) 2009 SL No. 213 pts 1, 5

notfd gaz 9 October 2009 pp 445–6 commenced on date of notification

### Fisheries Amendment Regulation (No. 1) 2009 SL No. 268

notfd gaz 27 November 2009 pp 1001–6 commenced on date of notification

### Sustainable Planning Regulation 2009 SL No. 280 ss 1–2, pt 9 div 10

notfd gaz 27 November 2009 pp 1001–6 ss 1–2 commenced on date of notification remaining provisions commenced 18 December 2009 (see s 2)

# Fisheries and Other Legislation Amendment and Repeal Regulation (No. 1) 2010 SL No. 35 s 1, pt 3, s 5 sch 1

notfd gaz 12 March 2010 pp 601–2 commenced on date of notification

# Fisheries Legislation Amendment Regulation (No. 1) 2010 SL No. 164 pts 1, 5

notfd gaz 1 July 2010 pp 921–2 ss 1–2 commenced on date of notification remaining provisions commenced 1 July 2010 (see s 2)

# Primary Industries and Fisheries Legislation Amendment Regulation (No. 1) 2010 SL No. 268 pts 1, 5

notfd gaz 1 October 2010 pp 294–7 commenced on date of notification

### Fisheries Amendment Regulation (No. 1) 2010 SL No. 354

notfd gaz 10 December 2010 pp 1082–6 commenced on date of notification

# Fisheries Amendment Regulation (No. 1) 2011 SL No. 106

notfd gaz 24 June 2011 pp 534–8 ss 1–2 commenced on date of notification remaining provisions commenced 1 July 2011 (see s 2)

# 7 List of annotations

### Regulation to be read with particular management plans

s 3 amd 2010 SL No. 35 s 5 sch 1

# Scientific names for species of fish

**s 6** amd 2008 SL No. 156 s 3

# Alternative scientific names in prescribed reference documents

**s 7** amd 2010 SL No. 164 s 27

# What is a "commercial fishery"

s 15A ins 2008 SL No. 448 s 4 amd 2010 SL No. 164 s 28

# References to latitudes and longitudes

**s 17** amd 2010 SL No. 164 s 29

# **CHAPTER 2—REGULATED WATERS DECLARATIONS**

PART 4—DECLARATIONS ABOUT TAKING ANY FISH

### Regulated waters for div 2

sub 2008 SL No. 448 s 5

### Division 3—Taking any fish in particular shark protection areas

Regulated waters for div 3

s 35 amd 2011 SL No. 106 s 4

# Subdivision 3—Exceptions for division 3

**sdiv hdg** amd 2008 SL No. 156 s 4

# PART 5—DECLARATIONS ABOUT TAKING OR POSSESSING PARTICULAR FISH

# Prohibited activities and regulated periods

s 44 amd 2008 SL No. 314 s 16

### Division 3A—Pearl perch, snapper and teraglin

div 3A (ss 45A-45B) ins 2010 SL No. 354 s 3

# Prohibited activities and regulated periods

**s 47** amd 2008 SL No. 384 s 4; 2009 SL No. 213 s 19

### Subdivision 2—Exceptions for division 4

**sdiv hdg** amd 2008 SL No. 156 s 5

### **Commercial fishing**

**s 50** amd 2008 SL No. 384 s 5; 2009 SL No. 213 s 20

Regulated waters for div 5

s 51 sub 2008 SL No. 448 s 6 amd 2011 SL No. 106 s 5

Regulated waters for div 7

s 55 amd 2009 SL No. 61 s 5

Prohibited activities and regulated periods

**s 58** amd 2008 SL No. 384 s 6

Prohibited activities and regulated periods for particular regulated waters

**s 58AA** ins 2008 SL No. 431 s 15

Division 9A—Tropical rocklobster

**div hdg** ins 2008 SL No. 314 s 17

sub 2009 SL No. 61 s 6

Prohibited activities and regulated period

**s 58A** ins 2008 SL No. 314 s 17

amd 2009 SL No. 61 s 7

Prohibited activities—mud crab

**s 62** amd 2008 SL No. 448 s 7

PART 7—DECLARATIONS APPLYING TO RECREATIONAL FISHERS

Division 2—Taking or possessing particular fish

Subdivision 1—Great barracuda, pickhandle barracuda and spanish mackerel

**sdiv hdg** sub 2009 SL No. 61 s 8

**Prohibited activities** 

**s 72** amd 2009 SL No. 61 s 9

Subdivision 3—Tropical rocklobster

**sdiv hdg** sub 2009 SL No. 61 s 10

Prohibited activities and regulated period—Northern rocklobster regulated waters

**prov hdg** amd 2009 SL No. 61 s 11(1)

s 75 amd 2008 SL No. 314 s 18; 2009 SL No. 61 s 11

Prohibited activities—Southern rocklobster regulated waters

**prov hdg** amd 2009 SL No. 61 s 12(1) **s 76** amd 2009 SL No. 61 s 12

Regulated waters for sdiv 1

s 77 amd 2011 SL No. 106 s 6

Regulated waters for sdiv 3

**s 80** amd 2008 SL No. 156 s 2 sch; 2011 SL No. 106 s 7

Prohibited activities—Platypus Bay

**s 85** amd 2009 SL No. 61 s 13

Regulated waters for div 2

s 87 amd 2008 SL No. 156 s 2 sch; 2008 SL No. 314 s 19

sub 2008 SL No. 448 s 8 (amd 2009 SL No. 114 s 3)

**Exception for Trinity Bay regulated waters** 

**s 89** amd 2008 SL No. 448 s 9

Regulated waters and regulated periods for div 3

**s 90** amd 2008 SL No. 314 s 20: 2008 SL No. 448 s 10

Prohibited activities

s 96 amd 2008 SL No. 156 s 6; 2008 SL No. 448 s 11; 2011 SL No. 106 s 8

Regulated waters for div 4

**s 97** sub 2008 SL No. 448 s 12

Prohibited activities and regulated period

**s 98** amd 2008 SL No. 448 s 13

**Exceptions for Wellesley Islands Protected Wildlife Area regulated waters** 

s 101 amd 2008 SL No. 448 s 14

PART 11—DECLARATIONS ABOUT USING PARTICULAR NETS IN DUGONG PROTECTED REGULATED WATERS (ZONE A)

Prohibited activities—Hervey Bay-Tin Can Bay (greater dugong protection area) regulated waters

**s 103** sub 2008 SL No. 448 s 15 (amd 2009 SL No. 114 s 4)

Prohibited activities—Mary River-Burrum River (dugong protection area) waters

s 104 sub 2009 SL No. 114 s 20 amd 2010 SL No. 164 s 30

Prohibited activities and regulated period—Hervey Bay (dugong protection area) waters

**s 105** sub 2009 SL No. 114 s 20

Prohibited activities—Hervey Bay-Great Sandy Strait waterways (dugong protection area) waters

s 106 sub 2009 SL No. 114 s 20 amd 2010 SL No. 164 s 31

Prohibited activities—Hervey Bay-Tin Can Bay (dugong protection area 4) waters

**s 107** om 2009 SL No. 114 s 21

Prohibited activities—Hervey Bay-Tin Can Bay (dugong protection area 5) waters

**s 108** om 2009 SL No. 114 s 21

**Prohibited activities** 

s 109 amd 2008 SL No. 156 s 7; 2008 SL No. 448 s 18 (amd 2009 SL No. 114 s 7)

Division 5—Upstart Bay (greater dugong protection area) regulated waters and included areas

**div hdg** sub 2008 SL No. 448 s 19

Prohibited activities—using mesh nets generally

s 110A ins 2008 SL No. 156 s 8 om 2008 SL No. 448 s 19

# Prohibited activities—Upstart Bay (greater dugong protection area) regulated waters

**s 111** sub 2008 SL No. 448 s 19 (amd 2009 SL No. 114 s 8)

# Prohibited activities—using set mesh net offshore or net neither fixed nor hauled

s 112 sub 2008 SL No. 156 s 9 om 2008 SL No. 448 s 19

### Prohibited activities—using set mesh nets in rivers or creeks

**s 113** om 2008 SL No. 448 s 19

#### Prohibited activities

sub 2008 SL No. 156 s 10; 2008 SL No. 448 s 20 (amd 2009 SL No. 114 s 9)

### Prohibited activities—using mesh nets generally

s 116 amd 2008 SL No. 156 s 11; 2008 SL No. 314 s 21 sub 2008 SL No. 448 s 21 (amd 2009 SL No. 114 s 10)

## Prohibited activities—using set mesh nets in rivers or creeks

**s 116A** ins 2008 SL No. 448 s 21

# Prohibited activities—using mesh nets generally

s 119 amd 2008 SL No. 156 s 2 sch sub 2008 SL No. 448 s 22 (amd 2009 SL No. 114 s 11)

# Using mesh nets in offshore waters

**s 120** sub 2008 SL No. 448 s 22

#### Using set mesh nets in nearshore waters

**s 120A** ins 2008 SL No. 448 s 22

# Using set mesh nets on a headland

**s 121** amd 2008 SL No. 448 s 23

### Using set mesh nets in rivers or creeks

s 122 amd 2008 SL No. 448 s 24

#### Using a mesh, ring or seine net

s 123 amd 2008 SL No. 156 s 2 sch om 2008 SL No. 448 s 25

# Particular activities involving regulated fish are prohibited activities

s 141 amd 2008 SL No. 448 s 26; 2009 SL No. 114 s 22

### Regulated fish declarations may apply differently

s 143 amd 2008 SL No. 448 s 27

# When s 144 applies despite other regulated fish declarations

**s 146** amd 2009 SL No. 61 s 14

#### **Moreton Bay bug**

**prov hdg** amd 2009 SL No. 61 s 15(1) **s 156** amd 2009 SL No. 61 s 15(2)

Fin fish (general provisions)

**prov hdg** sub 2008 SL No. 448 s 28(1) s **157** amd 2008 SL No. 448 s 28(2)

Fin fish (interdorsal length for shark or ray)

**s 157A** ins 2008 SL No. 448 s 29

Mud crab

s 158 sub 2009 SL No. 213 s 21

Three-spotted crab

**prov hdg** sub 2009 SL No. 61 s 16(1) **s 161** amd 2009 SL No. 61 s 16(2)

Possession of regulated fish obtained from particular persons

**s 173** amd 2009 SL No. 33 s 10

CHAPTER 4—OTHER FISHERIES DECLARATIONS PART 1—REGULATED FISHING APPARATUS DECLARATIONS

Operation of pt 1

**s 176** amd 2010 SL No. 35 s 5 sch 1

Regulation of commercial fishing apparatus

**s 178** amd 2009 SL No. 61 s 17

**Division 4—Declarations for recreational fishers** 

Subdivision 1—Regulation of particular fishing apparatus in non-tidal waters

**sdiv hdg** sub 2010 SL No. 35 s 6

Application of sdiv 1

**s 182** sub 2010 SL No. 35 s 6

Prohibition of use of particular nets

**s 183** sub 2010 SL No. 35 s 6

Scoop nets

**s 184** sub 2010 SL No. 35 s 6

Canister traps

**s 185** amd 2008 SL No. 384 s 7

sub 2010 SL No. 35 s 6

Collapsible traps

**s 185A** ins 2008 SL No. 384 s 8

sub 2010 SL No. 35 s 6

**Dillies** 

**s 185B** ins 2010 SL No. 35 s 6

**Funnel traps** 

**s 185C** ins 2010 SL No. 35 s 6

Round traps

**s 185D** ins 2010 SL No. 35 s 6

Freshwater traps

**s 185E** ins 2010 SL No. 35 s 6

Fishing lines and hooks

**s 185F** ins 2010 SL No. 35 s 6

Application of sdiv 2

**s 186** amd 2010 SL No. 35 s 5 sch 1

Cast nets

**s 187A** ins 2010 SL No. 35 s 7

Scoop nets

**s 187B** ins 2010 SL No. 35 s 7

Seine nets

**s 187C** ins 2010 SL No. 35 s 7

Using crab apparatus

**s 188** amd 2008 SL No. 384 s 9; 2009 SL No. 213 s 22; 2008 SL No. 431 s 17; 2011

SL No. 106 s 9

Using fishing lines and hooks

**s 189** amd 2008 SL No. 156 s 12

Using shell dredges

**s 192** sub 2008 SL No. 448 s 30; 2010 SL No. 35 s 8

Using seine nets

**s 193** amd 2008 SL No. 156 s 13

sub 2008 SL No. 448 s 30 om 2010 SL No. 35 s 8

Using spears or spear guns

**s 194** amd 2008 SL No. 156 s 14

Taking fish using fishing apparatus

**s 197** sub 2008 SL No. 448 s 31

**CHAPTER 5—AUTHORITIES** 

Types of permits

s 204 amd 2010 SL No. 35 s 9

Types of licences

s 205 amd 2009 SL No. 33 s 11

Types of quota authorities under regulation

**s 206** sub 2010 SL No. 35 s 10

Types of quota authorities under management plans

s 207 amd 2010 SL No. 35 s 5 sch 1

Authorisations subject to regulation, management plans and authorities

s 208 amd 2008 SL No. 156 ss 15, 2 sch

Authorities that continue after holder's death—Act, s 70C

**s 212** amd 2009 SL No. 33 s 12

Authorities in which inspectors may have an interest

**s 213** amd 2010 SL No. 35 s 5 sch 1

Authorisation under resource allocation authority

s 216 amd 2009 SL No. 280 s 76

PART 4—PERMITS

Restriction on issue of permit for taking or possessing maray or Australian sardine

**prov hdg** amd 2009 SL No. 61 s 18(1) **s 218** amd 2009 SL No. 61 s 18(2)

**Developmental fishing permit** 

**s 219** amd 2009 SL No. 33 s 13

**Indigenous fishing permit** 

s 220 amd 2009 SL No. 33 s 14

Stocked impoundment permit

**s 220A** ins 2010 SL No. 35 s 11

Division 3—Conditions under particular permits

div 3 (s 220B) ins 2010 No. 35 s 11

PART 5—LICENCES, OTHER THAN LICENCES FOR COMMERCIAL FISHING

Division 1—Carrier boat licence

**div hdg** prev div 1 hdg om 2009 SL No. 33 s 15

pres div 1 hdg (prev div 2 hdg) renum 2009 SL No. 33 s 16

Authorisation under a buyer licence

**s 221** om 2009 SL No. 33 s 15

Conditions of a buyer licence

**s 222** om 2009 SL No. 33 s 15

Restriction on issue of licence for commercial spanner crab fishery (managed area A)

s 222A ins 2010 SL No. 35 s 12 amd 2011 SL No. 106 s 10

Restriction on issue of licence for commercial spanner crab fishery (managed area B)

s 222B ins 2010 SL No. 35 s 12 amd 2011 SL No. 106 s 11

**Division 2—Charter fishing licence** 

**div hdg** (prev div 3 hdg) renum 2009 SL No. 33 s 16

Condition of charter fishing licence

s 225 amd 2009 SL No. 61 s 19

Authorisation—commercial fisher

**s 232** amd 2009 SL No. 33 s 17; 2010 SL No. 164 s 32

Authorisation—assistant fisher

**s 233** amd 2010 SL No. 164 s 33

Authorisation under a commercial fishing boat licence

**s 246** amd 2009 SL No. 33 s 18

General conditions of a commercial fishing boat licence

**s 247** amd 2008 SL No. 448 s 32; 2010 SL No. 164 s 34

Authorisation under a commercial harvest fishery licence

**s 248** amd 2009 SL No. 33 s 19; 2010 SL No. 35 s 5 sch 1; 2010 SL No. 164 s 35

CHAPTER 6—GENERAL PROVISIONS ABOUT FISHERY SYMBOLS

Particular fishery symbols included in particular management plans

s 250 amd 2008 SL No. 448 s 33; 2010 SL No. 35 s 5 sch 1; 2011 SL No. 106 s 12

PART 3—WRITING FISHERY SYMBOLS

Writing fishery symbols on commercial fishing boat or harvest fishery licence

s 251 amd 2010 SL No. 35 s 5 sch 1

Restriction on writing fishery symbol 'E'

**s 252A** ins 2010 SL No. 35 s 13

Restriction on writing fishery symbol 'C2'

**s 253A** ins 2010 SL No. 35 s 14

Restriction on writing fishery symbol 'C3'

s 253B ins 2010 SL No. 35 s 14

Division 3—Fishery symbols on licences for use of boats of particular lengths

**div hdg** ins 2010 SL No. 164 s 36

**Definition for div 3** 

**s 253C** ins 2010 SL No. 164 s 36

Restriction on writing fishery symbols on licences allowing the use of boats of particular lengths in commercial fisheries

s **254** amd 2010 SL No. 164 37

**Exception for surrender or amendment of authority** 

s 254A ins 2010 SL No. 164 s 38

Exception for particular fishery symbol movement applications

**s 254B** ins 2010 SL No. 164 s 38

Authorisation under licences on which fishery symbols are written

**s 260** amd 2010 SL No. 164 s 39

Fishery symbol does not authorise taking fish in particular Joint Authority fisheries

**s 261** amd 2010 SL No. 164 s 40

Restriction on amending a licence to reflect boat modification or replacement

**s 261A** ins 2010 SL No. 164 s 41

Taking particular fish

s 265 amd 2008 SL No. 448 s 34

Using fishing apparatus

s 266 amd 2008 SL No. 448 s 35

Taking fish in a particular way

s 267 amd 2008 SL No. 448 s 36

Taking fish during a fishery period

**s 268** amd 2008 SL No. 448 s 37

Conditions of licence may apply in more than 1 way

**s 270** amd 2010 SL No. 164 s 42

Conditions of licences on which more than 1 fishery symbol is written

**s 271** amd 2010 SL No. 164 s 43

Condition of licence if fishery symbol identifies more than 1 fishery

**s 271A** ins 2008 SL No. 448 s 38

CHAPTER 7—COMMERCIAL HARVEST FISHERIES

Other conditions about taking fish

s 277 amd 2010 SL No. 164 s 44

Use of mesh nets

**prov hdg** amd 2010 SL No. 164 s 45 **s 281** amd 2010 SL No. 164 s 45

Selling fish

s 286 amd 2009 SL No. 33 s 20

Selling fish under the licence

s 289 om 2009 SL No. 33 s 21

Selling bêche-de-mer

**s 299** amd 2009 SL No. 33 s 22

VMS equipment and other requirements apply

s 300 amd 2010 SL No. 164 s 46

Who may take coral

**s 306** amd 2010 SL No. 164 s 47

Selling coral

**s 310** amd 2009 SL No. 33 s 23

PART 3A—EEL FISHERY ('E')

**pt hdg** ins 2010 SL No. 35 s 15

**Division 1—Definition** 

div 1 (s 310A) ins 2010 SL No. 35 s 15

Division 2—Fishery symbol and area

div 2 (ss 310B-310C) ins 2010 SL No. 35 s 15

**Division 3—General conditions** 

div 3 (ss 310D-310I) ins 2010 SL No. 35 s 15

**Division 4—Requirements for eel traps and round eel traps** div 4 (ss 310,J-310P) ins 2010 SL No. 35 s 15

Division 5—Requirements for using eel traps and round eel traps div 5 (ss 310Q-310S) ins 2010 SL No. 35 s 15

Use of primary boats

**s 317** amd 2008 SL No. 448 s 39

Selling molluscs

**s 319** om 2009 SL No. 33 s 24

Selling shell grit

s **327** om 2009 SL No. 33 s 25

Selling star sand

s 335 om 2009 SL No. 33 s 26

**Selling trochus** 

s **345** om 2009 SL No. 33 s 27

Selling juvenile eels

s 354 om 2009 SL No. 33 s 28

Selling oysters

**s 363** om 2009 SL No. 33 s 29

Nominees for taking or selling beachworms

s 373A ins 2009 SL No. 61 s 20

Who may take beachworms

s 374 sub 2009 SL No. 61 s 20

Selling beachworms

s 377 om 2009 SL No. 33 s 30

Nominees for taking or selling bloodworms

s 381A ins 2009 SL No. 61 s 21

Who may take bloodworms

s 382 sub 2009 SL No. 61 s 21

**Selling bloodworms** 

s 384 om 2009 SL No. 33 s 31

Nominees for taking or selling marine yabbies

**s 388A** ins 2009 SL No. 61 s 22

Who may take marine yabbies

389 sub 2009 SL No. 61 s 22

Selling marine yabbies

**s 392** om 2009 SL No. 33 s 32

### **CHAPTER 8—COMMERCIAL LINE FISHERIES**

# PART 3—LINE FISHERY (GULF OF CARPENTARIA—SPANISH MACKEREL AND OTHER FIN FISH) ('L4')

**pt hdg** amd 2009 SL No. 61 s 23

What is the "line fishery (Gulf of Carpentaria—spanish mackerel and other fin fish)"

**prov hdg** amd 2009 SL No. 61 s 24(1)

**s 409** amd 2009 SL No. 61 s 24(2)

Fishery area

s 411 amd 2009 SL No. 61 s 25

What fish may be taken

s 412 amd 2008 SL No. 448 s 40; 2009 SL No. 61 s 26

Permitted ways of taking fin fish

**s 429** amd 2010 SL No. 164 s 48

**CHAPTER 9—COMMERCIAL NET FISHERIES** 

PART 1—GENERAL NETTING AND OCEAN BEACH FISHERIES ('K1' TO 'K8')

**pt hdg** sub 2008 SL No. 448 s 41

Division 1—Net fishery (general netting and ocean beach—area 1) ('K1')

**div hdg** sub 2008 SL No. 448 s 41

What is the "net fishery (general netting and ocean beach—area 1)"

**s 435** sub 2008 SL No. 448 s 41

Fishery area

s 437 amd 2008 SL No. 448 s 42

Division 2—Net fishery (general netting and ocean beach—area 2) ('K2')

**div hdg** sub 2008 SL No. 448 s 43

What is the "net fishery (general netting and ocean beach—area 2)"

s 438 sub 2008 SL No. 448 s 43

Fishery area

s 440 amd 2008 SL No. 448 s 44

Division 3—Net fishery (general netting and ocean beach—area 3) ('K3')

**div hdg** sub 2008 SL No. 448 s 45

What is the "net fishery (general netting and ocean beach—area 3)"

s 441 sub 2008 SL No. 448 s 45

Fishery area

**s 443** amd 2008 SL No. 448 s 46; 2009 SL No. 176 s 19

Division 4—Net fishery (general netting and ocean beach—area 4) ('K4')

**div hdg** sub 2008 SL No. 448 s 47

What is the "net fishery (general netting and ocean beach—area 4)"

**s 444** sub 2008 SL No. 448 s 47

```
Fishery area
s 446
           amd 2008 SL No. 448 s 48
Division 5—Net fishery (general netting and ocean beach—area 5) ('K5')
           sub 2008 SL No. 448 s 49
div hdg
What is the "net fishery (general netting and ocean beach—area 5)"
           sub 2008 SL No. 448 s 49
s 447
Fishery area
s 449
           amd 2008 SL No. 448 s 50
Division 6—Net fishery (general netting and ocean beach—area 6) ('K6')
           sub 2008 SL No. 448 s 51
div hdg
What is the "net fishery (general netting and ocean beach—area 6)"
s 450
           sub 2008 SL No. 448 s 51
Fishery area
           amd 2009 SL No. 61 s 27; 2008 SL No. 448 s 52
s 452
Division 7—Net fishery (general netting and ocean beach—area 7) ('K7')
div hdg
           sub 2008 SL No. 448 s 53
What is the "net fishery (general netting and ocean beach—area 7)"
s 453
           sub 2008 SL No. 448 s 53
Fishery area
s 455
           amd 2008 SL No. 448 s 54
Division 8—Net fishery (general netting and ocean beach—area 8) ('K8')
           sub 2008 SL No. 448 s 55
div hdg
What is the "net fishery (general netting and ocean beach—area 8)"
s 456
           sub 2008 SL No. 448 s 55
Fishery area
s 458
           amd 2008 SL No. 448 s 56
Application of div 9
           sub 2008 SL No. 448 s 57
s 459
What fish may be taken
           amd 2008 SL No. 156 s 2 sch
Use of seine nets in original fishery area
prov hdg amd 2008 SL No. 448 s 58(1)
s 464
           amd 2008 SL No. 448 s 58(2)
PART 2—NET FISHERY (EAST COAST No. 1) ('K1'-'K8', 'N1', 'N2', 'N4', 'N10')
           sub 2008 SL No. 448 s 59
pt hdg
```

What is the "net fishery (east coast no. 1)"

amd 2008 SL No. 448 s 60

s 468

Division 2—Fishery symbols and area

**div hdg** sub 2008 SL No. 448 s 61

Fishery symbols

**s 469** sub 2008 SL No. 448 s 61

Fishery area

**s 470** sub 2008 SL No. 448 s 61

What fish may be taken

**s 471** amd 2008 SL No. 156 s 2 sch

Permitted ways of taking fish

s 472 amd 2008 SL No. 156 s 2 sch sub 2008 SL No. 448 s 62

Use of seine nets to take prawns in Lake Weyba

**s 473 prov hdg** amd 2008 SL No. 448 s 63

Use of mesh nets in Lakes Cootharaba, Cooroibah and Weyba

**s 474** amd 2008 SL No. 448 s 64

Use of seine nets to take prawns north of the Mary River

**s 475 prov hdg** amd 2008 SL No. 448 s 65

Use of general purpose mesh nets south of Baffle Creek

s 476 amd 2008 SL No. 156 s 2 sch sub 2008 SL No. 448 s 66

Use of general purpose mesh nets north of Baffle Creek

s 477 amd 2008 SL No. 156 s 2 sch sub 2008 SL No. 448 s 66

Use of mesh or seine nets north of Baffle Creek

s 478 amd 2008 SL No. 156 s 2 sch om 2008 SL No. 448 s 66

Use of nets that are neither fixed nor hauled in offshore waters of Keppel Bay

**s 479** amd 2008 SL No. 156 s 2 sch

sub 2008 SL No. 448 s 67 (amd 2009 SL No. 114 s 12)

Use of nets that are neither fixed nor hauled in offshore waters—generally

**s 480** amd 2008 SL No. 156 s 2 sch

sub 2008 SL No. 448 s 68 (amd 2009 SL No. 114 s 13)

Use of general purpose mesh nets in nearshore waters

s **481** amd 2008 SL No. 156 s 2 sch sub 2008 SL No. 448 s 68

Use of general purpose mesh nets in rivers and creeks

s 482 sub 2008 SL No. 448 s 68

Division 5—Use of set mesh nets in particular areas within the fishery area

**div hdg** sub 2008 SL No. 448 s 68

Use of set mesh nets in offshore waters south of Baffle Creek

**s 483** sub 2008 SL No. 448 s 68

Use of set mesh nets in offshore waters of Keppel Bay

**s 484** sub 2008 SL No. 448 s 68

Use of set mesh nets in offshore waters north of Baffle Creek

s 485 sub 2008 SL No. 448 s 68

Use of set mesh nets in offshore waters

**s 486** om 2008 SL No. 448 s 68

Use of set pocket nets in rivers

s **487** amd 2008 SL No. 448 s 69

**Division 7—Other conditions** 

**div hdg** prev div 7 hdg om 2008 SL No. 448 s 70

pres div 7 hdg (prev div 8 hdg) renum 2008 SL No. 448 s 71

Use of tunnel nets

**s 488** om 2008 SL No. 448 s 70

**Use of primary boats** 

s 489 sub 2008 SL No. 448 s 72 (amd 2009 SL No. 114 s 14)

Use of tender boats

**s 490** amd 2008 SL No. 448 s 73

Permitted distance for an assistant fisher to be under direction

**s 491** sub 2008 SL No. 448 s 74

Marking nets

**s 492** amd 2008 SL No. 156 s 2 sch

sub 2008 SL No. 448 s 74

PART 3—NET FISHERY (EAST COAST No. 2) ('N2')

**pt hdg** sub 2008 SL No. 448 s 75

What is the "net fishery (east coast no. 2)"

**s 493** sub 2008 SL No. 448 s 75

Fishery area

s 495 sub 2008 SL No. 448 s 76

What fish may be taken

**s 496** amd 2008 SL No. 156 s 2 sch; 2008 SL No. 314 s 22

Permitted ways of taking fish

**s 497** sub 2008 SL No. 448 s 77

Use of set mesh nets in nearshore waters between Burnett River and Baffle Creek

**s 497A** ins 2008 SL No. 448 s 77

Use of set mesh nets in nearshore waters between Baffle Creek and Cape Flattery

**s 498** sub 2008 SL No. 448 s 77

Use of set mesh nets in rivers and creeks between Kauri Creek and Cape Flattery

**s 499** amd 2008 SL No. 448 s 78

Use of mesh nets in offshore waters between Baffle Creek and Cape Flattery

s 500 amd 2008 SL No. 156 s 2 sch om 2008 SL No. 448 s 79

Use of set mesh nets in offshore waters between Baffle Creek and Cape Flattery

s **501** om 2008 SL No. 448 s 79

Use of set mesh nets in rivers and creeks north of Cape Flattery

s **502** amd 2008 SL No. 448 s 80

Use of set mesh nets in nearshore waters north of Cape Flattery

s 503 sub 2008 SL No. 448 s 81

Use of primary boats

s 504 amd 2009 SL No. 114 s 23

PART 4—NET FISHERY (EAST COAST No. 3) ('N4')

**pt hdg** sub 2008 SL No. 448 s 82

**Division 1—Definition** 

**div hdg** sub 2008 SL No. 448 s 82

What is the "net fishery (east coast no. 3)"

**s 508** sub 2008 SL No. 448 s 82

Division 2—Fishery symbol and area

**div hdg** sub 2008 SL No. 448 s 82

Fishery symbol

s 509 sub 2008 SL No. 448 s 82

Fishery area

s 510 sub 2008 SL No. 448 s 82

Division 3—Taking fish

**div hdg** sub 2008 SL No. 448 s 82

What fish may be taken

s 511 amd 2008 SL No. 156 s 2 sch; 2008 SL No. 314 s 23

sub 2008 SL No. 448 s 82

Permitted ways of taking fish

**s 512** amd 2008 SL No. 156 s 2 sch

sub 2008 SL No. 448 s 82

Division 4—Use of mesh nets

**div hdg** sub 2008 SL No. 448 s 82

Use of nets that are neither fixed nor hauled in Keppel Bay

s 513 amd 2008 SL No. 156 s 2 sch sub 2008 SL No. 448 s 82

### Use of nets that are neither fixed nor hauled

s **514** amd 2008 SL No. 156 s 2 sch sub 2008 SL No. 448 s 82

#### Use of set mesh nets in Keppel Bay

s 515 amd 2008 SL No. 156 s 2 sch sub 2008 SL No. 448 s 82

### Use of set mesh nets in offshore waters

s 516 amd 2008 SL No. 156 s 2 sch sub 2008 SL No. 448 s 82

### **Division 5—Other conditions**

**div hdg** sub 2008 SL No. 448 s 82

# Use of primary boats

**s 517** sub 2008 SL No. 448 s 82

### Use of tender boats

**s 518** sub 2008 SL No. 448 s 82

#### Permitted distance for an assistant fisher to be under direction

**s 519** sub 2008 SL No. 448 s 82

#### Marking nets

s 520 sub 2008 SL No. 448 s 82

### Division 6—Use of tunnel nets

**div hdg** om 2008 SL No. 448 s 82

### VMS equipment requirements

s 521 sub 2008 SL No. 448 s 82

amd 2010 SL No. 164 s 49; 2011 SL No. 106 s 13

### **Division 7—Other conditions**

**div hdg** om 2008 SL No. 448 s 82

# PART 4A—NET FISHERY (EAST COAST No. 4) ('N10')

**pt hdg** ins 2008 SL No. 448 s 82

### What is the "net fishery (east coast no. 4)"

s 522 sub 2008 SL No. 448 s 82

# Fishery symbol

s 523 sub 2008 SL No. 448 s 82

# Fishery area

s **524** sub 2008 SL No. 448 s 82

### What fish may be taken

s **525** amd 2008 SL No. 156 s 2 sch sub 2008 SL No. 448 s 82

### Permitted ways of taking fish

s 525A ins 2008 SL No. 448 s 82 (amd 2009 SL No. 114 s 15)

Use of tunnel nets

s 525B ins 2008 SL No. 448 s 82; 2009 SL No. 176 s 20

Use of primary boats

**s 525C** ins 2008 SL No. 448 s 82

Use of tender boats

**s 525D** ins 2008 SL No. 448 s 82

Permitted distance for an assistant fisher to be under direction

**s 525E** ins 2008 SL No. 448 s 82

Marking nets

**s 525F** ins 2008 SL No. 448 s 82

PART 5—NET FISHERY (No. 11) ('N11')

**pt hdg** sub 2008 SL No. 448 s 82

What is the "net fishery (no. 11)"

**prov hdg** amd 2008 SL No. 448 s 83(1) **s 526** amd 2008 SL No. 448 s 83(2)

Fishery symbol

s 527 amd 2008 SL No. 448 s 84

Fishery area

**s 528** sub 2008 SL No. 448 s 85

What fish may be taken

s 529 amd 2008 SL No. 156 s 2 sch

Permitted ways of taking fish

s 530 amd 2008 SL No. 448 s 86

Use of mesh nets in particular offshore and nearshore waters

s 533 sub 2008 SL No. 448 s 87

Use of mesh nets in other offshore and nearshore waters

**s 533A** ins 2008 SL No. 448 s 87

Use of mesh nets in rivers and creeks

**s 533B** ins 2008 SL No. 448 s 87

Marking nets

s 535A ins 2008 SL No. 448 s 88

PART 6—NET FISHERY (BAIT No. 2) ('N7')

**pt hdg** om 2008 SL No. 448 s 89

What is the "net fishery (bait no. 2)"

s 536 om 2008 SL No. 448 s 89

Fishery symbol

s 537 om 2008 SL No. 448 s 89

Fishery area

s 538 om 2008 SL No. 448 s 89

What fish may be taken

s 539 amd 2008 SL No. 156 s 2 sch om 2008 SL No. 448 s 89

Permitted ways of taking fish

s 540 amd 2008 SL No. 156 s 2 sch om 2008 SL No. 448 s 89

Use of primary boats

**s 541** om 2008 SL No. 448 s 89

**Use of nets south of Baffle Creek** 

s **542** om 2008 SL No. 448 s 89

Use of nets north of Baffle Creek

**s 543** om 2008 SL No. 448 s 89

Use of tender boats

**s 544** om 2008 SL No. 448 s 89

Permitted distance for an assistant fisher to be under direction

**s 545** om 2008 SL No. 448 s 89

CHAPTER 10—LICENCES FOR SPANISH MACKEREL

PART 2—PROVISIONS ABOUT SM UNITS

**Division 1—General provisions** 

**div hdg** amd 2010 SL No. 164 s 50

Restriction on issue of SM units

**s 556A** ins 2010 SL No. 164 s 51

**Entitlement under SM unit** 

s 557 amd 2008 SL No. 156 s 2 sch; 2010 SL No. 164 s 52

Adjusted weight equivalent for SM units

**s 557A** ins 2010 SL No. 164 s 53

Unloaded fish notice is evidence of use of entitlement

s 562 amd 2009 SL No. 176 s 21

Notices to chief executive

s 566 amd 2011 SL No. 106 s 14

**CHAPTER 11—OTHER COMMERCIAL FISHERIES** 

What fish may be taken

**s 595** amd 2010 SL No. 35 s 5 sch 1

Permitted ways of taking crabs

s 596 amd 2008 SL No. 384 s 10: 2008 SL No. 431 s 18

Use of particular crab apparatus

**s 596A** ins 2008 SL No. 384 s 11

amd 2009 SL No. 213 s 23(1) reloc 2009 SL No. 213 s 23(2)

# Possession of crab apparatus

s 596B ins 2008 SL No. 384 s 11 reloc 2009 SL No. 213 s 24

### Marking of fishing apparatus

**s 600** amd 2008 SL No. 384 s 12

# PART 1A—COMMERCIAL SPANNER CRAB FISHERY (MANAGED AREA A) ('C2')

**pt hdg** ins 2010 SL No. 35 s 16

**Division 1—Definition** 

div 1 (s 600A) ins 2010 SL No. 35 s 16

Division 2—Fishery symbol and area

div 2 (ss 600B-600C) ins 2010 SL No. 35 s 16

# Division 3—Taking spanner crab under the licence

div 3 (ss 600D-600F) ins 2010 SL No. 35 s 16

# Division 4—General requirements for dillies

div 4 (ss 600G-600I) ins 2010 SL No. 35 s 16

Division 5—Annual quota

div 5 (s 600J) ins 2010 SL No. 35 s 16

**Division 6—Other conditions** 

div 6 (s 600K-600M) ins 2010 SL No. 35 s 16

### Division 7—Provisions about ITQ units

**div hdg** ins 2010 SL No. 35 s 16

# Subdivision 1—General provisions

**sdiv hdg** ins 2010 SL No. 35 s 16

amd 2010 SL No. 164 s 54

Nature of an ITQ unit

s 600N ins 2010 SL No. 35 s 16

#### Restriction on issue of ITQ units

**s 600NA** ins 2010 SL No. 164 s 55

**Subdivision 2—Entitlement** 

sdiv 2 (ss 600O-600R) ins 2010 SL No. 35 s 16

# Subdivision 3—ITQ unit certificates

sdiv 3 (s 600S-600T) ins 2010 SL No. 35 s 16

### Subdivision 4—Transfer of ITO units

sdiv 4 (s 600U-600W) ins 2010 SL No. 35 s 16

# PART 1B—COMMERCIAL SPANNER CRAB FISHERY (MANAGED AREA B) ('C3')

**pt hdg** ins 2010 SL No. 35 s 16

**Division 1—Definition** 

div 1 (s 600X) ins 2010 SL No. 35 s 16

Division 2—Fishery symbol and area

div 2 (ss 600Y-600Z) ins 2010 SL No. 35 s 16

Division 3—Taking spanner crab under the licence

div 3 (ss 600ZA-600ZC) ins 2010 SL No. 35 s 16

Division 4—Daily quota

div 4 (s 600ZD) ins 2010 SL No. 35 s 16

**Division 5—Other conditions** 

div 5 (ss 600ZE-600ZH) ins 2010 SL No. 35 s 16

PART 2—COMMERCIAL CRAYFISH AND ROCKLOBSTER FISHERY ('R')

**pt hdg** amd 2009 SL No. 61 s 28

What is the "commercial crayfish and rocklobster fishery"

**prov hdg** amd 2009 SL No. 61 s 29 **s 601** amd 2009 SL No. 61 s 29

What fish may be taken

**s 604** amd 2009 SL No. 61 s 30

Permitted ways of taking crayfish and rocklobster

s 605 prov hdg amd 2009 SL No. 61 s 31

Annual quota

**s 605A** ins 2008 SL No. 431 s 19

PART 2A—COMMERCIAL SHARK AND RAY FISHERY ('S')

**pt hdg** ins 2008 SL No. 448 s 90

What is the "commercial shark and ray fishery"

s 608A ins 2008 SL No. 448 s 90

Fishery symbol

**s 608B** ins 2008 SL No. 448 s 90

What fish may be taken

s 608C ins 2008 SL No. 448 s 90 (amd 2009 SL No. 114 s 16)

amd 2010 SL No. 164 s 56

Relevant authorisations and conditions for taking fish

**s 608D** ins 2008 SL No. 448 s 90

Fishery period

**s 614** amd 2009 SL No. 213 s 26

Areas included in declared fish habitat area

**s 616** amd 2010 SL No. 164 s 57

Areas excluded from declared fish habitat area

**s 617** amd 2010 SL No. 164 s 58

Interpretation of fish habitat area plans

**s 619** amd 2010 SL No. 164 s 59

CHAPTER 13—FISHERIES OFFENCES AND RELATED MATTERS

Carrying fish taken for trade or commerce

**s 630** amd 2008 SL No. 431 s 20: 2009 SL No. 61 s 32

Buying Queensland fisheries resources before second point of sale

**s 631** om 2009 SL No. 33 s 33

Selling Queensland fisheries resources before second point of sale

**s 632** amd 2009 SL No. 33 s 34

Processing Queensland fisheries resources before second point of sale

s 633 om 2009 SL No. 33 s 35

Releasing aquaculture fisheries resources

s 634 amd 2010 SL No. 35 s 17

Carrying out particular development in declared fish habitat area

s 636 amd 2009 SL No. 280 s 77

Collecting dead marine wood from unallocated State land

s 637 amd 2009 SL No. 280 s 78

Taking freshwater fish from prescribed stocked impoundment using fishing or set

line

**s 640A** ins 2010 SL No. 35 s 18

PART 4—OTHER MATTERS

**pt hdg** ins 2008 SL No. 329 s 4

Prescribed fishing apparatus—Act, s 14

**s 642A** ins 2008 SL No. 329 s 4

Prescribed waters—Act, s 14

**s 642B** ins 2008 SL No. 329 s 4

amd 2008 SL No. 448 s 91

Meaning of "relevant quantity particulars"

**s 654** amd 2009 SL No. 61 s 33

Information requirements for wholesale sale of fisheries resources

**s 655** amd 2009 SL No. 33 s 36

Additional requirements for wholesale seller of fisheries resources

**s 656** sub 2009 SL No. 33 s 37

Additional requirements for wholesale buyer of fisheries resources

**s 657** sub 2009 SL No. 33 s 37

Further obligations for VMS malfunction

s 683A ins 2010 SL No. 164 s 60

Application of div 4

s 684 amd 2009 SL No. 61 s 34

VMS Exemption notice

**s 685** amd 2009 SL No. 61 s 35

Threshold percentage for declared fisheries resources—Act, s 154

**s 694** sub 2009 SL No. 61 s 36

Prescribed entities for delegating power to issue stocked impoundment permits—Act, s 21

**prov hdg** amd 2010 SL No. 35 s 5 sch 1

s **700** amd 2008 SL No. 209 s 20 sch 2; 2008 SL No. 448 s 92; 2010 SL No. 35 s 5

Codes for building work in declared fish habitat area

s 702 amd 2009 SL No. 280 s 79

Code for material change of use of premises for aquaculture

s 703 amd 2009 SL No. 280 s 80

Codes for operational work for constructing or raising a waterway barrier works

s 704 amd 2008 SL No. 369 s 28: 2009 SL No. 280 s 81

Codes for operational work completely or partly within a declared fish habitat area

s **705** amd 2009 SL No. 280 s 82

Codes for operational work that is the removal, destruction or damage of marine plants

s 706 amd 2008 SL No. 369 s 29; 2009 SL No. 280 s 83

What is the "relevant assessment fee"

s **709** amd 2008 SL No. 314 s 24; 2009 SL No. 176 s 22; 2010 SL No. 268 s 9; 2011

SL No. 106 s 15

Applicable fee if application relates to more than 1 development

**s 710** amd 2009 SL No. 176 s 23; 2010 SL No. 268 s 10

Other fees payable under the Act

**s 711** amd 2009 SL No. 176 s 24; 2009 SL No. 213 s 27

**Division 3—Allowances** 

**div hdg** om 2009 Act No. 24 s 536

Witness fees for persons appearing before the tribunal—Act, s 194

s 713 amd 2009 SL No. 183 s 26 om 2009 Act No. 24 s 536

CHAPTER 16—REPEAL AND TRANSITIONAL PROVISIONS

PART 2—TRANSITIONAL PROVISIONS

Division 1—Transitional provisions for original regulation

**div hdg** sub 2008 SL No. 448 s 93

**Subdivision 1—Definitions** 

**sdiv hdg** ins 2008 SL No. 448 s 93

#### **Definitions for div 1**

**prov hdg** amd 2008 SL No. 448 s 94(1) s 715 amd 2008 SL No. 448 s 94(2)

# Subdivision 2—General transitional provisions

**sdiv hdg** ins 2008 SL No. 448 s 95

Subdivision 3—Authorities

**sdiv hdg** ins 2008 SL No. 448 s 95

### Licences for boats longer than permitted length

**s 720** amd 2010 SL No. 164 s 61

### Subdivision 4—Particular fees

**sdiv hdg** ins 2008 SL No. 448 s 95

#### **Subdivision 5—SM units**

**sdiv hdg** ins 2008 SL No. 448 s 95

# Saving of operation of pt 13, div 3 of repealed regulation

**s 722** AIA s 20A applies (see s 722(a))

### Declaration of SM unit entitlement for 2009-2010 SM year

s 727 sub 2010 SL No. 164 s 62

# Division 2—Transitional provisions for the Fisheries Amendment Regulation (No. 5) 2008

**div hdg** prev div 2 hdg om 2008 SL No. 448 s 95 pres div 2 hdg ins 2008 SL No. 448 s 96

# Subdivision 1—Movement of fishery symbols from affected licences

**sdiv hdg** ins 2008 SL No. 448 s 96

#### **Definitions for sdiv 1**

s 728 prev s 728 om R1 (see RA s 40) pres s 728 ins 2008 SL No. 448 s 96

#### Temporary restriction on moving 'N1' fishery symbol from affected licence

s 729 prev s 729 om R1 (see RA s 40) pres s 729 ins 2008 SL No. 448 s 96

## Temporary restriction on moving relevant fishery symbol from affected licence

s 730 prev s 730 om R1 (see RA s 40) pres s 730 ins 2008 SL No. 448 s 96

# Combined movement of 'N1' with relevant fishery symbol not prevented

s 731 prev s 731 om R1 (see RA s 40) pres s 731 ins 2008 SL No. 448 s 96

#### **Undecided relevant movement application**

s 732 prev s 732 om R1 (see RA s 40) pres s 732 ins 2008 SL No. 448 s 96

# Removal of 'N1' fishery symbol from affected licence

s 733 prev s 733 om R1 (see RA s 40) pres s 733 ins 2008 SL No. 448 s 96

# Subdivision 2—Fees for fishery symbols 'N5' and 'N7'

**sdiv hdg** ins 2008 SL No. 448 s 96

# Fees continue to be payable for 'N5' and 'N7' fishery symbols for 2008–2009 financial year

s 734 prev s 734 om R1 (see RA s 40) pres s 734 ins 2008 SL No. 448 s 96

# Division 3—Transitional provisions for Primary Industries and Fisheries Legislation Amendment Regulation (No. 1) 2009

**div hdg** prev div 3 hdg om 2008 SL No. 448 s 95 pres div 3 hdg ins 2009 SL No. 33 s 38

### **Applications for buyer licence**

s 735 prev s 735 om R1 (see RA s 40) pres s 735 ins 2009 SL No. 33 s 38

# Buyer licence fees for accreditation holders under seafood food safety scheme

s 736 prev s 736 om R1 (see RA s 40) pres s 736 ins 2009 SL No. 33 s 38

# Division 4—Transitional provisions for Fisheries and Other Legislation Amendment and Repeal Regulation (No. 1) 2010

**div hdg** prev div 4 hdg om 2008 SL No. 448 s 95 pres div 4 hdg ins 2010 SL No. 35 s 19

### **Subdivision 1—Preliminary**

**sdiv hdg** ins 2010 SL No. 35 s 19

#### Definitions for div 4

s 737 prev s 737 om R1 (see RA s 40) pres s 737 ins 2010 SL No. 35 s 19

### **Subdivision 2—Stocked impoundment permits**

**sdiv hdg** ins 2010 SL No. 35 s 19

### **Stocked impoundment permits continue**

s 738 prev s 738 om R1 (see RA s 40) pres s 738 ins 2010 SL No. 35 s 19

### Undecided applications for stocked impoundment permits

**s 739** prev s 739 om R1 (see RA s 40) pres s 739 ins 2010 SL No. 35 s 19

### References to repealed provision in particular documents

**s 740** prev s 740 om R1 (see RA s 40) pres s 740 ins 2010 SL No. 35 s 19

# Subdivision 3—Licences for eel fishery

**sdiv hdg** ins 2010 SL No. 35 s 19

#### Licences continue

**s 741** prev s 741 om R1 (see RA s 40) pres s 741 ins 2010 SL No. 35 s 19

### Approved nominees under eel licences continue

s 742 prev s 742 om R1 (see RA s 40) pres s 742 ins 2010 SL No. 35 s 19

### Undecided applications for approval of nominee

s 743 prev s 743 om R1 (see RA s 40) pres s 743 ins 2010 SL No. 35 s 19

# Refused applications for approval of nominee

s 744 prev s 744 om R1 (see RA s 40) pres s 744 ins 2010 SL No. 35 s 19

## Subdivision 4—Licences for commercial spanner crab fisheries

**sdiv hdg** ins 2010 SL No. 35 s 19

### Licences continue

s 745 prev s 745 om R1 (see RA s 40) pres s 745 ins 2010 SL No. 35 s 19

### Subdivision 5—ITO units

**sdiv hdg** ins 2010 SL No. 35 s 19

# **ITQ** units continue

**s 746** prev s 746 om R1 (see RA s 40) pres s 746 ins 2010 SL No. 35 s 19

#### ITO unit certificates continue

**s 747** ins 2010 SL No. 35 s 19

### **Division 5—SM units**

**div hdg** om 2008 SL No. 448 s 95

#### CHAPTER 17—AMENDMENT OF PLANS AND REGULATIONS

**ch hdg** om R1 (see RA s 7(1)(k))

#### PART 1—AMENDMENT OF INTEGRATED PLANNING REGULATION 1998

**pt hdg** om R1 (see RA s 7(1)(k))

# PART 2—AMENDMENT OF MARINE PARKS (DECLARATION) REGULATION 2006

**pt hdg** om R1 (see RA s 7(1)(k))

# PART 3—AMENDMENT OF MARINE PARKS (GREAT BARRIER REEF COAST) ZONING PLAN 2004

**pt hdg** om R1 (see RA s 7(1)(k))

# PART 4—AMENDMENT OF MARINE PARKS (GREAT SANDY) ZONING PLAN 2006

**pt hdg** om R1 (see RA s 7(1)(k))

# PART 5—AMENDMENT OF NATURE CONSERVATION (DUGONG) CONSERVATION PLAN 1999

**pt hdg** om R1 (see RA s 7(1)(k))

# PART 6—AMENDMENT OF STATE PENALTIES ENFORCEMENT REGULATION 2000

**pt hdg** om R1 (see RA s 7(1)(k))

# PART 7—AMENDMENT OF TRANSPORT OPERATIONS (MARINE POLLUTION) REGULATION 1995

**pt hdg** om R1 (see RA s 7(1)(k))

#### SCHEDULE 1—REGULATED WATERS

**sch hdg** amd 2009 SL No. 176 s 25(1)

# PART 1—WATERS NAMED BY REFERENCE TO PARTICULAR FISH

amd 2008 SL No. 314 s 25(1); 2009 SL No. 61 s 37(1)–(2); 2009 SL No. 176 s 25(2); 2009 SL No. 213 s 28(1)

### PART 2—WATERS NAMED BY REFERENCE TO LOCATION

amd 2008 SL No. 156 s 2 sch; 2008 SL No. 314 s 25(2); 2008 SL No. 431 s 21; 2009 SL No. 61 s 37(3)

sub 2008 SL No. 448 s 97 (amd 2009 SL No. 61 s 3; 2009 SL No. 114 s 17) amd 2009 SL No. 176 s 25(3)–(28); 2009 SL No. 213 s 28(2)–(10); 2010 SL No. 164 s 63; 2010 SL No. 354 s 4; 2011 SL No. 106 s 16

# SCHEDULE 2—REGULATED FISH DECLARATIONS

**sch hdg** sub 2008 SL No. 448 s 98; 2009 SL No. 61 s 38

### PART 1—PRELIMINARY

**pt hdg** sub 2008 SL No. 448 s 98; 2009 SL No. 61 s 38

### Meaning of symbols used in sch 2

s 1 (prev s 747) renum 2008 SL No. 156 s 16(1) sub 2008 SL No. 448 s 98: 2009 SL No. 61 s 38

#### PART 2—FISH REGULATED SEPARATELY

amd 2008 SL No. 156 s 16(2)–(6); 2008 SL No. 384 s 13(1)–(4) sub 2008 SL No. 448 s 98; 2009 SL No. 61 s 38 amd 2009 SL No. 114 s 24(1)–(2); 2009 SL No. 213 s 29; 2009 SL No. 268 s 3; 2009 SL No. 33 s 39; 2010 SL No. 35 s 20; 2010 SL No. 164 s 64; 2011 SL No. 106 s 17

# PART 3—FISH REGULATED BY NUMBER SEPARATELY AND IN COMBINATION

amd 2008 SL No. 384 s 13(5) sub 2008 SL No. 448 s 98; 2009 SL No. 61 s 38 amd 2009 SL No. 114 s 24(3)–(4)

# SCHEDULE 3—DECLARED FISH HABITAT AREAS

sch 3 (prev sch 3 pt 2) amd 2009 SL No. 61 s 39(2)–(4); 2010 SL No. 35 s 5 sch 1 amd 2010 SL No. 164 s 65(2)

# PART 1—AREAS INCLUDING PARTICULAR TIDAL LAND

amd 2009 SL No. 61 s 39(1) om 2010 SL No. 164 s 65(1)

# PART 2—AREAS WITHIN OUTER BOUNDARIES ON FISH HABITAT AREA PLANS

**pt hdg** om 2010 SL No. 164 s 65(1)

#### SCHEDULE 4—DECLARED DISEASES

amd 2008 SL No. 314 s 26

# SCHEDULE 5—GLOSSARY OF SCIENTIFIC NAMES FOR PARTICULAR CORAL REEF FIN FISH SPECIES

sch hdg sch 5 amd 2009 SL No. 176 s 26 amd 2008 SL No. 448 s 99 sub 2009 SL No. 61 s 40 amd 2009 SL No. 114 s 25

# SCHEDULE 6—GLOSSARY OF SCIENTIFIC NAMES FOR PARTICULAR FISH OTHER THAN REGULATED CORAL REEF FIN FISH

**sch hdg** sub 2009 SL No. 61 s 41

### PART 1—NOXIOUS FISH

sub 2009 SL No. 61 s 41 amd 2010 SL No. 164 s 66

### PART 2—PARTICULAR NONINDIGENOUS FISH

sub 2009 SL No. 61 s 41

#### PART 3—PARTICULAR FRESHWATER FISH

sub 2009 SL No. 61 s 41

# PART 4—PARTICULAR FISH FOUND IN THE EAST COAST TRAWL FISHERY AREA

amd 2008 SL No. 384 s 14(1) sub 2009 SL No. 61 s 41 amd 2009 SL No. 213 s 30

# PART 5—PARTICULAR FISH TO WHICH EXTENDED BAG LIMITS APPLY

amd 2008 SL No. 448 s 100(1) sub 2009 SL No. 61 s 41

### PART 6—OTHER PARTICULAR FISH

amd 2008 SL No. 156 s 17; 2008 SL No. 384 s 14(2); 2008 SL No. 448 s 100(2)–(3) sub 2009 SL No. 61 s 41

amd 2009 SL No. 114 s 26; 2010 SL No. 164 s 67

# SCHEDULE 7—PRESCRIBED REFERENCE DOCUMENTS FOR SCIENTIFIC NAMES FOR FISH

amd 2008 SL No. 448 s 101; 2009 SL No. 61 s 42; 2010 SL No. 164 s 68

# SCHEDULE 8—FEES RELATING TO DEVELOPMENT UNDER PLANNING ACT

amd 2008 SL No. 314 s 27; 2009 SL No. 176 s 27; 2009 SL No. 280 s 84; 2010 SL No. 268 s 11; 2011 SL No. 106 s 18

# SCHEDULE 9—OTHER FEES

amd 2008 SL No. 431 s 22; 2008 SL No. 448 s 102; 2009 Act No. 24 s 537; 2009 SL No. 33 s 40; 2010 SL No. 35 s 21 sub 2011 SL No. 106 s 19

### SCHEDULE 10—DEFINED PORT AREAS

**sch hdg** amd 2009 SL No. 176 s 28

#### SCHEDULE 10A—PRESCRIBED STOCKED IMPOUNDMENTS

ins 2010 SL No. 35 s 22

# SCHEDULE 10B—RIVER BASINS WHERE NONINDIGENOUS FISHERIES RESOURCES CAN NOT BE RELEASED

ins 2010 SL No. 35 s 22

# SCHEDULE 10C—RIVER BASINS WHERE AQUACULTURE FISHERIES RESOURCES CAN BE RELEASED

ins 2010 SL No. 35 s 22

# SCHEDULE 10D—RIVER BASINS WHERE PARTICULAR FISH CAN BE USED AS LIVE BAIT

ins 2010 SL No. 35 s 22

# SCHEDULE 11—DICTIONARY

### PART 1—EXTENDED DEFINITIONS

References to "drainage divisions"

**s 2** sub 2010 SL No. 35 s 23(1)

### Meaning of "fishing line"

**s 2A** ins 2008 SL No. 156 s 18(1)

amd 2010 SL No. 35 s 23(2)–(3); 2010 SL No. 164 s 69(1)–(2)

### Meaning of "nearshore waters"

s 4A ins 2008 SL No. 448 s 103(1) (amd 2009 SL No. 114 s 18)

### Meaning of "mesh size" of a net

**s 6** amd 2008 SL No. 448 s 103(2)–(3)

# Meaning of "offshore waters"

**s 6A** ins 2008 SL No. 448 s 103(1)

### Meaning of "prescribed stocked impoundment"

**s 6B** ins 2010 SL No. 35 s 23(4)

### Meaning of "recreational fisher" and "recreational fishing"

**s 8** amd 2008 SL No. 384 s 15(1

# References to "river basins" by name or reference number

**s 9** sub 2010 SL No. 35 s 23(5)

```
When is a mesh net a "set mesh net"
s 9A
           ins 2008 SL No. 448 s 103(1)
References to a "stock" of fish by location
           ins 2010 SL No. 35 s 23(6)
s 9B
PART 2—OTHER DEFINITIONS
           def "annual" sub 2010 SL No. 35 s 23(7)–(8)
           def "annual quota" ins 2010 SL No. 35 s 23(8)
           def "back net" sub 2008 SL No. 448 s 103(4)–(5)
           def "barramundi (central east coast stock)" ins 2010 SL No. 35 s 23(8)
           def "barramundi (east coast Cape York stock)" ins 2010 SL No. 35 s 23(8)
           def "barramundi (mid north-east coast stock)" ins 2010 SL No. 35 s 23(8)
           def "barramundi (north-west Cape York stock)" ins 2010 SL No. 35 s
              23(8)
           def "barramundi (south-east coast stock)" ins 2010 SL No. 35 s 23(8)
           def "barramundi (south-east Gulf of Carpentaria stock)" ins 2010 SL No.
              35 s 23(8)
           def "bottom set line" sub 2008 SL No. 156 s 18(2)-(3); 2010 SL No. 164 s
              69(3)-(4)
           def "buyer licence" om 2009 SL No. 33 s 41
           def "C2 fishery licence" ins 2010 SL No. 35 s 23(8)
           def "commercial fishery" sub 2008 SL No. 448 s 103(4)–(5)
           def "cross-line" ins 2010 SL No. 35 s 23(8)
           def "dam" ins 2010 SL No. 35 s 23(8)
           def "drop line" sub 2008 SL No. 156 s 18(2)-(3); 2010 SL No. 164 s
              69(3)-(4)
           def "drum line" ins 2008 SL No. 156 s 18(3)
           def "east coast trawl fishery area" amd 2011 SL No. 106 s 20(1)
           def "East Coast Trawl Plan" amd 2011 SL No. 106 s 20(2)
           def "eel licence" ins 2010 SL No. 35 s 23(8)
           def "eel trap" ins 2010 SL No. 35 s 23(8)
           def "entitlement" sub 2010 SL No. 35 s 23(7)–(8)
           def "Fisher PIN" amd 2011 SL No. 106 s 20(3)
           def "fishing line" sub 2008 SL No. 156 s 18(2)–(3)
           def "fix" sub 2008 SL No. 448 s 103(4)–(5)
           def "free-floating line" ins 2008 SL No. 156 s 18(3)
           def "freshwater basins map" ins 2010 SL No. 35 s 23(8)
           def "Freshwater Plan" om 2010 SL No. 35 s 23(7)
           def "general purpose mesh net" ins 2008 SL No. 448 s 103(5)
           def "gill net" om 2008 SL No. 448 s 103(4)
           def "haul" ins 2008 SL No. 448 s 103(5)
           def "IDAS" amd 2009 SL No. 280 s 85(3)
           def "information notice" om 2009 Act No. 24 s 538
           def "inlet" ins 2008 SL No. 448 s 103(5)
           def "interdorsal length" ins 2008 SL No. 448 s 103(5)
           def "inverted dilly" om 2008 SL No. 431 s 23(1)
           def "ITQ" ins 2010 SL No. 35 s 23(8)
           def "ITQ unit" sub 2010 SL No. 35 s 23(7)–(8)
```

```
def "ITQ unit certificate" ins 2010 SL No. 35 s 23(8)
def "ITQ unit holder" ins 2010 SL No. 35 s 23(8)
def "ITQ year" ins 2010 SL No. 35 s 23(8)
def "mesh net" sub 2008 SL No. 156 s 18(2)–(3); 2008 SL No. 448 s
   103(4)-(5)
def "nearshore waters" ins 2008 SL No. 448 s 103(5)
def "net that is neither fixed nor hauled" ins 2008 SL No. 156 s 18(3)
  sub 2008 SL No. 448 s 103(4)–(5)
def "offshore provision" om 2008 SL No. 448 s 103(4)
def "offshore waters" sub 2008 SL No. 448 s 103(4)–(5)
def "original ocean beach fishery area" ins 2008 SL No. 448 s 103(5)
def "Planning Regulation" ins 2009 SL No. 280 s 85(2)
def "prescribed commercial catch" amd 2009 SL No. 114 s 27
def "prescribed jobfish" sub 2009 SL No. 61 s 43(1)–(2)
def "prescribed stocked impoundment" ins 2010 SL No. 35 s 23(8)
def "recreational fishing apparatus" amd 2008 SL No. 156 s 18(4); 2008 SL
  No. 431 s 23(2)
def "redclaw crayfish waters" om 2009 SL No. 61 s 43(1)
def "redclaw waters" ins 2009 SL No. 61 s 43(2)
  amd 2009 SL No. 176 s 29
def "referral agency" sub 2009 SL No. 280 s 85(1)–(2)
def "regulated by form" amd 2009 SL No. 176 s 29
def "regulated by gender" amd 2009 SL No. 176 s 29
def "regulated by number" amd 2009 SL No. 176 s 29
def "regulated by reproductive capacity" amd 2009 SL No. 176 s 29
def "regulated by size" amd 2009 SL No. 176 s 29
def "regulated by volume" amd 2009 SL No. 176 s 29
def "regulated by weight" amd 2009 SL No. 176 s 29
def "regulated period" sub 2008 SL No. 448 s 103(4)–(5)
def "regulated person" sub 2010 SL No. 35 s 23(7)–(8)
def "regulated waters" sub 2008 SL No. 448 s 103(4)–(5)
def "ring net" sub 2008 SL No. 448 s 103(4)–(5)
def "round eel trap" ins 2010 SL No. 35 s 23(8)
def "scoop net" ins 2010 SL No. 35 s 23(8)
def "seine net" sub 2008 SL No. 156 s 18(2)-(3); 2008 SL No. 448 s
  103(4)-(5)
def "set line" ins 2008 SL No. 156 s 18(3)
  sub 2010 SL No. 35 s 23(7)–(8)
def "set mesh net" sub 2008 SL No. 156 s 18(2)-(3); 2008 SL No. 448 s
  103(4)-(5)
def "set pocket net" ins 2008 SL No. 448 s 103(5)
def "Spanner Crab Plan" om 2010 SL No. 35 s 23(7)
def "species" sub 2008 SL No. 448 s 103(4)–(5)
def "stock" ins 2010 SL No. 35 s 23(8)
def "stocked impoundment permit" ins 2010 SL No. 35 s 23(8)
def "trap entrance" ins 2010 SL No. 35 s 23(8)
def "trap pocket entrance" ins 2010 SL No. 35 s 23(8)
```

def "unused entitlement" sub 2010 SL No. 35 s 23(7)–(8) def "used" sub 2010 SL No. 35 s 23(7)–(8)

© State of Queensland 2012